1 Chapter 22. Africa 2 3 **Coordinating Lead Authors** 4 Isabelle Niang (Senegal), Oliver C. Ruppel (Namibia) 5 6 Lead Authors 7 Mohamed Abdrabo (Egypt), Ama Essel (Ghana), Papa Demba Fall (Senegal), Jon Padgham (USA), Marie-Louise 8 Rakotondrafara (Madagascar), Penny Urquhart (South Africa) 9 10 **Contributing Authors** 11 Ibidun Adelekan (Nigeria), Jane Battersby (South Africa), Michael Balinga (Cameroon), Mohammed Chahed 12 (Tunisia), Monalisa Chatterjee (India), Chineke Theo Chidiezie (Nigeria), Houria Djoudi (Algeria), Kristie L. Ebi 13 (USA), Ricardo Fuentes (Mexico), Rebecca Garland (South Africa), Fatou Gaye (The Gambia), Patrick Gonzalez 14 (USA), Blane Harvey (UK), Andreas Hemp (Germany), David Lobell (USA), Bruno Locatelli (France), Eva Ludi 15 (UK), Lars Otto Naess (UK), Mzime R. Ndebele-Murisa (Zimbabwe), Aminata Ndiaye (Senegal), Andrew 16 Newsham (UK), Sirra Njai (The Gambia), Johnson Nkem (Cameroon), Jane Mukarugwiza Olwoch (South Africa), 17 Emilia Pramova (Bulgaria), Clionadh Raleigh (Ireland), Debra Roberts (South Africa), Carla Roncoli (USA), Aissa 18 Toure Sarr (Senegal), Michael Henry Schleye (South Africa), Lena Schulte-Uebbing (Germany), Roland Schulze 19 (South Africa), Sheona Shackleton (South Africa), Daithi Stone (Canada / South Africa), David Thomas (UK), 20 Okoro Ugochukwu (Nigeria), Dike Victor (Nigeria), Katherine Vincent (South Africa), Koko Warner (Germany), 21 Sidat Yaffa (The Gambia) 22 23 **Review Editors** 24 Pauline Dube (Botswana), Neil Leary (USA) 25 26 **Volunteer Chapter Scientist** 27 Lena Schulte-Uebbing (Germany) 28 29 30 Contents 31 32 **Executive Summary** 33 34 22.1. Introduction 22.1.1. Scope of the Chapter 35 22.1.2. Structure of the Regions 36 37 22.1.3. Major Conclusions from Previous Assessments 38 22.1.3.1. Regional Special Report and ARs 1 - 4 / Chapter 9 39 22.1.3.2. SREX 40 22.1.3.3. Renewable Energy 41 42 22.2. **Observed Climate Trends and Future Projections** 43 22.2.1. Temperature 44 22.2.1.1. Observed Trends 45 22.2.1.2. Projected Trends 22.2.2. Precipitation 46 47 22.2.2.1. Observed Changes 48 22.2.2. Projected Changes 49 22.2.3. Extreme Events: Regional Temperature and Precipitation Plots for Africa 50 51 22.3. Vulnerability and Impacts 52 22.3.1. Socio-Economic and Environmental Context 53 22.3.1.1. Multiple Interacting Stresses 54 22.3.1.2. Millennium Development Goals

1 2		22.3.2.	Ecosystems 22.3.2.1. Terrestrial
3			22.3.2.2. Freshwater
4		22.3.3.	Coastal and Ocean Systems
5			22.3.3.1. Impacts and Vulnerability
6			22.3.2.2. Adaptation
7			22.3.2.3. Marine Systems
8			22.3.2.4. Key Processes and Trends
9		22.3.3.	Key Sectors
10			22.3.3.1. Food Production Systems and Food Security
11			22.3.3.2. Health
12			22.3.3.3. Industry
13		22.3.4.	Key Processes
14			22.3.4.1. Human Security
15			22.3.4.2. Urbanization
16 17	22.4.	Adaptat	ion in Africa
17	22.4.	-	ion in Africa Adaptation Needs and Gaps
			Experiences in Building the Governance System for Adaptation
19 20		22.4.2.	22.4.2.1. Regional and National-Level Adaptation Policies, Strategies, and Planning
20 21			22.4.2.1. Regional and National-Level Adaptation Policies, Strategies, and Planning 22.4.2.2. Institutional Frameworks for Adaptation
21			22.4.2.3. Sub-National and Local-Level Governance Response
22			22.4.2.4. Community-Based Adaptation
23 24			22.4.2.5. Equity, Gender, Children, and Human Rights-Based Approaches in Adaptation
24			22.4.2.6. Interactions between Adaptation Governance Levels
26			22.4.2.7. Economics of Adaptation
20			22.4.2.8. Monitoring and Assessing Adaptation
28		22/1/3	Experiences with Adaptation Options
29		22.4.3.	22.4.3.1. Overview
30			22.4.3.2. DRR and Disaster Risk Management
31			22.4.3.3. Adaptation as a Participatory Learning Process
32			22.4.3.4. Knowledge Development and Sharing
33			22.4.3.5. Communication, Education, and Training
34			22.4.3.6. Ecosystem Services, Biodiversity, and Natural Resource Management
35			22.4.3.7. Technological and Infrastructural Adaptation Options
36			22.4.3.8. Social Protection and Other Socio-Economic Responses
37			22.4.3.9. Livelihood Diversification
38			22.4.3.10. Maladaptation Risks
39		22.4.4.	Constraints, Barriers, and Limits to Adaptation in Africa
40			22.4.4.1. Expected Barriers, Residual Damage, and Limits to Climate Change Adaptation in Africa
41			22.4.4.2. Overcoming Barriers and Limits
42		22.4.5.	Funding Constraints for Adaptation in Africa
43		22.4.6.	Adaptive Capacity in Africa
44			
45	22.5.	Case Str	udies
46		22.5.1.	Climate Change Impact on Kilimanjaro
47			Multi-Sector Synthesis Case Studies
48			Okavango Delta Case Study
49		22.5.4.	Coastal Zones and Urbanization
50			
51	22.6.		nerging Issues
52		22.6.1.	Climate as a Push Factor – Migration
53			22.6.1.1. Migration Drivers
54			22.6.1.2. Impacts

1		22.6.2. Futures with Alternative Pathways
2		22.6.3. REDD+ Experience in Africa
3		22.6.4. Biofuels and Land Use
4		22.6.5. Ecosystem-Based Adaptation
5		22.6.6. Integrated Adaptation / Mitigation Approaches
6 7		22.6.7. Climate Finance and Management
8	22.7.	Cross Cutting Themes: Livelihood and Poverty, Gender, Children
9		22.7.1. Human Rights in Africa and Climate Change
10		
11	22.8.	Research Gaps
12		
13	22.9	Conclusions
14		
15	Frequer	ntly Asked Questions
16		
17	Referen	nces
18		
19		
20	Execut	ive Summary
21		
22		red trends are consistent with the projections made in AR4. There is more information about extreme
23	-	ature events in Africa. For example, there is medium confidence that extreme cold days and nights
24		ecreased and hot days and nights have increased in number in parts of west, south and south east
25		These trends are expected to continue in the [YEAR RANGE to be added]. The observed and
26		ed trends in precipitation however show less consistency. Since AR4, climate science methodologies have
27		ed to discern nuances within annual distributions and shed light on changing seasonal trends in temperature
28		nfall. In AR4 there was limited knowledge about implications of climate change on extreme events, but now
29		strong evidence that both means and extremes in temperature and precipitation distributions are changing. In
30		text of Africa, there hasn't been much progress in the climate monitoring system since AR4 and there is still
31	a lack o	f recent regional data to analyze observed climate trends.
32		
33		es in climate can shift the location and extent of biomes in Africa (High agreement, medium evidence).
34	0	
35	nroiecti	ion models project biome changes in 5-50% of land by 2100 under different scenarios. This range of
20		ion models project biome changes in 5-50% of land by 2100 under different scenarios. This range of on will not apply consistently across Africa but will differ based on vulnerability of specific ecosystems,
36	sub-reg	ion models project biome changes in 5-50% of land by 2100 under different scenarios. This range of on will not apply consistently across Africa but will differ based on vulnerability of specific ecosystems, ional climate conditions and socio economic factors like ongoing land use change especially due to
37	sub-reg	ion models project biome changes in 5-50% of land by 2100 under different scenarios. This range of on will not apply consistently across Africa but will differ based on vulnerability of specific ecosystems,
37 38	sub-reg expansi	tion models project biome changes in 5-50% of land by 2100 under different scenarios. This range of on will not apply consistently across Africa but will differ based on vulnerability of specific ecosystems, ional climate conditions and socio economic factors like ongoing land use change especially due to on of cultivated and grazing areas.
37 38 39	sub-reg expansi The im	tion models project biome changes in 5-50% of land by 2100 under different scenarios. This range of on will not apply consistently across Africa but will differ based on vulnerability of specific ecosystems, ional climate conditions and socio economic factors like ongoing land use change especially due to on of cultivated and grazing areas. pacts of climate change, mainly through sea level rise, combined with other extreme events (like high
37 38 39 40	sub-reg expansi The im tide lev	tion models project biome changes in 5-50% of land by 2100 under different scenarios. This range of on will not apply consistently across Africa but will differ based on vulnerability of specific ecosystems, ional climate conditions and socio economic factors like ongoing land use change especially due to on of cultivated and grazing areas. pacts of climate change, mainly through sea level rise, combined with other extreme events (like high els and high storm swells) are considered as having the potential to threaten coastal zones, in
37 38 39 40 41	sub-reg expansi The im tide lev	tion models project biome changes in 5-50% of land by 2100 under different scenarios. This range of on will not apply consistently across Africa but will differ based on vulnerability of specific ecosystems, ional climate conditions and socio economic factors like ongoing land use change especially due to on of cultivated and grazing areas. pacts of climate change, mainly through sea level rise, combined with other extreme events (like high
 37 38 39 40 41 42 	sub-reg expansi The im tide lev particu	tion models project biome changes in 5-50% of land by 2100 under different scenarios. This range of on will not apply consistently across Africa but will differ based on vulnerability of specific ecosystems, ional climate conditions and socio economic factors like ongoing land use change especially due to on of cultivated and grazing areas. pacts of climate change, mainly through sea level rise, combined with other extreme events (like high els and high storm swells) are considered as having the potential to threaten coastal zones, in lar coastal towns (high confidence).
 37 38 39 40 41 42 43 	sub-reg expansi The im tide lev particu There i	tion models project biome changes in 5-50% of land by 2100 under different scenarios. This range of on will not apply consistently across Africa but will differ based on vulnerability of specific ecosystems, ional climate conditions and socio economic factors like ongoing land use change especially due to on of cultivated and grazing areas. pacts of climate change, mainly through sea level rise, combined with other extreme events (like high els and high storm swells) are considered as having the potential to threaten coastal zones, in lar coastal towns (high confidence). s more evidence that the costs of these impacts will have great consequences on economic activities but
 37 38 39 40 41 42 43 44 	sub-reg expansi The im tide lev particu There i also on	tion models project biome changes in 5-50% of land by 2100 under different scenarios. This range of on will not apply consistently across Africa but will differ based on vulnerability of specific ecosystems, ional climate conditions and socio economic factors like ongoing land use change especially due to on of cultivated and grazing areas. pacts of climate change, mainly through sea level rise, combined with other extreme events (like high els and high storm swells) are considered as having the potential to threaten coastal zones, in lar coastal towns (high confidence). s more evidence that the costs of these impacts will have great consequences on economic activities but the people living in these zones (medium confidence). It is obvious from different studies that coastal
 37 38 39 40 41 42 43 44 45 	sub-reg expansi The im tide lev particu There i also on adapta	tion models project biome changes in 5-50% of land by 2100 under different scenarios. This range of on will not apply consistently across Africa but will differ based on vulnerability of specific ecosystems, ional climate conditions and socio economic factors like ongoing land use change especially due to on of cultivated and grazing areas. pacts of climate change, mainly through sea level rise, combined with other extreme events (like high els and high storm swells) are considered as having the potential to threaten coastal zones, in lar coastal towns (high confidence). s more evidence that the costs of these impacts will have great consequences on economic activities but the people living in these zones (medium confidence). It is obvious from different studies that coastal tion will have the potential to considerably reduce these impacts (high confidence). Ocean ecosystems,
 37 38 39 40 41 42 43 44 45 46 	sub-reg expansi The im tide lev particu There i also on adapta in parti	 ion models project biome changes in 5-50% of land by 2100 under different scenarios. This range of on will not apply consistently across Africa but will differ based on vulnerability of specific ecosystems, ional climate conditions and socio economic factors like ongoing land use change especially due to on of cultivated and grazing areas. pacts of climate change, mainly through sea level rise, combined with other extreme events (like high els and high storm swells) are considered as having the potential to threaten coastal zones, in lar coastal towns (high confidence). is more evidence that the costs of these impacts will have great consequences on economic activities but the people living in these zones (medium confidence). It is obvious from different studies that coastal tion will have the potential to considerably reduce these impacts (high confidence). Ocean ecosystems, icular coral reefs, will be affected by climate change induced ocean acidification as well as changes in
 37 38 39 40 41 42 43 44 45 46 47 	sub-reg expansi The im tide lev particu There i also on adapta in parti	tion models project biome changes in 5-50% of land by 2100 under different scenarios. This range of on will not apply consistently across Africa but will differ based on vulnerability of specific ecosystems, ional climate conditions and socio economic factors like ongoing land use change especially due to on of cultivated and grazing areas. pacts of climate change, mainly through sea level rise, combined with other extreme events (like high els and high storm swells) are considered as having the potential to threaten coastal zones, in lar coastal towns (high confidence). s more evidence that the costs of these impacts will have great consequences on economic activities but the people living in these zones (medium confidence). It is obvious from different studies that coastal tion will have the potential to considerably reduce these impacts (high confidence). Ocean ecosystems,
 37 38 39 40 41 42 43 44 45 46 47 48 	sub-reg expansi The im tide lev particu There i also on adaptat in parti upwelli	 ion models project biome changes in 5-50% of land by 2100 under different scenarios. This range of on will not apply consistently across Africa but will differ based on vulnerability of specific ecosystems, ional climate conditions and socio economic factors like ongoing land use change especially due to on of cultivated and grazing areas. pacts of climate change, mainly through sea level rise, combined with other extreme events (like high els and high storm swells) are considered as having the potential to threaten coastal zones, in lar coastal towns (high confidence). s more evidence that the costs of these impacts will have great consequences on economic activities but the people living in these zones (medium confidence). It is obvious from different studies that coastal tion will have the potential to considerably reduce these impacts (high confidence). Ocean ecosystems, icular coral reefs, will be affected by climate change induced ocean acidification as well as changes in ang, thus affecting crucial economic activities mainly fisheries (medium confidence).
 37 38 39 40 41 42 43 44 45 46 47 48 49 	sub-reg expansi The im tide lev particu There i also on adaptat in parti upwelli Climate	 ion models project biome changes in 5-50% of land by 2100 under different scenarios. This range of on will not apply consistently across Africa but will differ based on vulnerability of specific ecosystems, ional climate conditions and socio economic factors like ongoing land use change especially due to on of cultivated and grazing areas. pacts of climate change, mainly through sea level rise, combined with other extreme events (like high els and high storm swells) are considered as having the potential to threaten coastal zones, in lar coastal towns (high confidence). is more evidence that the costs of these impacts will have great consequences on economic activities but the people living in these zones (medium confidence). It is obvious from different studies that coastal tion will have the potential to considerably reduce these impacts (high confidence). Ocean ecosystems, icular coral reefs, will be affected by climate change induced ocean acidification as well as changes in fing, thus affecting crucial economic activities mainly fisheries (medium confidence).
 37 38 39 40 41 42 43 44 45 46 47 48 49 50 	sub-reg expansi The im tide lev particu There i also on adapta in parti upwelli Climate subject	 ion models project biome changes in 5-50% of land by 2100 under different scenarios. This range of on will not apply consistently across Africa but will differ based on vulnerability of specific ecosystems, ional climate conditions and socio economic factors like ongoing land use change especially due to on of cultivated and grazing areas. pacts of climate change, mainly through sea level rise, combined with other extreme events (like high els and high storm swells) are considered as having the potential to threaten coastal zones, in lar coastal towns (high confidence). s more evidence that the costs of these impacts will have great consequences on economic activities but the people living in these zones (medium confidence). It is obvious from different studies that coastal tion will have the potential to considerably reduce these impacts (high confidence). Ocean ecosystems, icular coral reefs, will be affected by climate change induced ocean acidification as well as changes in ing, thus affecting crucial economic activities mainly fisheries (medium confidence). e change is very likely to exacerbate vulnerability of Africa's water resources, which are currently ed to high hydro-climatic variability over space and time, and are a key constraint to the continent's
 37 38 39 40 41 42 43 44 45 46 47 48 49 50 51 	sub-reg expansi The im tide lev particu There i also on adaptat in parti upwelli Climate subject continu	 ion models project biome changes in 5-50% of land by 2100 under different scenarios. This range of on will not apply consistently across Africa but will differ based on vulnerability of specific ecosystems, ional climate conditions and socio economic factors like ongoing land use change especially due to on of cultivated and grazing areas. pacts of climate change, mainly through sea level rise, combined with other extreme events (like high els and high storm swells) are considered as having the potential to threaten coastal zones, in lar coastal towns (high confidence). s more evidence that the costs of these impacts will have great consequences on economic activities but the people living in these zones (medium confidence). It is obvious from different studies that coastal tion will have the potential to considerably reduce these impacts (high confidence). Ocean ecosystems, icular coral reefs, will be affected by climate change induced ocean acidification as well as changes in fing, thus affecting crucial economic activities mainly fisheries (medium confidence). e change is very likely to exacerbate vulnerability of Africa's water resources, which are currently ed to high hydro-climatic variability over space and time, and are a key constraint to the continent's ted economic development (Very high confidence). Water is the primary medium through which early and
 37 38 39 40 41 42 43 44 45 46 47 48 49 50 51 52 	sub-reg expansi The im tide lev particu There i also on adaptar in parti upwelli Climate subject continu subsequ	 tion models project biome changes in 5-50% of land by 2100 under different scenarios. This range of on will not apply consistently across Africa but will differ based on vulnerability of specific ecosystems, ional climate conditions and socio economic factors like ongoing land use change especially due to on of cultivated and grazing areas. pacts of climate change, mainly through sea level rise, combined with other extreme events (like high els and high storm swells) are considered as having the potential to threaten coastal zones, in lar coastal towns (high confidence). s more evidence that the costs of these impacts will have great consequences on economic activities but the people living in these zones (medium confidence). It is obvious from different studies that coastal tion will have the potential to considerably reduce these impacts (high confidence). Ocean ecosystems, icular coral reefs, will be affected by climate change induced ocean acidification as well as changes in ing, thus affecting crucial economic activities mainly fisheries (medium confidence). e change is very likely to exacerbate vulnerability of Africa's water resources, which are currently ed to high hydro-climatic variability over space and time, and are a key constraint to the continent's ted economic development (Very high confidence). Water is the primary medium through which early and tent climate change impacts will be felt by people, ecosystems, and economies. A large proportion of
 37 38 39 40 41 42 43 44 45 46 47 48 49 50 51 	sub-reg expansi The im tide lev particu There i also on adaptati in parti upwelli Climate subject continu subsequ Africa's	 ion models project biome changes in 5-50% of land by 2100 under different scenarios. This range of on will not apply consistently across Africa but will differ based on vulnerability of specific ecosystems, ional climate conditions and socio economic factors like ongoing land use change especially due to on of cultivated and grazing areas. pacts of climate change, mainly through sea level rise, combined with other extreme events (like high els and high storm swells) are considered as having the potential to threaten coastal zones, in lar coastal towns (high confidence). s more evidence that the costs of these impacts will have great consequences on economic activities but the people living in these zones (medium confidence). It is obvious from different studies that coastal tion will have the potential to considerably reduce these impacts (high confidence). Ocean ecosystems, icular coral reefs, will be affected by climate change induced ocean acidification as well as changes in fing, thus affecting crucial economic activities mainly fisheries (medium confidence). e change is very likely to exacerbate vulnerability of Africa's water resources, which are currently ed to high hydro-climatic variability over space and time, and are a key constraint to the continent's ted economic development (Very high confidence). Water is the primary medium through which early and

1 climate change through an integrated approach to land and water management are urgently needed to establish

- effective resilience to the projected impacts of climate change, taking into account that climate change will be superimposed onto already water stressed catchments with complex land uses, water engineered systems, and a strong socio-political and economic historical footprint.
- Overall, the continent as a whole has made slow progress in attaining most MDGs, which may contribute to a
 reduced resilience and adaptive capabilities of Africans and consequently increase vulnerability to climate
 change.
- 9 10 Progress is being achieved on managing risks to food production from current climate variability but these 11 will likely not be sufficient to address long-term risks from climate change. (High confidence) Livelihoods-12 based approaches for managing risks to food production from multiple stressors, including rainfall variability, have 13 increased substantially in Africa since the AR4. While these efforts can improve the resiliency of agricultural 14 systems in Africa over the near-term, these adaptations are likely to be insufficient for coping with risks from long-15 term climate change, which will be variable across regions and farming system types. Nonetheless, processes such 16 as collaborative, participatory research between scientists and farmers, strengthening of communication systems for 17 anticipating and responding to climate risks, and increased flexibility in livelihood options, which serve to 18 strengthen coping strategies in agriculture for near-term risks from climate variability, provide potential pathways
- 19 for adaptation to climate change.
- 20

5

21 Recent evidence further strengthens a key finding from the AR4 that "agricultural production and food

security (including access to food) in many African countries and regions are likely to be severely comprised by climate change and climate variability" (Very high confidence). Temperature rise by mid-century is very

by climate change and climate variability" (Very high confidence). Temperature rise by mid-century is very likely to cause significant crop and livestock losses, and could result in a reduction of growing season length, with strongly adverse effects on food security. Moreover, new evidence is emerging that fisheries and high-value perennial crops may also be adversely affected by temperature rise, and that biotic stresses on crops and livestock, as a result of climate change and other factors, could be an important stressor. New challenges to food security are emerging as a result of strong urbanization trends on the continent and increasingly globalized food chains, which require better understanding of the multi-stressor context for food and livelihood security in Africa.

30

31 There is more evidence that climate change is likely to increase the burden of a wider range of health

32 **outcomes (high agreement, medium confidence).** Findings on malaria are similar to AR4, emphasizing the spatial

and temporal spread of malaria in the East Africa Highlands and increased transmission intensity in South Africa.

Leishmaniasis incidence in North Africa has been found to have a significant positive relation with rainfall pattern

and changes in frequency of epidemics and spatial spread to urban areas and to Sub-Saharan Africa. Indirectly,
 climate change could increase the burden of malnutrition, which will have the highest toll on children and women.

Climate change is a multiplier of existing vulnerability to health outcomes (high agreement, high confidence)

including inadequate water and sanitation coverage, food security, access to health care and education.

39 Improvement in these existing vulnerabilities will decrease the impacts of climate change on health.

40

41 Since AR4 Africa has seen more adaptation projects and studies in the health sector. Adaptation for climate

42 sensitive health outcomes will not employ solely new techniques. The health sector response to climate change

43 includes building on existing generic public health interventions as well as specific climate change related

44 adaptation measures like Early Warning Systems (EWS) and vulnerability mapping. Current experiences in

- 45 adaptation include but are not limited to Early Warning Systems for meningitis and Rift Valley Fever.
- 46

47 In all regions of the continent, the initial components of national governance systems for adaptation and

48 **responding to climate change are being developed (high confidence, medium agreement).** Some progress has

49 been made on national and sub-national adaptation policies and strategies to supplement preliminary plans such as

50 the NAPAs; on mainstreaming adaptation into sectoral planning; and on inter-governmental and multi-stakeholder

- 51 institutions for collaborative governance. There is a disconnect between institutional actors involved in policy
- 52 formulation and vulnerable stakeholders carrying out autonomous adaptation responses on the ground. Institutional
- frameworks cannot yet effectively coordinate the range of adaptation initiatives being implemented, resulting in a
- 54 largely ad-hoc and project-level approach, which is often donor-driven and may not result in local or national

ownership. Additional attention is needed on the kinds of adaptive, multi-level, integrated and responsive
 governance systems that can deal with complex socio-ecological conditions and change.

3

4 While a wide range of adaptation options, approaches and decision tools are being tested and implemented 5 across Africa, additional efforts at scale are needed to address the complex identified vulnerabilities and 6 needs (very high confidence, high agreement). Adaptation options and approaches used at different levels and 7 scales in Africa include disaster risk reduction, early warning systems and disaster preparedness; social protection 8 and index-based weather insurance; technological approaches and climate-resilient infrastructure; sustainable land 9 management and ecosystem restoration; and livelihood diversification. It is likely that these efforts are reducing 10 vulnerability and enhancing resilience, at a local scale and in isolated initiatives. Greater emphasis is needed on 11 highly vulnerable groups such as children; and an enhanced enabling environment for community-based and 12 autonomous adaptation. Ecosystem-based approaches and pro-poor integrated adaptation-mitigation initiatives hold 13 promise for a more coherent approach to adaptation. Key challenges for a stronger adaptation response are bridging 14 the gap between supply and demand of user-friendly climate information, and insecure land tenure and natural 15 resources access. 16

17 In addition to technological and infrastructural approaches, there is increased evidence of the importance of 18 'soft path' options and flexible learning approaches for effective adaptation (high confidence, medium 19 agreement). There is growing evidence of the effectiveness of 'soft' measures that harness ecosystem services for 20 climate-proofing, such as coastal afforestation and catchment restoration. In addition, an increasing number of 21 studies highlight the importance of viewing adaptation as an iterative learning process. Options being explored 22 include action research/learning, participatory adaptation planning, conflict resolution between different interest 23 groups, experiential learning and adaptive management, and co-production of knowledge between different groups. 24 Understanding has deepened of both the potentials and limits of local and traditional knowledge for informing 25 responses to climate change; while being cognisant of cultural, ethical and rights considerations. 26 27 Growing understanding of the multiple inter-linked constraints to increasing adaptive capacity is beginning 28 to indicate potential limits to adaptation in the African context (medium confidence, medium agreement). 29 While African societies have historically dealt with climate variability, seasonality and uncertainty, the cumulative

effect of current and future environmental, social, political, technological and institutional changes, combined with climate change, may overwhelm the ability of people to cope and adapt. Risks of maladaptation are inherent in research and development interventions that often fail to consider how different types of change interact and undermine the ability of people to cope with multiple stressors. Action is needed in general on addressing the root causes of poverty and vulnerability; and specifically on building the capacity of poorly resourced and capacitated local governments to support ongoing autonomous and community-based adaptation.

36

37 The low capacity of national governments and scientific institutions in Africa to absorb large amounts of 38 funds allocated for adaptation has led to mismanagement and misuse of funds, which threatens to reduce the 39 effectiveness of adaptation initiatives. Indigenous and rural poor communities in remote locations, the urban poor 40 living in precarious settlements, and displaced persons, especially women and children are those most adversely 41 affected by climate change and they are actually meant to be the main beneficiaries of adaptive action. However, 42 mismanagement and misuse of funds eventually puts at risk the rights of those most vulnerable to the negative 43 effects of climate change. The reasons for the high degree of fund mismanagement with regard to climate finance 44 are – among other reasons - rooted in the level of complexity, uncertainty and novelty that surrounds many climate 45 issues.

46 47

49 50

51

- 48 **22.1.** Introduction
 - 22.1.1. Scope of the Chapter
- 52 [forthcoming]
- 53 54

22.1.2. Structure of the Regions

3 The African continent (including Madagascar) is the world's second largest and most populous (1 billion in 2009 4 representing 14.7% of the world population) continent behind Asia. It is composed of 55 countries (of which 5 are 5 small island states) of which 33 are belonging to the Least Developed Countries (LDCs). The continent is organized at the regional level under the African Union (AU).¹ The AU's Assembly of Heads of State and Government has 6 7 officially recognised eight Regional Economic Communities (RECs) (Ruppel, 2009; Nwauche, 2009). Except for 8 the Sahrawi Arab Democratic Republic², all AU member states are affiliated to one or more of these RECs. 9 Alphabetically listed, these RECs are: The Arab Maghreb Union (AMU), with 5 countries of Northern Africa; the 10 Community of Sahel-Saharan States (CEN-SAD), grouping 25 countries; The Common Market for Eastern and 11 Southern Africa (COMESA), grouping 19 countries of Eastern and Southern Africa; The East African Community 12 (EAC), with 5 countries; the Economic Community of Central African States (ECCAS), with 10 countries; the 13 Economic Community of West African States (ECOWAS), with 15 countries; the Intergovernmental Authority on 14 Development (IGAD); and the Southern African Development Community (SADC), with 15 countries. This 15 economic structure is the one used by the African Union and the NEPAD (New Partnership for Africa). 16 17 [INSERT TABLE 22-1 HERE Table 22-1: State members of RECs officially recognized by the African Union. Source: Ruppel, 2009.] 18 19 20 [FOOTNOTE 1: Due to the controversies regarding the Sahrawi Arab Democratic Republic, Morocco withdrew 21 from the OAU in protest in 1984 and, since South Africa's admittance in 1994, remains the only African nation not 22 within what is now the African Union (AU).] 23 24 [FOOTNOTE 2: Although the Sahrawi Arab Democratic Republic was a full member of the OAU since 1984 and 25 remains a member of the AU, the republic is not generally recognised as a sovereign state. While most African states 26 have recognised the republic (e.g. Namibia and South Africa), several others have withdrawn their former 27 recognition (e.g. Cape Verde, the Seychelles), and some have temporarily frozen diplomatic relations (e.g. Costa

- recognition (e.g. Cape Verde, the Seychelles), and some have temporarily frozen diplomatic relations (e.g. Costa
 Rica, Ghana), pending the outcome of a respective UN referendum which would allow the people of Western Sahara
 to decide the territory's future status. The republic has no representation at the United Nations.]
- 30 31 32

33

1

2

22.1.3. Major Conclusions from Previous Assessments

34 22.1.3.1. Regional Special Report and ARs 1 - 4 / Chapter 9

35 36 The first evaluation of potential impacts of climate change in Africa was done for the IPCC special report on 37 Regional Climate Change (Zinyowera et al., 1998). Due to the few number of studies on the impacts of climate 38 change regarding the sectors considered (mainly water resources and coastal zones), this report presented mainly the 39 sensitivity of the different sectors to some climatic parameters. Since this report, climate change was considered as 40 an additional burden on a situation already alarming. The lack of data on energy sources, the uncertainties linked to 41 the climate change scenarios (mainly for precipitation), the need for a better integration of studies as well as the 42 necessary links between science and decision makers were underlined as major challenges for Africa. It is during the 43 3rd assessment report that specific chapters were dedicated to regions, Africa being one (Desanker et al., 2001). In 44 this report, the main concern is relative to potential impacts of climate change and vulnerability for 6 sectors 45 considered (water resources, food security, natural resources and biodiversity management, health, human 46 settlements and infrastructure, desertification), adaptation strategies being considered for each of these sectors. The 47 fact that desertification was considered as a sector expressed the threats of desertification and droughts on the 48 economy of the continent. Globally, most of the adaptation options suggested was linked with a better management 49 of the different resources. The main gaps and needs were identified like capacity building, data needs, and the 50 development of integrated analysis as well as the consideration of other languages. The 4th assessment report just confirmed the vulnerability of the continent to the impacts of climate change mainly due to its low adaptive capacity 51 (Boko et al., 2007). It first considered the different sources of the actual vulnerability of the continent, encompassing 52 socio economic causes (demographic growth, governance, conflicts, etc.). Then the report examined the impacts of 53 54 climate change on 8 sectors (energy, tourism and coastal zones are considered separately). The potential impacts of

1 extreme weather events (not only droughts but also floods) were also considered. The question of the costs of 2 adaptation was raised as well as the need for mainstreaming climate change into national development policies. Two 3 case studies were analyzed on food security and traditional knowledge, the first emphasizing the fact that climate 4 change could affect the three main components of food security while the second case study allowed to show that 5 African tried to face climate variability, although it is considered that this knowledge could be insufficient to face 6 climate change impacts. A list of needs was also identified regarding future studies: better knowledge of the climate 7 variability, more studies needed on the impacts of climate change on water resources, energy, biodiversity, tourism, 8 health, the links between different sectors (for example between agriculture, land availability and biofuels), the need 9 to develop links with the disaster reduction community, an increase in the interdisciplinarity for the analysis of 10 climate change, the strengthening of institutional capacities. 11

- 13 22.1.3.2. SREX
- 15 (being considered)

16 17 18

19

12

14

22.1.3.3. Renewable Energy

20 There has been a number of ongoing researches on identifying the most sustainable regional renewable options for 21 Africa owing to the rapid population growth and increase in industrial activities (Sambo, 2008; Chineke et al., 2010; 22 Chineke and Okoro, 2010; Dike et al., 2011). The optimal inclination angle for harnessing the solar energy for some 23 selected cities within the African region has been identified with the attendant opportunity of meeting the growing 24 energy needs of the region (Dike et al., 2012). Also, it is identified wind energy as a viable renewable energy option 25 (Dike et al., 2011b). Solar radiation conversion technologies in Africa includes solar thermal type (solar heating, 26 drying, pasteurization, distillation, cooking, etc) and can be supported by the technical expertise existing within the 27 continent. However, industrial infrastructure needs to be strengthened for effective utilization of the renewable 28 energy resources.

29

30 Given an average solar radiation level of about 5.5 kWhm–2day-1, and the prevailing efficiencies of commercial 31 solar-electric generators, if solar collectors or modules were used to cover 1% of Nigeria's land area of 923,773km2,

- 32 it is possible to generate 1850x103 GWh of solar electricity per year. This is over one hundred times the current grid 33 electricity consumption level in most parts of Africa. Solar thermal applications, for which technologies are already
- electricity consumption level in most parts of Africa. Solar thermal applications, for which technologies are already
 developed in Nigeria, include: solar cooking, solar water heating for industries, hospitals and households, solar
- 35 evaporative cooling, solar crop drying, solar incubators and solar chick brooding. An excellent example of
- integrating renewable energy generation into a national utility service is available from Mauritius (UNIDO, 2007).
- 37 Although reduction in carbon emissions has not been a primary reason for introducing renewables in Africa,
- however, such environmental reasons are seen as increasingly important (Foster-Pedley et al., 2006; Nwofor et al.,
- 39 2007), In Africa also, current pattern of energy use is environmentally damaging and unsustainable, and the existing
- 40 environmental problems are closely linked to energy systems. Africa has substantial renewable energy sources that
- 41 could be harnessed to meet energy needs of various sectors if there is political will (Chineke and Ezike, 2010).
- 42
- 43 Mostly solar, wind (Fadare, 2008; Chineke, 2009) and biomass technologies and applications have been tested and 44 demonstrated in Egypt that has excellent solar energy availability with the annual global solar radiation between 45 900-2600 kWh/m2. Over 65% of the total energy saving by renewable energies in the last decade was due to the 46 commercialization of solar thermal technologies, mainly domestic solar water heaters. Ghana is endowed with 47 several renewable energy resources like solar radiation, small hydro, biomass, and wind. Technologies to harness 48 most of these resources except small hydro and wind have been demonstrated. Biomass is the dominant source of 49 energy in Africa with about 69% of the total national energy consumption being accounted for by biomass in either 50 direct or processed form. The biomass technologies demonstrated in Ghana for example include pyrolysis, improved cook-stoves, biomass fired dryers, sawdust briquette, improved charcoal production, biogas and cogeneration 51
- 52 (Sambo, 2008).
- 53

1 Studies like Chineke (2011) and Nwofor et al., (2007) observed a high correlation between energy available to the 2 African populate and their standard of living in extension their life expectancy because it has a ripple effect on the 3 production of goods and services in the nation's industry, transport, agriculture, health and education sectors, as well 4 as an instrument for politics, security and diplomacy (UN, 2006; Chineke and Nwofor, 2007; Chineke and Igwiro, 5 2008; Kuku, 2009; Dike et al., 2012). This deduction is a product of a critical analysis of energy sources available 6 and their level of exploration. Africa, more especially West Africa has suffered rapid diffusion of disruptive 7 technologies in the exploration of renewable energy resources abundantly available to her. The inadequate 8 exploration of these resources has maintained a periodic swing between corruption in Africa and manufacturing of 9 substandard renewable energy conversion systems for the African market in the developed Nations although the 10 three major barriers to the adoption of renewable in Africa are policy and legal barriers, technical and financial 11 barriers. 12 13 Renewable energy technologies can play a major role in national development in terms of job creation and income 14 generation as well as providing an environmentally sound energy service. Aggressive lobbying for renewables at

15 national, regional and sub-regional levels is required (Legros et al., 2009). A major task in Africa is the provision of 16 electricity to rural communities distant from a utility network grid. With nearly 1 billion people, An example of

17 empowering the rural poor in Africa can be through the use of photovoltaic energy. These can include central station

18 village power-supply systems, battery charging stations, solar Home Systems. In any case a good energy strategy

19 must satisfy these objectives: Low cost, diverse supply, and drastically reduced carbon dioxide emissions.

20 21 22

23

22.2. Observed Climate Trends and Future Projections

Generally, it should be noted that shortage of quantitative data, in addition to uncertainty about changes in the
 magnitude and frequency of extreme climatic events, means high levels of uncertainty. This consequently
 necessitates careful handling of any data on implications of climate change in Africa (Seo and Mendelsohn, 2008).

It is widely accepted that Global Circulation Models (GCMs) are the best physically based means for devising climate scenarios. They reproduce the global and continental scale climate fairly well but often fail to simulate regional climate features required by hydrological (catchment scale) and national (country scale) impact studies. The main reason for this gap, between the spatial scale of GCM output and that needed for impact studies, is the coarse spatial resolution of GCMs which restricts their usefulness at the grid-size scale and smaller. Other reasons include inadequate parameterization of several processes regarding cloud formation and land surface interactions with the atmosphere (Elshamy et al., 2009).

35 36

38

37 **22.2.1.** *Temperature*

39 22.2.1.1. Observed Trends

40

The change in temperature over Africa during the last 100 years has mirrored what is shown by global datasets (IPCC, 2001; Ben Mohamed, 2011; Clark, 2006; Conway and Schipper, 2011; Grab and Craparo, 2011; Hoffman et al., 2011; Kniveton et al., 2009) with a warming of 0.5 °C century–1. As with the global record, warming occurred rapidly in the 1910s–1930s and post 1970s. Spatially, the warming trend has dominated most of the continent with some areas of cooling around Nigeria/Cameroon in West Africa and along the coastal areas of Senegal/Mauritania and South Africa.

48 Collins (2011) examined satellite retrieval measurements of near-surface air temperature and found noticeable

49 warming over all areas of the continent during the 1979-2010 period. Using a Bayesian framework, Min and Hense

50 (2007) found strong evidence for an anthropogenic signal in continent-wide temperatures over the full 20th century

and even for the last half of the century. Such a signal also appears in the frequency of unusually hot seasons over

52 most regions of Africa (Stott et al., 2011)

53

1 Over Southern Africa, although general trends suggest smallest long-term temperature increases along coastal 2 regions and greater temperature changes over interior regions, recent temperature changes (1961–2008) over the 3 Southwestern Cape and adjacent interior have been highly variable (Grab and Craparo, 2011). These changes are 4 generally higher than the increases reported for other parts of the world (IPCC, 2007; Wand et al., 2008). Increases 5 in maximum temperatures were greater and more common than increases in minimum temperatures (Hoffman et al., 6 2011). 7 8 The dryness of the Sahel since 1970 (Greene et al., 2009) has received particular attention. This drying appears to be 9 driven by warming of the global ocean, with both the ocean responses to increased greenhouse gases and aerosols 10 possibly important, partly amplified by local land-vegetation feedbacks (Giannini et al., 2008). 11 12 13 22.2.1.2. Projected Trends 14 15 The warming over Africa is very likely to be largerthan globally. As simulated with the AIB climate change 16 scenario, surface warming is largest in desert regions, and relatively more modest in equatorial regions, where the 17 increased radiative forcing is partly used to evaporate soil moisture (Giannini et al., 2008). 18 19 Recent temperature projections concluded that by 2020–2049, an increase in mean annual maximum temperature 20 would reach 2.3°C under scenario B2 and 2.6°C under A2 in Sahel (Republic of Niger, 2009). 21 22 Warming will be associated for the whole of Ethiopia with greater frequency of heat wave events and is likely to 23 lead to higher rates of evaporation (Conway and Schipper, 2011). 24 25 26

26 22.2.2. Precipitation27

22.2.2.1. Observed Changes

Trends in rainfall over Africa show a less coherent pattern of change than temperature. Previous assessment from Hulme et al. (2001) relates modest increases (up to 10% century–1) in rainfall over most of equatorial Africa and the Red Sea coast. Drying trends have been most pronounced (>25% century–1) over some eastern and western parts of Sahel, with more modest drying trends along the Mediterranean coast and over large parts of Botswana, Zimbabwe and Transvaal in South Africa (Hulme et al., 2001).

36 For Africa, the start of the wet season is getting progressively later each year (Kniveton et al., 2009).

37

35

28

29

For Eastern Africa, the most prominent trend has been a tendency towards lower rainfall during the main growing season (March–May) (Funk et al., 2008). This result is at odds with the most recent IPCC assessment (IPCC, 2007),

40 which anticipates precipitation increases.

4142 Some studies have also identified downward trends in many parts of Ethiopia and wider Horn, however, reviews of

recent literature show that the situation is non-uniform and is highly sensitive to which region/period of time is used
 for analysis. There is little evidence for consistent changes in the frequency or intensity of extreme events in
 Ethiopia (Conway and Schipper, 2011).

- 45 46
- 47 For southern Africa, number of studies has documented long-term changes in observed rainfall. However these
- 48 analyses return contradictory results. Some studies which state a decline of rainfall on both annual and monthly
- 49 bases agreed with previous IPCC analyses, which anticipate rainfall declines. (Funk, et al,2008; Batisani and Yarnal,
- 50 2010). In contrast, few studies noted no overall wetting or drying (Mazvimavi, 2010), but did report an increase in
- 51 inter-annual rainfall variability during the 20th century. Moreover, the number of rainy days has decreased across
- 52 the sub region, especially in the drier areas.
- 53

1 Recent updates of rainfall trends across the West African Sahel confirm a decrease in rainfall associated with a 2 decrease in number of rainy days (Ben Mohamed, 2011).

3

4 The observations made in West Africa reveal a clear depreciation or outright disappearance of the length of the 5 August break which defines the bimodal nature of the rainy season in the southern part of Nigeria. The 2 to 3 weeks 6 of traditional break (in rainfall) is gradually fading away and replaced by a 2 to 3 days break which is not significant 7 enough (Chineke et al., 2010).

8 9

11

10 22.2.2.2. Projected Changes

12 There is no consensus among the 17 GCMs used in AR4 on the direction of precipitation change. Changes in total 13 annual precipitation range between -15% to +14% but more models report reductions (10) than those reporting 14 increases (7). Several models (6) report small changes within 5%. The ensemble mean of all models shows almost 15 no change in the annual total rainfall (Elshamy et al., 2009).

16

17 The precipitation signal is less clear. Over Africa, in the A1B climate change scenario multi-model mean in 18 precipitation suggests more intense rainfall in equatorial regions and drier conditions elsewhere, but this prediction

19 is not unanimous across models: it is more robust in eastern equatorial Africa, where a majority of models agree on a

20 trend towards wetter conditions, but less certain in southern Africa, where there is much scatter in the model

21 solutions. A drying towards the west of southern Africa during summer is expected while eastern southern Africa

22 will experience an increase in rainfall during late summer. The projected rainfall decreases are associated with

23 decreases in the number of rainy days and in the average intensity of rainfall. These results broadly agree with the

24 scenario, displaying trends towards decreasing rainfall (including significant decreases during winter months of

- 25 southern Africa) and decreasing numbers of rainy days (Giannini et al., 2008; Hewitson, 2006; Batisani and Yarnal, 26 2010).
- 27

28 Climate change rainfall scenarios suggest the annual rainfall will decrease by up to 5% in southern Africa and this 29 will be experienced in Namibia, Mozambique, and parts of Zimbabwe and South Africa while parts of the region 30 lying towards the east may experience an increase in rainfall (Hewitson and Crane, 2006). Such changes have been

31 observed around the region with temperatures rises and decreased rainfall recorded in most parts of the region (Dube

32 and Chimbari, 2009; Matondo, 2010). It has also been predicted that the wet season in both EARV and southern 33

Africa will shorten and become less reliable; a prediction that has been noted in the past decade and mostly the past 34 5 years. The change in the climate has contributed to decreased water supply for different uses such as irrigation,

35 potable water for drinking, hydroelectricity, aquaculture, fishing, navigation and tourism in EARV and southern

36 Africa (Odada et al., 2006; Christensen et al., 2007). In most parts of EARV and southern African region, potential

37 evaporation is almost twice as high as rainfall totals, with the consequence that generally less than 15% of the

rainfall contributes to rivers and groundwater (Mwendera, 2010). 38

39

40 Empirically downscaled climate change SRES A2 scenarios for southeast Africa for the 2046–2065 period confirm a 41 reduction in rainfall during early summer and an increase in late summer. The increase in late summer rainfall which 42 is seen in total, number of rain days and median rainfall events, can be expected over widespread areas than decrease 43 in early summer (Tadross et al., 2009).

44

45 There is no agreement on whether the Sahel, Ethiopia and the wider Horn region will be drier or wetter in the future 46 (Giannini et al., 2008; Conway and Schipper, 2011).

It is argued that none of the models was able to simulate current climate variability over these regions. The current 47

48 challenge is to understand the complex interplay between oceanic and continental, local and remote influences of

49 variability and change over Africa (Giannini et al., 2008; Conway and Schipper, 2011).

50

51 It should be noted that these generalised projections are highly time- and space-dependent. Some of the projected

- 52 changes are also more clearly apparent in the statistics of daily rainfall as opposed to changes in total rainfall e.g.
- 53 changes in rainfall intensity and number of rain days may influence total rainfall in opposition to each other

54 (Hewitson, 2006).

1 2

3

4

22.2.3. Extreme Events: Regional Temperature and Precipitation Plots for Africa

5 Observed and simulated variations in past and projected future annual average precipitation and temperature are 6 shown in Figure 22-1 for five political/economic African regions (here the northern half of COMESA starts with 7 Rwanda, Uganda, and Kenya). Generally the observed regional temperature variations reflect global changes, which 8 warming from 1901 to 1940, followed by a relatively stable period until 1970, and then steady warming thereafter. 9 Consistent with simulations available for the AR4 (Christensen et al. 2007), simulations of global climate models 10 driven with observed changes in all known external drivers (pink band) envelope this warming in all five regions. 11 The 1901-1940 warming in these simulations is partly distinguishable from what would have been expected if 12 anthropogenic activities had not interfered with the climate, as estimated by simulations with observed changes in 13 natural external drivers only (blue band). In all five regions there is a distinct difference by the beginning of the 21st 14 century, which is projected to continue to widen if emissions broadly follow the SRES A1B and RCP4.5 emissions 15 pathways (green band). In contrast, precipitation has generally remained steady, relative to its year-to-year 16 variability, without major changes driven by anthropogenic emissions in either the past or future as estimated from 17 the climate model simulations. Slight exceptions are an observed dry period over ECOWAS during the 1970s and 18 80s (Greene et al. 2009, Hoerling et al. 2006) and a simulated drying of about 15% over the 150-year period over 19 UMA. 20

21 [INSERT FIGURE 22-1 HERE

Figure 22-1: Observed and simulated variations in past and projected future annual average precipitation and temperature.]

24 25

26

27

22.3. Vulnerability and Impacts

In this section we are trying to present how Africa is vulnerable (given the fact that the main drivers of this vulnerability didn't change from what is described in chapter 9, AR4) and what could be the main impacts of climate change on natural resources and ecosystems (on which the continent is dependent), as well as on different economic sectors. Figure 22-2 summarizes the main findings regarding how changes in ecosystems, sectors as well as climate parameters (mainly temperatures) are observed and how much of this can be attributed to climate change.

34 [INSERT FIGURE 22-2 HERE

35 Figure 22-2: Detection and attribution of changes in different regions of Africa (from Chapter 18).]

36 37

38 22.3.1. Socio-Economic and Environmental Context 39

40 Africa is the poorest continent in the World. Available data indicate that rural areas are facing endemic poverty that 41 can jeopardize the development process. Sustainable development and its implications constitute a key issue in 42 Africa. A major topic is population growth which is an obstacle to the achievement of Millennium Development 43 Goals (Ferry, 2007; Andrews, 2008; Mwabu and Fosu, 2010; UNFPA, 2009). Actually African population doubled 44 since 1980 and now exceeds one billion people. By the year 2040, it is expected to reach 1.4 billion. Two times 45 faster than the population increase in America and Asia, this growth is a social and economic challenge. With a 46 growth rate estimated at 4.9% the African Economic Outlook finds that the continent is on the rebound and expects 47 its growth performance in the next years to resume at pre-crisis levels (OECD, 2011). In the recent years, African 48 countries have faced enormous difficulties that have led, in particular because of youth unemployment, to political 49 unrest especially in North Africa. 50

51 Aggravated by the global crisis, the continuing decline in livelihoods is accompanied by widespread poverty

52 (Adesina, 2010; Moyo, 2009, Easterly, 2009). To the needs of economic growth necessary to maintain a good living

53 standard, rapid population growth is causing a lot of pressure on resources and, consequently, on the environment

54 (ECA and AU, 2009).

1

2 In rural areas as well as in urban zones, the observed changes in the demographic composition and / or spatial 3 distribution of the population affect the environment and development. African agriculture which is the main sector 4 of activity depends on rain at 95% and only meets 70% population's needs (PNUE, 2008). Yet, even if climate 5 change impacts the other climatic parameters such as temperature rise, wind speed, its most visible sign is seen in 6 the pluvial variability. Repercussions are high on the cultivated plants growth's process. Thus agricultural 7 production is influenced by factors such as rainfall variations (Yabi and Afouda, 2010) or the reduction of arable 8 land. It should also be noted that competition in access to land has become an important issue of food security 9 particularly since the emergence of foreign investors (Zorgho, 2011). Another concern is the urban growth that will 10 result in a tripling of the number of urban dwellers in the next 40 years (UN Habitat, 2010). Lagos, Cairo and 11 Kinshasa still form the vanguard of African mega-cities but cities like Dar es Salaam, Nairobi, Ouagadougou, 12 Abidjan, Kano and Addis Ababa will experience growth rates of up to 50% in a decade. The urban explosion which 13 is partly due to rural-urban migration poses already, in addition to old problems such as transportation or insecurity, formidable environmental challenges such as waste management (Oteng-Ababio, 2011), natural disasters (Dossou 14 15 and Glehouenou-Dossou, 2007), etc. It is now widely established that the main challenge in the context of a 16 controlled development is to combine a judicious use of resources that are dwindling every day in order to preserve 17 the environment (UNEP, 2006). Although such topics as the fight against poverty, good governance and popular participation are now taken into account, it is disappointing that issues such as vulnerability to climate change do not 18 19 occupy the place they deserve in projects and policies of States.

Despite significant efforts, made in particular to achieve universal education (goal 4), these will not be sufficient to
allow African countries, especially those in Sub Saharan Africa, to meet the millennium development goals by 2015.
Progress varied greatly at sub regional and national levels (UN et al., 2008; AfDB et al., 2010; WB, 2010). This
illustrates how the Africa continent is vulnerable to climate change, being not able to reach development goals.

22.3.1.1. Multiple Interacting Stresses

[forthcoming]

29 30 31

33

26 27

28

20

32 23.3.1.2. Millennium Development Goals

Overall, the continent as a whole has managed to make significant progress in some MDGs, but progress made towards the attainment of other goals raises causes for concern. Furthermore, progress made so far towards the attainment of the MDGs varied greatly also at sub-regional and national levels in Africa (UN et al, 2008; ADB et al, 2010; WB, 2010).

38

Eradicate extreme poverty and hunger: About half of population of Africa, excluding North Africa, in 2008, would be living below the poverty line. Furthermore, poverty in rural areas, though marginally declining from 64.9% in 1998 to 61.6% in 2008, is about double the prevailing average in developing countries (ADB et al, 2010). This is compounded by the type of poverty prevailing in Africa, with a significant proportion of the poor in Africa is chronically poor and thus would require considerable efforts to pull them out of poverty and keep them out of it (ADB et al, 2010).

46 [INSERT FIGURE 22-3 HERE

- 47 Figure 22-3: Proportion of undernourished population, 2005-2007 (%). Source: UN, 2011.]
- 48
- 49 Furthermore, stagnant agricultural yields, relative to population growth, have led to a fall in per capita food
- availability since the 1970s (UN et al, 2008). This, in addition to, recent rise in food prices may not only aggravate
- food insecurity among the poor but also undermine recent development gains (UN et al, 2008). This may have
- 52 meant that some 30,000–50,000 additional children may have died of malnutrition in 2009 in Sub-Saharan Africa
- because of the crisis (UNSCN 2009; WB, 2010; Friedman and Schady 2009). Nevertheless, projections for sub-

Saharan Africa are slightly better than previously expected, with the extreme poverty rate in the region is expected
 to fall below 36% (UN, 2011).

3

Unemployment rates in Africa, except for North Africa, has marginally declined from about 9.0% in 1990 to 8.0%
in 2007, before going up gain to 8.2% in 2009. North Africa, although achieving higher rate of progress, its
unemployment rates was 9.8% percent in 2009 (ILO, 2011).

7

8 Achieve universal education: This is the MDGs where Africa made most progress, but this experience has been

9 mixed. Net enrollment rate has increased from 65% in 1999 to 83% in 2008, with Sub-Saharan Africa having the

best record for improvement in primary school enrolment, achieving 18% improvements over the period 1999-2009,

(UN, 2011). Nevertheless, considerable number of children, especially girls from poor backgrounds and rural
 communities do not have access to primary education (UN et al 2008).

13

However, there is considerable doubt that African countries, except for a few ones, are expected to meet primary completion rates and young adult literacy rates goals. The proportion of children out of school in African sub-

regions, except for North Africa, grew marginally from 43% in 1999 to 46% in 2008. This means that as much as 31

17 million children who were school-aged were not enrolled in school in these African sub-regions (ADB et al, 2010).

However, the number of children out of school fell from 106 million to 67 million between 1999 and 2009, about

19 half of which live in sub-Saharan Africa (UN, 2011).

20

It was found that Northern Africa achieved the most progress, with an increase of 19%, while Sub-Saharan Africa showing significant improvements with an increase of 7%. However, this region remains the one with the lowest

youth literacy rate at 72 % in 2009 (UN, 2011). This despite the fact that education beyond primary school is also

- critical to ensure sustained progress toward other goals such as full employment, poverty reduction, and healthrelated MDGs (ADB et al, 2010). It is argued that challenges remain in increasing access beyond primary education, improving the quality of education and addressing threats to education from natural disasters and civil conflict (UN et al 2008).
- 28

Promote gender equality and empower women: Africa has shown recently good progress concerning gender equality and empowerment of women. African sub-regions have been showing positive growth in Gender Parity Index in primary education, with West Africa attaining most progress, followed by North Africa and East Africa during the period 1991–2008. However, progress was slower in Central and Southern Africa (ADB et al, 2010). However, progress at secondary level and tertiary education is slow, which suggests that African countries, if present trends

persist, are unlikely to reach the target of gender parity in secondary and tertiary education levels by 2015 (ADB et

35

al, 2010).

In terms of equality in employment, African countries still have a lot to do to attain such equality. Sub-Saharan
 Africa is partially undermined by the fact that non-agricultural wage employment represents only a minor share of

39 employment for both men and women. The situation in Northern Africa has remained practically unchanged since

- 40 1990, with less than one in five paid jobs outside the agricultural sector are held by women (UN, 2011). Global
- 41 crises, including the financial crisis of 2007/08, may contribute to a surge in informal employment, due to job losses

in the formal sector. In some developing countries, including African ones, large proportion of workers with the

informal jobs are women, which mean that women could be adversely affected by such crises (ADB et al, 2010).

44

Health: Overall, child mortality in Africa has experienced downturn decline but not to the extent of attaining the
goal for child mortality. However, experiences from other regions and even among countries in Africa may suggest
that this goal is still achievable. Mortality of infants under one-year-old per 1,000 live births in the same year has,

for instance, shown a decline from 102 to 75 deaths per 1,000 live births between 1990 and 2009 (ADB et al, 2010).

- 49 Furthermore, the number of countries with an under 5 mortality rate (U5MR) below 100 deaths per 1,000 live births
- 50 increased from 17 countries in 1990 to 23 countries in 2009 (ADB et al, 2010). Some of the poorest African
- 51 countries, including Ethiopia, Liberia, Madagascar, Malawi and Niger, have made significant progress experiencing
- 52 absolute decline of more than 100 per 1,000 live births since 1990 (UN, 2010). This meant that in terms of the actual
- 53 number of infant mortality a decline from 2.64 million in 1990 to 2.59 million in 2009 for the continent as a whole

developing regions and around 18 times the average in developed regions (UN, 2011). Moreover, it was suggested
 according to the United Nations Inter-agency Group for Child Mortality Estimation (IGME), that out of the 31

- countries recording U5MR of at least 100 deaths per 1,000 live births in 2009, 30 were in Africa (UNICEF, 2010).
- 4

5 In terms of maternal health, most maternal deaths in the world are concentrated in sub-Saharan Africa, as well as

- 6 Southern Asia, together accounting for 87 per cent of such deaths globally in 2008. Sub-Saharan Africa has
- 7 experienced a slow progress, with only a decline of only 26% in maternal mortality between 1990 and 2008, though
- 8 evidence suggests that progress has picked up speed since 2000 (UN, 2011). Women in sub-Saharan Africa, where 9 maternal mortality is high and access to skilled care during pregnancy and at childbirth is limited, continue to have
- the lowest level of contraceptive prevalence (22%), with little progress reported since 2000 (UN, 2011).
- 11

12 Efforts to combat HIV and AIDS, tuberculosis, and malaria under MDG 6 have, meanwhile, led to significant 13 advances in preventing and treating these diseases (ADB et al, 2010). However, experiences have been mixed with

- 14 progress recorded concerning reduction in the tuberculosis (TB) death rate in Southern Africa and improved access
- to insecticide-treated bed-nets (ITNs) to prevent malaria. TB prevalence in West Africa is, meanwhile, has been
- 16 increasing. Furthermore, malaria is still endemic in most African countries and represents a major cause of
- 17 morbidity and mortality.
- 18

19 In terms of HIV and AIDS prevalence rate in Africa (excluding North Africa), it was estimated that it has decreased

- from 5.9% in 2001 to 5.0% in 2009. Such a decline, nevertheless, has not, due to population growth, led to a
- 21 decrease in the actual number of people living with HIV and AIDS, with the number of those living with HIV and
- AIDS increasing from 20.3 in 2001 to about 22.5 million in 2009. This mean that despite that the annual number of
- new HIV infections has been steadily declining since the late 1990s, this decrease is offset by the reduction in
- AIDS-related deaths (1.3 million in 2009 compared to 1.4 million in 2001). It was suggested that despite the overall
- positive trend in this respect, progress is mixed among countries and some of them have recorded setbacks, both in terms of prevention and treatment. This suggests that the continent is largely falling short of this target (ADB et al,
- 26 terms o 27 2010).
- 28

Ensure environmental sustainability: Africa's performance on environment indicators has been mixed. For instance,
 Africa has, along with South America, experienced the largest net losses of forest areas between 2000 and 2010

- 31 (UN, 2011). The rich biodiversity of the forests remains endangered by the high rate of deforestation and forest
- degradation as well as a decline in primary forests. Deforestation in Africa over the periods, 1990 2000 and 2000 –
- 33 2010, has accounted for 4.1% and 3.7% of total forest area, respectively (UN, 2011). However, 34 countries have

34 over the period 1990 – 2009 had registered improvements in the proportion of protected terrestrial and marine areas.

35 By 2009, a total of 23 countries had reached the target of having at least 10 percent of their territorial and marine

- areas protected, compared to 19 countries in 1990 (ADB et al, 2010).
- 37
- 38 [INSERT FIGURE 22-4 HERE

Figure 22-4: Net change in forested area between 1990 and 2000 and between 2000 and 2010 (Mha yr⁻¹). Source:
 UN, 2011.]

41

42 Population with access to safe drinking water increased from 56% to 65% between 1990 and 2008, with Sub-

43 Saharan Africa nearly doubled the number of people using an improved drinking water source—from 252 to 492

44 million over the same period. Northern Africa is, meanwhile, the only region that has already exceeded the MDG

45 sanitation target, increasing coverage from 72% to as much as 89% between 1990 and 2008 (UN, 2011). However,

- there exist significant disparities in access between urban and rural with rural residents experiencing relatively less
- 47 access to improved water facilities, with coverage rates of less than 50% in rural areas decreased from 26 to 17
- 48 countries between 1990 and 2008. This means that the progress in access to safe drinking water has largely been49 driven by the urban sector.
- 50
- 51 Use of improved sanitation facilities is generally low in Africa, at just 41 percent in 2008, reaching 41% in 2010
- 52 compared to 36% in 1990. This means that for African countries to reach such an MDG need to extend the coverage
- of the provision of improved sanitation facilities from an estimated 242 million people in 2006 to an additional 370
- 54 million people.

- 1 Concerning the proportion of urban population living in slums, Africa has the largest slum population worldwide,
- 2 with 211.3 million persons, representing as much as 75% of its urban population living in slum areas. In North
- 3 Africa, 13.3% of its population lives in slums, but in the rest of the continent the proportion is much higher, at
- 4 61.7% (UN-Habitat, 2010). In terms of progress, the lives of 24 million slum dwellers have improved during the last
- 5 decade through improvements in housing conditions and better access to amenities such as water supply and
- sanitation. However, there has been a reduction of only 5 percent in the number of slum residents in Africa
 (excluding North Africa). North Africa, on the other hand, has made the greatest progress by improving the
- 7 (excluding North Africa). North Africa, on the other hand, has made the greatest progress by improving the lives of
- 8 8.7 million, or 34.9%, slum dwellers (UN-Habitat, 2010).
- 9 10

Develop a global partnership for development: Progress in implementing the aid effectiveness agenda outlined in the

- 11 Paris Declaration remains too slow. In particular, development partners need to overcome donor fragmentation;
- 12 promote collaboration and complementarity, including a clearer division of labor; align their financing more clearly
- 13 with country systems, strategies and policies; and increase budget support where possible (UN et al, 2008).
- 14 In conclusion, the continent has the modest progress in terms of the attainment of MDGs. This is can be attributed to 15 a number of factors including;
 - The adverse effects of the global financial, food and fuel crises
 - Conflicts in the continent have inhibited the capabilities of nations experiencing conflicts or in postconflict phase in attaining MDGs.
- 18 19 20

21

22

16

17

- Favorable trends in poverty reduction were reversed by global shocks and the absolute number of the working poor is on the rise. Indeed.
 - Limited financial resources, for example, rising primary enrollment rates have not been matched by a proportionate increase in primary school completion rates, which also impacts the literacy
- Furthermore, aggregate trends in Africa's progress toward the MDGs conceal high levels of spatial and group
 disparities, with progress on all indicators is skewed in favor of higher-income groups and urban populations, which
 means further marginalization of already excluded groups.
- 27 It is worth mentioning that such slow progress in attaining most MDGs may contribute to a reduced resilience and 28 adaptive capabilities of Africans and consequently increase vulnerability to climate change. Climate change may 29 meanwhile impact already slow progress being made to attain the MDGs in Africa. Climate Change may for 30 instance affect economic performance in general and reduce further livelihood assets of the poor including increased 31 food insecurity. Climate change may adversely affect health conditions in Africa through the spread of vector-borne 32 diseases and lack of water resources. All such impacts may in turn reduce education enrollment and completion 33 rates. Such conditions would require enhanced global partnership in order to enable African countries to make rapid 34 progress in attaining MDGs and increase their resilience to the impacts of climate change. 35
- ээ 36

37 22.3.2. Ecosystems38

- 39 22.3.2.1. Terrestrial
- 40

41 A shift in the geographic location or extent of a biome (major vegetation formation; Woodward et al., 2004) can 42 signal a substantial change in climate and fundamentally alter habitats and the provision ecosystem services to people. While field research has detected elevational and latitudinal shifts of biomes around the world (Gonzalez et 43 al., 2010), only a few research studies have examined biome shifts in Africa. At sites across West and Central 44 45 Africa, field research on tree species distributions from 1960 to 2000 detected a southward shift of three biomes -46 tropical savanna (Sahel), tropical woodland (Sudan), and tropical deciduous forest (Guinea) - and attributed the shift to anthropogenic climate change (Gonzalez et al., 2012). Field data from Burkina Faso also suggest possible 47 48 southward biome shifts of the Sahel and Sudan consistent with, but not formally attributed to, climate change 49 (Wezel and Lykke, 2006; Maranz, 2009).

50

51 A number of studies indicate that precipitation is the primary factor determining tree cover in African savannas,

- 52 woodlands, and forests (Bucini and Hanan, 2007; Sankaran et al., 2008; Good and Caylor, 2011; Greve et al., 2011).
- 53 Disturbances that substantially modify the climatic limits of biomes include fire (Bucini and Hanan, 2007; Sankaran
- et al., 2008; Staver et al., 2011; Favier et al., in press), grazing (Bucini and Hanan, 2007; Sankaran et al., 2008;

1 Groen et al. 2011), agricultural cultivation (Bucini and Hanan, 2007; Ellis et al., 2010), and timber harvesting

2 (Ahrends et al., 2010).

Projected changes in precipitation and disturbance under climate change may substantially alter the extent and

- 5 locations of biomes. Projections of potential future vegetation indicate wide vulnerability of ecosystems in Africa to 6 future biome shifts. A set of dynamic global vegetation models (DGVMs) and one equilibrium model project biome
- ruture orone sints. A set of dynamic global vegetation models (DOVINS) and one equilibrium model project bio
 changes on 5-10% of land in Africa from ~1990 to 2100 for a range of the CMIP3 GCM runs of the IPCC SRES
- 8 emissions scenarios (Hely et al., 2006; Scholze et al., 2006; Alo and Wang, 2008; Delire et al.; 2008; Sitch et al.
- 9 2008; Scheiter and Higgins, 2009; Gonzalez et al., 2010; Bergengren et al., 2011). An analysis of the vulnerability
- of ecosystems to biome shifts that combined 1901-2002 historical climate changes and 1990-2100 DGVM
- projections estimated that 12% of African land area is highly to very highly vulnerable to biome shifts and that over 12 100 - 10% 100 - 10% 100 - 10% 100 - 10% 100 - 10% 100 - 10% 100 - 10%
- 100 million people live in those areas (Gonzalez et al., 2010) (Figure 22-5). An equilibrium vegetation model
 analysis for West Africa estimated that, under the A2 emissions scenario, ~10-50% of land in Africa is vulnerable to
- biome shifts (Heubes et al., 2011). Projections generally agree on latitudinal shifts of vegetation, degradation of
- tropical biomes, and vulnerability of the unique biomes of South Africa. An earth system model forced by 15
- 16 CMIP4 GCM runs projects an expansion of warm deserts globally of 10-34% by 2100, with much of this occurring
- as a southward expansion of the Sahara (Zeng and Yoon, 2009). Niche modeling of tropical rainforests under 4°C of
- 18 warming projects expansion in Africa up to 50% of rainforest area for 14 CMIP3 GCM runs and contraction up to
- 19 15% of rainforest area for 3 CMIP3 GCM runs (Zelazowski et al., 2011). The Congo rainforest generally shows
- 20 resilience, due to high temperature tolerances and mitigation of water stress by increases in equatorial precipitation
- 21 (Zelazowski et al., 2011).22

23 [INSERT FIGURE 22-5 HERE

Figure 22-5: (a) Potential changes in vegetation under projected 2071–2100 climates where any of nine GCM– emissions scenario combinations project change. (b)Vulnerability of ecosystems to biome shifts based on historical climate and projected vegetation. Source: Gonzalez et al., 2010.]

27

28 As a first order response to continental warming, species may be expected to shift their ranges poleward and up mountain slopes however it has been difficult to directly attribute this shift to climate change. Hockey and Midgley 29 30 (2009) and Hockey et al. (2011) do find some South African bird species have moved farther south over recent 31 decades, but that many of these shifts can be explained by other factors; in particular, there is evidence of a very 32 strong response to recent and ongoing land-use change. Foden et al. (2007) find that an aloe of the Namib is 33 experiencing a range contraction which is consistent with increased heat-related mortality at its warming tropical 34 extreme coupled with an inability to expand poleward quickly enough to compensate. Meanwhile, Raxworthy et al. 35 (2008) note a general upslope movement of amphibian species on a Madagascan massif for which local warming 36 appears to be the most parsimonious explanation.

37

3839 22.3.2.2. Freshwater

40

41 Africa can be divided into 12 river basins and several hydro-ecological zones and all these regions are very sensitive 42 to changes in climate. Higher temperatures and increased rainfall variability will have different types of impact 43 across Africa. In terms of direct impact on society, some areas are likely to become winners for certain projected 44 changes and new water related opportunities will arise, while other areas are likely to become losers and face more 45 water related stresses (see Box 22-1). Scientific research on freshwater ecosystems however is limited to few regions 46 within Africa. For example, since AR4 scientific studies have focused on implications of climate change on 47 projected impacts on specific river systems in North Africa, freshwater ecosystems in East African Rift Valley 48 (EARV) region, groundwater resources, and desertification in Sahel area.

49 50

52

51 22.3.2.2.1. Projected impacts on river systems in North Africa

Considerable uncertainty remains over the consequences of climate change on river flows in North Africa. For
 example, studies have found no consensus in direction of change in stream flow between 7 GCMs at a catchment of

the White Nile (Kingston, & Taylor 2010), for 17 GCMs on the direction of change in precipitation around the upper Blue Nile (Elshamy et al 2009). A mild average increase (+4%) in the upper Blue Nile flows by 2050 for an ensemble of 6 GCMs was found (Kim and Kaluarachchi 2009) while no consensus in 17 GCMs under the A1B and B1 scenarios for outflows in the Lake Tana (Blue Nile) catchment by 2050 was found, although outflows at Lake Nyando (White Nile) were expected to increase by 2050 (Taye et al 2011). An ensemble of 11 GCMs was used to simulate flows reaching the Aswan High Dam Lake and it reported mean flows between 2010-2039 would increase by +11% for the A2 scenario and by +14% for the B1 scenario, but would decline by the period 2079-2090 by -16% for A2 and -13% for B1 (Beyene et al 2010). However, although the general trend of decline over time was consistent, there was considerable variation in the magnitude of change between models. Aerts et al (2006) found a small reduction in Nile flows of -2% over the course of the 21st century. In aggregate, these studies suggest that flows may remain stable or slightly increase initially, but may decline slightly by the end of the century.

Some studies, although limited by the number of scenarios and models included, have predicted an increase in seasonality of Blue Nile flows, with increasing flows in summer months and declining dry season flows (Soliman et

al 2009; Beyene et al 2010). There are also indications (p=0.9) that annual variability is linked to ENSO indices,

16 with El Nino leading to dry years and high rainfall and runoff during La Nina years (Abtew et al 2009).

17 Much of this uncertainty is due to challenges in integrating climatological and hydrological models, the coarse

resolution and crude description of land-surface climate feedbacks in current models, and complex and sensitive relationships between rainfall, runoff, potential evapotranspiration (PET), seasonality, land-use and river flow.

relationships between rainfall, runoff, potential evapotranspiration (PET), seasonality, land-use and river flow,
which vary across the Nile basin (Conway et al 2009; Elshamy et al 2009; Beyene et al 2010; Kingston, & Taylor

- 20 which vary across the type 2 21 2010; Taye et al 2011).
- 22 23

24

25

1

2

3

4

5

6

7

8

9

10

11

12

22.3.2.2.2. Impact on freshwater ecosystems in East African Rift Valley (EARV)

26 The EARV and most parts of southern Africa are already experiencing high variability in rainfall and river flows 27 and changes to the geographical distribution of water resources, with the arid to semi-arid areas becoming drier, 28 while other areas are becoming wetter (Kundzewicz et al., 2007). Saline lake Beseka in the arid Ethiopian rift valley 29 for instance has quadrupled from 11.1 km2 in 1973 to 39.5 km2 in 2002 due to increased discharge of hot springs 30 (Goerner et al., 2009). The southern African sub-region on the other hand is experiencing flooding in the northern 31 and southern parts and episodes of severe and prolonged droughts at greater frequencies (also associated with El 32 Nino/Southern Oscillation (ENSO) phenomenon, and this bears impacts on the surface water resources (Beekman 33 and Pietersen, 2007).

34

Much of what is happening to freshwater resources across this region is attributable to increased years of drought particularly in the past two decades (Hewitson and Crane, 2006; Alley, et al., 2007; Boko et al., 2007) which in turn are reducing river inflows (from reduced run-off), and rising temperatures that are causing increased evaporative water loss. However, other factors such as deforestation, soil erosion and domestic and industrial pollution among others are also observed as important drivers in the reductions in water quality and quantity around the regions (Hecky et al., 2010; Ndebele-Murisa et al., 2010; Beck and Bernauer, 2011; Haande et al., 2011). Nevertheless, the amount of water inflow for rivers like the Congo, Nile, Zambezi and Orange and Vaal Rivers are determined mainly

42 by the amount of rainfall within their catchments, a process that is influenced by temperature.

43

44 In addition to changes in river inflows, declining levels of water have been observed in the freshwaters of this

45 region. Water levels are influenced by evaporation rates with low troughs corresponding to drought periods

46 (Ndebele-Murisa et al., 2011a and b). Reductions in water levels have also reduced habitats of aquatic organisms
 47 particularly of shoaling fish and adversely affects hydroelectricity production for such reservoirs as Kafue (Zambia),

Kariba (Zambia/Zimbabwe), Caborra Bassa (Mozambique), and for stations along the Nile and Shire Rivers in

49 Uganda and Malawi respectively the latter depending on the flow from lake Malawi (Mukheibir, 2007). Small

variations in climate cause wide fluctuations in the thermal dynamics of freshwaters (Odada et al., 2006; Stenuite et

al., 2007; Verburg and Hecky, 2009; Moss, 2010; Olaka et al., 2010). Thermal stratification in the regions' lakes for

52 instance isolates nutrients from the euphotic zone, and is strongly linked to hydrodynamic and climatic conditions

53 (Sarmento et al., 2006; Ndebele-Murisa et al., 2010). Elevated water temperatures as a consequence of elevated air

54 temperatures attributed to global warming have been reported in surface waters of lakes like Lake Kivu, Vicotria,

1 Malawi (Figure 22-6). In these cases moderate warming is reducing lake water inflows and therefore nutrients,

2 destabilising plankton dynamics, thereby adversely affecting food resources for higher trophic levels of mainly 3 planktivorous fish (Magadza 2008, 2010; Verburg and Hecky, 2009; Ndebele-Murisa et al., 2011a).

4

5 **[INSERT FIGURE 22-6 HERE**

6 Figure 22-6: Changes and impacts observed in freshwater lakes of Africa.] 7

In addition to strengthening the thermocline and density stratification, climate warming is leading to declining depths of light transparent epilimnions in a number of the regions' freshwaters, due to upward shifts in thermoclines in response to elevated temperatures. This bears potential cascading effects on the aquatic ecosystems by reducing available nutrients in the upper waters thereby limiting biological production (Magadza, 2006, 2011; Ogutu-Ohwayo and Balirwa, 2006; Verburg and Hecky, 2009; Bootsma, 2006; Hecky et al., 2010; Ndebele-Murisa et al., 2010; Tierney et al., 2010, Urama and Ozor, 2010).

12 13

8

9

10

11

14 15

17

16 22.3.2.2.3. Groundwater

18 There are significant uncertainties regarding the extent to which climate change may impact future groundwater 19 supplies in Africa. Analyses conducted since the AR4 (Calow and MacDonald, 2009; MacDonald et al., 2009) 20 indicate that climate change may have no effect on future groundwater resources in areas receiving up to 200 mm 21 per year, such as in northern Africa, where low levels of current rainfall have no substantive effects on groundwater 22 recharge and projected changes in rainfall are not expected to change recharge rates; analysis by Moustadraf et al 23 (2008) corroborates this. Other studies from the northern Africa region reported a strong link between future climate 24 and aquifer recharge (Ibrahimi et al 2010; Chamchati, & Bahir 2011). Groundwater recharge in areas that receive 25 more than 500 mm per year may also not be significantly affected by climate change where, under current extraction 26 rates, sufficient recharge would remain even if rainfall diminished (Calow and MacDonald, 2009; MacDonald et al., 27 2009). By contrast, areas receiving between 200 to 500 mm per year, including the northern Sahel, the horn of 28 Africa and parts of southern Africa, may experience a decline in groundwater recharge with climate change where 29 prolonged droughts become more frequent. Areas in this rainfall zone have a current combined population of around 30 90 million people. Drought conditions that lead to insufficient groundwater recharge are compounded in places 31 where shallow aquifers with low water storage capacity predominate (Barthel et al., 2009).

32

33 The capacity of groundwater delivery systems to meet demand may take on increasing importance with climate 34 change even in areas where overall groundwater recharge may be relatively unaffected by climate change (Calow 35 and MacDonald, 2009). For example, demands on groundwater can be expected to increase where surface water and 36 shallow groundwater sources become less reliable, such as during prolonged dry periods. Also, where groundwater 37 delivery infrastructure is poor, and the number of point sources limited, prolonged pumping can lead to periodic 38 drawdowns and increased failure of water delivery systems. Expanding pumping capacity and improving and 39 regularly maintaining pumping facilities, along with more accurate assessments of aquifer recharge potential will 40 likely become more critical in areas where drought prevalence increases. Strategic coastal aquifers are also 41 vulnerable to degradation from saltwater intrusion, possibly exacerbated by sea level rise. Whilst aquifers are 42 already impacted by saltwater intrusion due to increased abstractions (Moustadraf et al 2008; Kerrou et al 2010; Bouchaou et al 2008), some studies have shown that the additional impacts of sea level rise on aquifer salinisation

43 44 will be localised although salinity could reach very high levels (Carneiro et al 2010; Research Institute for

- 45 Groundwater 2011).
- 46

47 While climate change may reduce groundwater recharge in semi-arid zones and more generally strain groundwater

48 delivery systems and infrastructure in Africa, its impact on groundwater resources more generally could be

- 49 relatively small when set against trends of population growth, urbanization, increased food demand, and land use
- 50 change in Africa. The impact on groundwater from these non-climatic drivers may dwarf those effects directly
- attributable to climate change (Calow and MacDonald, 2009; Carter and Parker, 2009; MacDonald et al., 2009; and 51
- 52 Taylor et al., 2009). For instance, rapid urbanization in Africa could significantly strain groundwater supplies to
- 53 towns and cities (Carter and Parker, 2009). Competition between agricultural and non-agricultural users of

1 of irrigated agriculture. Fischer et al. (2007) estimated that even in the absence of climate change, irrigation water

2 requirements in Africa could triple between 2000 and 2080 to meet future food demand. With irrigation viewed as

an important adaptation strategy in rainfed cropping systems, actual water withdrawals for irrigation may be greater.

Rainwater harvesting for domestic and agricultural uses, and measures to increase water productivity in agriculture,
 such as through improved management of crop biotic and abiotic stresses and adoption of drip irrigation could help

6 to offset some of the increased demand resulting from expansion of irrigated production.

7

Future development of groundwater resources to address direct and indirect impacts of climate change, population
 growth, industrialization, and expansion of irrigated agriculture, will require much more knowledge of groundwater

resources and aquifer recharge potentials than currently exists in Africa. Observational data on groundwater

resources in Africa are extremely limited and significant effort needs to be expended to fully assess groundwater (T = 1 + 1)

12 recharge potential across the continent (Taylor et al., 2009).

13 14 15

16

22.3.3. Coastal and Ocean Systems

There is an increased concern that coastal areas could suffer directly from climate change, not only through sea level rise, but also from a combination of high sea levels and storm swells (extreme events) (like it was experimented along the Durban coast in March 2007; Theron and Rossouw, 2008). Other climate change impacts (like for example an increased migration towards coastal towns due to increased drought induced by climate change; Rain *et al.*, 2011) will also affect coastal zones.

22

Considerable efforts have been done to assess the vulnerability of coastal zones to the impacts of climate change which are mainly focused on the impacts of sea level rise. Different approaches were used, including a risk approach for Cape Town (Cartwright, 2008a). Some of them are still qualitative (Naidu *et al.*, 2006), while others tried to quantify the impacts. These assessments are based either on a detailed survey of existing sea level trends through tide gauges (Mather, 2007; Brundrit, 2008; Mather *et al.*, 2009) or on analysis of historical trends in coastal retreat (Appeaning Addo *et al.*, 2008).

29 30

32

37

31 22.3.3.1. Impacts and Vulnerability

In Kenya, the impacts of climate change on the whole coastal zone were determined (SEI, 2009; see Figure 22-7), as well as for the town of Mombasa (Kebede *et al.*, 2012). By 2030, the population at risk of inundation in Mombasa, depending on the scenario used, is estimated to be between 226,780 to 299,550 inhabitants while economic assets at risk are comprised between 0.9 and 1.19 billion of US\$.

38 [INSERT FIGURE 22-7 HERE

Figure 22-7: Population and economic losses in case of climate change for the whole Kenya coastal zone (SEI,2009).]

41

The same type of assessment was done for Tanzania (Kebede *et al.*, 2010) and for Dar es Salaam (Kebede and

43 Nicholls, 2011). For Dar es Salaam and by 2030, the population and economic assets at risk of extreme water levels

44 (3.07 to 3.23 m), are respectively of 30,800 to 140,000 inhabitants and 35.6 to 404.1 million US\$. The DIVA

45 ((Dynamic Interactive Vulnerability Assessment) model was used to assess the impacts of sea level rise on the

46 whole coast (3,461 km) of Tanzania and regarding non-monetary goods, it was found that by 2030, 1,924 to 7,624

47 km² will be lost, mainly through inundation; around 234,000 people per year could be inundated and between 67,000
48 and 852,000 people living in inundated areas will be forced to migrate. Regarding monetary costs, without

48 and 852,000 people living in inundated areas will be forced to migrate. Regarding monetary costs, without 49 adaptation, residual damages have been estimated between 20 and 42 million US\$ per year of which around 2.7

50 million US\$ could be lost due to the loss of wetlands (24% being mangroves).

51

In South Africa and for Cape Town, the risk assessment gave the results captured in Table 22-2 (Cartwrigth, 2008a).

54

1 [INSERT TABLE 22-2 HERE

2 Table 22-2: Table 22-2: Land inundated and economic impacts in Cape Town based on a risk assessment 3 (Cartwrigth, 2008a).]

4

5 In Durban as well as in the town of Umhlathuze (Zitholele Consulting, 2009), the assessments were mainly

6 qualitative but it was found that the proposed developing plans for tourism in Durban could be affected by sea level 7 rise (Naidu et al., 2006). In South Africa, all the authors recognize the fact that a development too close to the 8 shoreline increases its vulnerability.

9

10 In the Southern Africa region, the following countries have also been considered (Cartwright, 2008b; Theron and 11 Rossouw, 2008):

- 12 Namibia where the coasts more vulnerable to sea level rise are located around the Walvis bay (with risks of 13 breaching with potential consequences on the harbor and low lying places in the town). The diamond 14 mining could also be affected;
- 15 Mozambique: the risks are almost everywhere with potential impacts on the two main harbours (Maputo 16 and Beira), but also problems with touristic infrastructure. There is also the fear that this could induce an 17 increase in environmental refugees in South Africa. The risks induced by salinization, especially on agriculture, as well as on coral reefs are also considered. 18

20 Assessments were also developed for Western (Niang et al., 2010; Appeaning Addo et al., 2008) and Northern 21 Africa (Snoussi et al., 2009; World Bank, 2011) with the same conclusions as those for Eastern and Southern Africa. 22

24 22.3.2.2. Adaptation

25 26 In Cape Town, it is proposed to invest in adaptation measures that should be developed under an integrated coastal 27 zone management plan. Different options (win win and additional options) as well as some decision tools (cost 28 benefit analysis and combined options) and costs for some structures are suggested (Cartwright et al., 2008) while

29 Mukheibir and Ziervogel (2007) made suggestions to develop an adaptation strategy to climate change at municipal 30

level. Moreover, Cartwrigth (2008b) suggested the need not to underestimate the role of communication as well as

31 early warning systems. In Durban (Naidu et al., 2006) as well as in the city of Umhlathuze (Zitholele Consulting, 32 2009), it is proposed that climate change and especially those changes affecting the coastline be included in the

33 development plan of the towns. It is also recognized that the best option regarding adaptation in the coastal zone is

34 not to combat coastal erosion in the long term but better let the natural processes progress.

35

19

23

36 The potential for adaptation to reduce the risks associated with sea level rise are estimated at 10 to 27 fold. Of

37 course, adaptation will have a cost but this will be lower than the economic and social damages expected if nothing

is done (Kebede et al., 2010). For example, in Tanzania, the total costs of adaptation are estimated to be between 25 38

39 and 62 million per year of US\$ by 2030 (Figure 22-8). It is also suggested that an integrated coastal zone

40 management plan be developed.

42 **[INSERT FIGURE 22-8 HERE**

43 Figure 22-8: Total costs of adaptation per year from 2000 to 2100 for Tanzania (including beach nourishment, sea 44 and river dykes) Source: Kebede et al., 2010.]

45

41

46 The role of planning in the potentiality to reduce the vulnerability of coastal towns to climate change and

47 particularly the problems of coastal flooding, is also underlined in Eastern Africa, based on the studies on Mombasa

48 (Kenya) (Awuor et al., 2008; Kebede et al., 2012) and on Dar es Salaam (Tanzania) (Kebede and Nicholls, 2011).

- 49 There is also a need to increase the implementation of laws and regulations, while increasing the sensitization of the
- 50 population. It is considered that adaptation measures will requisite funding, political will and human capital (Awuor
- et al., 2008). Based on the experience of Mombasa, Njue and Kimeu (2010) considered the traditional way of 51
- 52 building which is adapted to the climate of the town. ICZM is considered as a suitable framework for climate change
- 53 adaptation in coastal zones, countries having the possibility to use the experience from developed countries like UK

(Boateng, 2006). ICZM has been considered in the National Communications to the UNFCCC of Indian Ocean
 States (Kenya, Mozambique, Seychelles, Tanzania) (Wong, 2010).

3

Aylett (2010) based on the Durban experience indicated that the participative process – which is crucial for
adaptation to climate change - must consider not only the consensus approach but also the role that conflicts can
have in helping to change the way local governments consider the participation of the civil society. Due to the
uncertainties, it is considered that a better knowledge as well as monitoring projects should be developed in order to
understand the functioning of coastal systems and avoid maladaptation (Theron and Rossouw, 2008).

9 10

11 *22.3.2.3. Marine Systems* 12

In Africa, fisheries depend either on coral reefs or coastal upwellings. These two ecosystems will be affected by climate change through ocean acidification, rise in sea surface temperatures and changes in upwelling. Ocean

acidification (OA) is the term used to describe the process whereby increased CO_2 in the atmosphere, upon

15 accumentation (OA) is the term used to describe the process whereby increased CO_2 in the atmosphere, upon absorption, causes lowering of the pH of seawater (Chapter on the oceans). The overall ramifications of OA in the

marine environment are reviewed by Hoegh-Guldberg *et al.* (2007) and Fabry *et al.* (2008a). Projections indicate

that severe impairment of reef accretion by organisms such as corals (Hoegh-Guldberg *et al.*, 2007) and coralline

algae (Kuffner *et al.*, 2007) will rank amongst the most important consequences of anthropogenic production of

20 CO₂. The combined effects of global warming and OA have been further demonstrated to lower both coral reef

productivity (Anthony *et al.*, 2008) and resilience (Anthony *et al.*, 2011). These effects will have serious

22 consequences for reef biodiversity, ecology and ecosystem services.

23

Most findings show that the consequences of OA will be deleterious to skeletal formation in marine calcifiers (e.g. Hoegh-Guldberg *et al.*, 2007; Feely *et al.*, 2004; Kleypas *et al.*, 1999b; Marubini *et al.*, 2001; Orr *et al.*, 2005), even

affecting their stable isotope uptake (Krief *et al.*, 2010). However, heavier calcification with OA has been

27 demonstrated in coccolithophores (Feng et al., 2008; Iglesias-Rodriguez et al., 2008) which, in turn, could positively

affect climate change through increase in the albedo of the Earth's climate (Balch and Utgoff, 2009). It has similarly

29 been demonstrated that an ophiuroid brittlestar will increase its skeletal deposition under OA, but at an increased

30 metabolic cost (Wood *et al.*, 2008). Further uncertainty regarding the effects of OA in the marine environment is

introduced by the fact that the buffering capacity of the sea may increase in some areas with the gradual dissolution

32 of marine carbonate reserves by acidification (Guinotte *et al.*, 2003).

33

Regarding the status of aragonite saturation few measurements have been made in the western Indian Ocean (WIO)

35 due to the need for sophisticated analytical equipment. While the effects of elevated sea surface temperatures (SSTs)

are considered by a number of authors in discussing coral bleaching in the region (Goreau *et al.*, 2000; Obura, 2005;

37 Sheppard, 2003; McClanahan and Maina, 2003; McClanahan *et al.*, 2007), only Schleyer and Celliers (2003) gave

consideration to the consequences of OA on the high-latitude South African reefs. Global models have suggested

39 that light, temperature and Ω_{arag} , particularly the last, should be limiting on these reefs (e.g. Kleypas *et al.*, 1999a).

40 Based on these projections, Schleyer and Celliers (2003) presumed that coral reef accretion would eventually be

41 stopped by OA on the South African reefs, where accretion is already marginal. Grimmer (2011) found that the

42 mean Ω_{arag} on South African coral reefs was to be 4.33±0.21. Other parameters like high turbulence, sediment re-

43 suspension rather than cementation, high bio-erosion and competition between scleractinian and alcyonacean corals

44 are thus responsible for low accretion on the reefs. This highlights the complexity of the situation, showing that in-45 depth studies are needed and conclusions cannot be drawn from simple mesocosm experiments.

46

47 OA is nevertheless a serious issue and together with coral bleaching resulting from climate change, it will have

48 lasting effects on tropical reefs and other calcifiers. Of the world's coral reefs, 75% occur in developing countries

49 where they support artisanal fisheries in some of the most populous areas (Pauly *et al.*, 2002). While these fisheries

- 50 only contribute 2-5% to global fishery landings, they are an important protein source for coastal communities in
- developing countries (Pauly *et al.*, 2002). As these fisheries are already deemed unsustainable (McManus 1997;
- 52 Pauly *et al.*, 2002; Newton *et al.*, 2007), a further deterioration of coral reefs will have dire consequences for the
- 53 food security of humans in these areas. In the WIO, the social adaptive capacity to cope with such change varies
- 54 (McClanahan *et al.*, 2009). The fisheries themselves are also likely to be directly affected by OA as it has been

shown to be deleterious to fish larval development, growth, recruitment and survival (Baumann *et al.* 2011; Ferrari *et al.*, 2011; Franke and Clemmesen, 2011; Frommel *et al.*, 2011).

Observed changes

1

2

3 4 5

6 7

8

9

10 11

12

13

15

16

17

18 19

21

23

An analysis of sea surface temperatures along the South Africa coast shows that during the winter the western and southern coast as well as the region of Port Elizabeth are cooling (-0.55° C/decade to -0.35° C/decade), while in the system of the Agulhas current as well as along the Transkei zone it is warming ($+0.55^{\circ}$ C/decade) (Rouault et al., 2010). Globally, the Agulhas system is warming due to its intensification. Moreover, warm events are correlated with El Niño events (and the reverse), but the correlation is not always functioning. The ENSO has an influence on sea surface temperatures during the austral summer and autumn.

- 14 Observations of changes which are in agreement with the projections:
 - Shannon and O'Toole (2003) found a progressive warming of the Benguela current region (+ 0.7°C between 1920 and 2003);
 - Changes in the bird repartition (to be completed).

20 22.3.2.4. Key Processes and Trends

22 22.3.2.4.1. Desertification in Sahel area

24 Arid, semi-arid, and dry subhumid areas (where precipitation/potential evaporation = 0.05 to 0.65) cover 13 million 25 km2 or >40% of the land area of Africa, based on 1951-1980 climatology (UNEP, 1997). This analysis has not been 26 updated. Furthermore, no continent-wide analysis of land degradation using a consistent variable over time exists. 27 One spatial analysis of 1981-2006 herbaceous vegetation data by the Global Assessment of Land Degradation and 28 Improvement (Bai et al., 2010) indicates possible areas of recent degradation in southern Africa. This relatively 29 short data series does not capture potential degradation since the beginning of the 20th century and does not directly 30 analyze soil data. In Africa, research has documented the most severe desertification in the Sahel, so the most 31 published information exists for that region.

32

A decline in rainfall (Dai et al., 2004; Chappell and Agnew, 2008) and an increase in temperature (IPCC 2013,

- Volume 1, Chapter 2) comprise the two principal forms of 20th and 21st century Sahel climate variability.
- 35 Increasing sea surface temperature governs the rainfall decline (Giannini et al., 2003; Held et al., 2005; Biasutti and
- 36 Giannini, 2006; Hoerling et al., 2006; Shanahan et al., 2009). Reduction of vegetation cover amplifies the decline
- through positive feedbacks between precipitation and vegetation via reduced evapotranspiration (Zeng et al., 1999;
- Taylor et al., 2011) and increased albedo (Charney, 1975). The Atlantic Ocean constitutes the primary source of
- 39 water for the West African monsoon (Gimeno et al., 2010), while evapotranspiration from soils and vegetation
- 40 maintains storm formation in the Sahel (Taylor, 2010; Taylor et al., 2011). Although lake sediment data indicate that
- 20th century drought in the Sahel falls within the magnitude of West African droughts during the past 2500 years
 (Shanahan et al., 2009), increased anthropogenic greenhouse gas forcing during the 19th and 20th centuries has
- 42 (Shanahan et al., 2009), increased anthropogenic greenhouse gas forcing during the 19th and 20th centuries has
 43 increased sea surface temperatures, leading to the 19-20th century reduction in Sahel rainfall (Held et al., 2005;
- High and Giannini, 2006; Zhang et al., 2007). Sulfate aerosol emissions from industrialized areas of the Northern
- 45 Hemisphere also explain a substantial portion of 1950-1980 precipitation declines in the Sahel (Ackerley et al.,
- 46 2011).
- 47

- short-term changes of grasses and other herbaceous vegetation since 1981 and (2) long-term changes in trees andother woody vegetation since the 1950s.
- 51
- 52 The remotely-sensed normalized difference vegetation index (NDVI; Tucker, 1979), an indicator of herbaceous
- vegetation, increased at many locations in the Sahel from 1981 to 2007 (Seaquist et al., 2006; Heumann et al., 2007;
- 54 Ahmedou et al., 2008; Fensholt et al., 2009; Begue et al., 2011; de Jong et al., 2011). The length of the growing

⁴⁸ Analyses of impacts of climate change and desertification on Sahel vegetation examine two types of trends: (1)

1 season decreased in that time, suggesting that a more intense, but shorter, season caused any increase in herbaceous 2 vegetation (de Jong et al., 2011). In Mali, increased crop area may have contributed to the increase in NDVI (Begue 3 et al., 2011). Rain-use efficiency (RUE; Le Houérou, 1984), the quotient of NDVI and rainfall, also seems to show 4 increases at sites in the Sahel from 1981 to 2007 (Prince et al., 2007; Fensholt and Rasmussen, 2011). Correlation of 5 RUE to rainfall and higher Sahel rainfall in the 2000s may explain increasing RUE, so the recent increase may not 6 reflect a reversal of land degradation (Hein and De Ridder, 2006; Fensholt and Rasmussen, 2011; Hein et al., 2011). 7 8 Two characteristics of the NDVI data series constrain interpretation of the NDVI and RUE results. First, NDVI in 9 the Sahel mainly tracks interannual variability of herbaceous vegetation (Anyamba and Tucker, 2005), but not 10 necessarily the long-term condition of perennial vegetation (Gonzalez et al., 2012). Second, NDVI coverage began 11 in 1981 at the time of a severe Sahel drought. Interdecadal variability of rainfall led to increases in the 1980s and 12 1990s, causing the NDVI time series to reflect a short-term rebound from the drought, but not necessarily a long-13 term recovery (de Jong et al., 2011; Fensholt and Rasmussen, 2011). 14 15 Tree density and tree species richness indicate vegetation condition over longer time periods than NDVI because 16 trees often withstand years of stress before dying (Allen et al., 2010). Field counts of trees, historic aerial photos, 17 and recent satellite images show that tree density has declined since the 1950s at sites in Mali (Ruelland et al., 2011) 18 and Senegal (Vincke et al., 2010; Gonzalez et al., 2012). Field surveys also show that arid species have expanded 19 since the 1950s in Burkina Faso (Wezel and Lykke, 2006; Maranz, 2009; Gonzalez et al., 2012), Chad (Gonzalez et al., 2012), Mauritania (Gonzalez et al., 2012), Niger (Gonzalez et al., 2012; Wezel and Lykke, 2006), and Senegal 20 21 (Gonzalez, 2001; Wezel and Lykke, 2006; Vincke et al., 2010). These changes have shifted the Sahel, Sudan, and 22 Guinea zones southward toward moister areas (Gonzalez et al., 2012). At one site in Mali, tree density did not, 23 however, decrease in the period 1984-2006 (Hiernaux et al., 2009). Analysis of temperature, precipitation, 24 population density, and soil indicate that climate dominates in explaining the declines in Sahel tree density and 25 species richness (Gonzalez et al., 2012). Because the decline in tree cover may contribute to erosion, reduced soil 26 fertility, and other forms of land degradation, it indicates how climate change may exacerbate desertification. 27 28 29 22.3.2.4.2. Land degradation 30 31 32 33 34 22.3.2.4.2. *Water availability* 35 36 37 38 39 22.3.3. Key Sectors 40 41 22.3.3.1. Food Production Systems and Food Security 42

43 Africa's food production systems are among the world's most vulnerable because of extensive reliance on rainfed 44 crop production, high intra- and inter-seasonal climate variability and recurrent droughts and floods that damage 45 crops and livestock (Boko et al., 2007). Rainfall variability is an important determinant of food production in 46 SubSaharan Africa, and uncertainty and risks associated with this variability creates adverse effects to national 47 economies throughout Africa (Brown and Lall, 2006; Brown, C et al., 2010b). Better managing risks linked to 48 current climate variability in a multi-stressor context (e.g. poverty, weak institutions, lack of access to resources, 49 environmental degradation, loss of biodiversity and others) presents both a critical challenge and a key opportunity 50 for enhancing resilience of farming systems in Africa (Eriksen and Silva, 2009; Quinn et al., 2011; Tschakert, 2007). 51 52 Better managing risks associated with climate variability may help to build adaptive capacities for climate change in 53 the near-term (Cooper et al., 2008; Funk et al., 2008; Washington et al., 2006 old reference? Cross check with AR4).

54 However, agriculture in Africa could face significant challenges in adapting to climate changes projected to occur by

1 mid-century, as negative effects of high temperatures become increasingly prominent (Battisti and Naylor 2009), 2 thus increasing the likelihood that major crops in Africa could experience significant yield losses (Schlenler and 3 Lobell, 2010). I will put all of that under adaptation Reduction in growing season length is likely to be an important 4 consequence of temperature rise. It is estimated that with a 4° C temperature rise by 2090, the length of the growing 5 season could be reduced of between 5 and 20 percent, especially across extensive areas of semi-arid and dry sub-6 humid zones, and reductions in growing season length in excess of 20 percent could occur in Southern Africa and 7 the Sahel (Thornton et al., 2011). Temperature rise could also be an important factor in shifting current climates in 8 Africa away from contemporary historical precedents. Burke et al. (2009a) estimated that by 2050 the majority of 9 countries in Africa could have 'novel climates' occurring over at least half of their current crop areas. Conservation 10 of crop species biodiversity in African countries that currently have analogues to those future climates will be 11 critically important for supporting future crop breeding efforts across Africa. 12 13

14 22.3.3.1.1. Crops 15

Since the AR4, knowledge of climate change impacts on the production of crops has increased substantially,
 indicating a consistently negative impact across cropping systems and regions.

18

Cereal crops: Climate change is very likely to have an overall negative effect on yields of major cereal crops in
 Africa, with strong regional variability in the degree of yield reduction (Berg et al., 2012; Lobell et al., 2008; 2011;
 Liu et al., 2008; Thornton et al., 2009a, Walker and Schulze, 2008). Maize-based systems in Southern Africa are

among the most vulnerable to climate change, with as much as a 30 percent yield loss possible from warming by

23 2030 relative to 1990 (Lobell et al., 2008). In Eastern Africa, maize could benefit from warming at sites above

roughly 1500 m in elevation (Thornton et al., 2009a; Lobell and Burke, 2010), though the majority of current maize

production occurs at lower elevations. Simulations that combine all regions South of the Sahara suggest consistently negative effects of climate change across five major staples (rice, wheat, maize, millet and sorghum) by 2050

(Nelson et al., 2009). Wheat production in North Africa is very likely to significantly decrease under future warming

trends and decreased annual precipitation (Drine, 2011; Eid et al., 2007; Hegazy et al., 2008; Mougou et al., 2011).

Multiple studies agree that total precipitation and the frequency of wet days will decline across North Africa

30 (Driouech et al., 2010; Born et al., 2008; García-Ruiz et al., 2011; Abouabdillah et al., 2010). Of concern is the fact

that winter precipitation, crucial for rainfed agriculture, could be most significantly affected (Abouabdillah et al.,

32 2010; Tekken et al., 2009; García-Ruiz et al., 2011).

33

34 *Non-cereal crops*: Most of the literature remains focused on the main grain crops (such as maize and sorghum) but

- 35 fewer studies have addressed impacts on major non-cereal sources of calories and proteins, such as groundnuts,
- cassava, plantains, and bananas. This remains an important gap given that these crops provide the majority of
 calories in some countries research gap (Lobell et al., 2008).
- 38

8

39 Climate change could have differential effects on non-cereal crops. Cassava yields could moderately benefit from 40 warmer temperatures out to 2030 (Liu et al., 2008; Lobell et al., 2008), and suitability for growing cassava could 41 increase with the greatest improvement in suitability in Eastern and Central Africa (Jarvis et al., 2012). However, 42 Schlenler and Lobell (2010) estimated negative impacts from climate change on cassava at mid-century, though 43 these impacts are less than those estimated for cereal crops. Given cassava's hardiness to warm temperatures and 44 sporadic rainfall relative to many cereal crops, it may provide a potential option for crop substitution of cereals as an adaptation response to climate change (Jarvis et al., 2012; Rosenthal and Ort, 2011). adaptation But capturing 45 46 potential positive benefits for cassava production with climate change will require significantly greater access to 47 fertilizers and expanded pest management options for smallholder farmers, eans could experience strongly negative 48 impacts from climate change (Jarvis et al., 2012; Thornton et al., 2011). For peanuts some studies indicate a positive 49 effect from climate change (Tingem and Rivington, 2009) and others a negative one (Lobell et al., 2008; Schlenker 50 and Lobell, 2010). Bambara groundnuts (Vigna subterranea) could benefit from moderate climate change (Tingem and Rivington, 2009) though the effect could be highly variable across varieties (Berchie et al., 2012). Banana and 51 52 plantain production could decline in West Africa and lowland areas of East Africa, whereas in highland areas of East 53 Africa it could increase (Ramirez et al., 2011).

54

1 *Perennial crops*: Suitable agro-climatic zones for growing economically important perennial crops, such as cocoa,

2 coffee, tea, cashew, and cotton, could significantly diminish, with a dominant effect from rising temperatures

3 (Eitzinger et al., 2011a, b; Läderach et al., 2010; 2011a, b, c). Suitable agro-climatic zones areas that are currently

classified as very good to good for perennial crops could become more marginal, and what are currently marginally
 suitable areas could become unsuitable. In some situations, movement of perennial crops to higher altitudes could

suitable areas could become unsuitable. In some situations, movement o
 mitigate loss of suitability at lower altitudes but this option is limited.

7

8 Cocoa production currently occurring at high latitudes in Ghana and Côte d'Ivoire may remain at its current

9 suitability ranking or become more suitable for cocoa production, while coastal lowland areas may experience a

sharp decline in suitability by 2050 (Läderach et al., 2011b). The areas most strongly affected could lose 40 to 70

11 percent from their current suitability rankings of between 60 and 80 percent not clear. The altitude for optimal cocoa

12 production is estimated to shift from the current altitude of 100-230 meters above sea level (masl) to 450-500 masl

by 2050. By contrast, warmer temperatures by mid-century may benefit cashew production in these two countries

14 (Läderach et al., 2011a). New areas suitable for this production could expand.

15

16 Agro-climatic suitability for rainfed cotton production in Ghana and Côte d'Ivoire could constrict sharply by mid-

17 century due to warmer temperatures (Läderach et al., 2011c). A loss of climate suitability by up to 40 percent is

possible in the two countries, with the current optimum zone for cotton production of 350 to 450 masl being the

most strongly affected. While this zone will remain the most optimal in these two countries for cotton production, its

20 overall climate suitability will change from a designation of excellent to very good to one of good to marginal, while

21 other areas will no longer be suitable (to be clarified). Suitability for irrigated cotton production in Egypt could

change very little if farmers are able to move planting dates back several weeks to adjust for higher temperatures(Hegazy et al., 2008).

23 24

In highland areas of eastern Africa, warmer temperatures by 2050 may strongly influence the distribution of climatically suitable areas for coffee and tea production (Eitzinger et al., 2011a,b; Läderach et al., 2010). The

27 optimum altitude for tea production in Uganda is estimated to shift from the current altitude of 1450-1650 to 1550-

28 1650 masl by 2050. Given the current location of tea production in Uganda, areas with good or excellent climatic

suitability may sharply constrict by 2050, though there could be a slight increase in suitability in the southwestern

30 Ugandan highlands. Areas that do remain suitable for tea production could experience a decrease in suitability by 20

to 40 percent. In Kenya, the optimum altitude for tea production is expected to shift from the current altitude of

1,500-2,100 to 2,000-2,300 masl by 2050, resulting in diminished suitability for tea production in southwestern

Kenya and substantially increasing suitability in the central Kenyan highlands. Overall, the negative impact of warming on the amount of land area with good to excellent suitability for tea production could be much greater in

Uganda than in Kenya. Warming by mid-century could also result in a shift in the optimal coffee-producing zone in

Kenya from its current altitude of between 1400 and 1600 masl and to an altitude between 1600 and 1800 masl.

37 Coffee production at altitudes of around 1200 masl could experience the greatest decrease in suitability, while areas

around 2000 masl could increase in suitability. Overall, the decline in suitability at lower altitudes could be greater

39 than the increase in suitability at higher altitudes.

40 41

42 22.3.3.1.2. Livestock

43

Livestock systems in Africa face multiple stressors that could potentially interact with climate change and variability to amplify vulnerability of livestock-keeping communities. These stressors include rangeland degradation, increased variability in access to water, fragmentation of grazing areas, sedentarization, changes in land tenure from communal towards private ownership, in-migration of non-pastoralists into grazing areas, lack of opportunities to diversify livelihoods, conflict and political crisis, and presence of weak social security networks and weak

49 institutions for securing access to land, markets and other resources (Dougill et al., 2010; Galvin, 2009; Smucker

and Wisner 2008; Solomon et al., 2007; Speranza, 2010; Thornton et al., 2009b).

51

An important direct effect of climate change concerns the increased incidence of loss of livestock herds through an increased prevalence and severity of drought (Solomon et al., 2007). The Southern Africa region is of particular risk

54 for high livestock losses (Thornton et al., 2009). A modeling study on the pastoral systems in the Kalahari (Dougill

1 et. al., 2010), demonstrated that among several factors, climate change, and increased drought conditions in

2 particular, had the largest negative impact on the viability and value of pastoral systems. In Morocco, decreased

3 precipitation with climate change may sharply impinge on the ability of seasonal pastoralists to access grazing lands 4 (Freier et al., 2012).

5 6

7

8

9

10

11

12

13

14

Adequate provisioning of water for livestock production could become more acute under climate change. One of the few direct analysis of the effect of climate change and attendant changes in water scarcity on the livestock sector was conducted for Botswana (Masike and Urich, 2008; 2009), where most of the water for livestock drinking is pumped from the aquifers. They estimated that by 2050, climate change would result in a 20 per cent increase in water demand by cattle, while at the same time the surface water availability would decline and ground water levels would drop. The resulting need for extra pumping would lead to a 23 per cent increase in costs. Although small in comparison to the water needed for feed production, drinking water provision for livestock is critical, and can have a strong impact on overall resource use efficiency in warm environments (Van Breugel et al., 2010; Descheemaeker et al., 2010b, 2011; Peden et al., 2009). Drinking water availability is often ranked very high as a factor constraining livestock production (Gruber et al., 2009; Solomon et al., 2007) Could you merge these two sets?.

15 16

17 Livestock production could also be indirectly affected by water scarcity through its impact on food production.

- 18 Assuming no major shifts in harvest index (the proportion of non-grain biomass to grain yield), projections of
- 19 decreasing crop yields imply important declines in the availability of crop residues for livestock feeding.
- 20 Understanding the effects of changes in water availability on feed derived from forage crops and crop residues can
- 21 be gained from studies on the effects of climate change and crop production. For example, Thornton et al. (2010)

22 found that maize stover availability per cattle head decreased modestly in several East African countries.

23

24 The composition of farming systems from mixed crop-livestock to more livestock dominated food production may 25 occur as a result of reduced growing season length for annual crops and increased in the frequency and prevalence of 26 failed seasons (Jones and Thornton, 2009; Thornton et al., 2010). Transition zones, where livestock keeping is likely 27 to replace crop cultivation, were identified in a band across West Africa, and coastal and mid altitude areas in eastern and south-eastern Africa (Jones and Thornton, 2009). By 2050 these transition areas could make up to 3

28 29

- percent of the land area of the continent, areas (which ones?) that currently support 35 million people and that are
- 30 chronically food insecure. In East Africa the mixed crop-livestock systems could see varying responses to climate 31 change (Thornton et al., 2010), with likely increases in productivity in the temperate highland areas, and shifts to
- 32 more livestock-oriented production in the arid and semi-arid systems.
- 33

34 The nature of livestock keeping may also change in response to warming trends in agricultural zones, possibly

35 resulting in greater stocking of heat-tolerant livestock. A warming trend in lowland areas of Africa could result in

- 36 reduced stocking of dairy cows in favor of cattle (Kabubo-Mariara, 2008), a shift from cattle to sheep and goats
- 37 (Kabubo-Mariara, 2008; Seo and Mendelsohn, 2008), and decreasing reliance on poultry (Seo and Mendelsohn,
- 38 2008).
- 39

40 Climate change may alter disease pressure on livestock resulting from changes in the composition of livestock and 41 non-livestock host populations affecting parasite reservoirs, heightened heat and water stress on livestock that 42 increase susceptibility to diseases, and shifts in the suitable range of pathogens and parasites. Olwoch et al. (2008) estimated that the distribution of the main tick vector species (Rhipicephalus appendiculatus) of East Coast fever 43 disease in cattle could be altered by a 2° C increase and changes in mean precipitation. The climatically suitable 44 45 range of the tick may shift southward, with Botswana, Malawi, South Africa, and Zimbabwe potentially 46 experiencing an increase in the pest, while Mozambique, Tanzania, Uganda, Kenya, the Democratic Republic of 47 Congo, and Zambia potentially experiencing a slight decrease. However, there are a number of environmental and 48 socio-economic factors (e.g. habitat destruction, land use and cover change and host density) in addition to climatic 49 ones that could influence tick distribution (Rogers and Randolf, 2006). 50

- 51
- 52

1 22.3.3.1.3. Crop pests

2 3 Since the AR4, understanding of how climate change could potentially affect agricultural pests, diseases and weeds 4 in Africa is beginning to emerge. Warming in highland regions of eastern Africa could lead to range expansion of 5 pests into cold-limited areas. For example, in highland arabica coffee-producing areas of eastern Africa warming 6 trends may result in the coffee berry borer (Hypothenemus hampei) becoming a serious threat. Climate envelope 7 analysis conducted by Jaramillo et al. (2011) found that H. hampei damage could worsen in Ethiopia, Kenya, 8 Uganda, Rwanda and Burundi, with the number of H. hampei generations per year potentially doubling. One 9 important strategy for reducing damage from this pest under warmer conditions is to introduce shade-grown coffee 10 production in areas currently under full sun production. Shade systems help to buffer micro-climatic extremes and 11 may contain more natural predators of coffee pests (as reviewed by Jaramillo et al., 2011).adaptation For highland 12 banana production areas of eastern Africa, temperature increases at high altitudes may allow the highly destructive 13 burrowing nematode, Radopholus similis, to expand its altitudinal range to above 1,400 meters, where a significant portion of staple banana production in East Africa occurs (Nicholls et al., 2008). 14

15

16 Climate change may also affect the distribution of economically important pests in lowland and dryland areas of

17 Africa. The potential effect of climate change on the parasitic weed Striga is a concern given its close association 18 with drought-prone low fertility status soils and erratic rainfall, and the large yield reductions in maize, millet,

19 sorghum and upland rice due to invasions in SubSaharan Africa (Rodenburg et al., 2010). Under A2A and B2A

20 SRES and for 2020, Cotter et al. (2012) estimated that climate change could create more suitable habitats for Striga

21

hermonthica in Central Africa, whereas the Sahel region may become less suitable for this weed under the 22 assumption of an overall decreased area of production for S. hermonthica's primary hosts (maize, sorghum and pearl

23 millet). Climate change could also lead to an overall decrease in the suitable range of major cassava pests—whitefly,

24 cassava brown streak virus, cassava mosaic geminiviris, and cassava mealybug (Jarvis et al., 2012), though

25 southeast Africa and Madagascar could experience increased suitability for cassava pests (Bellotti et al., 2012). 26

27

28

29

22.3.3.1.4. Fisheries

30 Climate change is expected to impact fisheries through a variety of direct and indirect pathways. Direct effects 31 include warming in freshwater and marine environments, ocean acidification, bleaching of coral reefs, increased 32 frequency of diseases and toxic events, water stress and other extreme events, and salinization of coastal freshwater 33 bodies from sea level rise (Brander, 2007; DeSilva and Soto, 2009; FAO, 2008).

34 35 Potential climate change effects on inland fisheries have been observed in Africa. For example, there is evidence 36 that increasing temperature has reduced primary productivity of Lake Tanganyika in East Africa by increasing the 37 stability of the water column and thereby reducing upwelling of nutrients into surface waters necessary for stimulating primary production (O'Reilly et al., 2003, as cited in Brander, 2007). These changes have been 38 39 estimated to have reduced fish yields by approximately 30 percent. Also warming and drying trends around the Lake 40 Kariba (Zimbabwe) have resulted in higher rates of evaporation of lake water and increased stratification of the 41 water column, which reduces surface nutrient levels. These factors appear to be an important contributor to

- 42 declining sardine productivity (Ndebele-Murisa et al., 2010).
- 43

44 Degradation and loss of reefs will result in significant social, economic and environmental impacts on fisheries and 45 tourism. Vulnerability to reef loss was assessed by Burke et al. (2011) for inhabited reef countries and territories, 46 based on exposure to reef threats, dependence on ecosystem services (food, livelihoods, exports, tourism, and 47 shoreline protection), and adaptive capacity (ability to cope with the effects of degradation). Tanzania was among

48 nine countries that were determined to be most vulnerable to the effects of coral reef degradation. A vulnerability

49 analysis of western Indian Ocean coastal communities in five countries (Cinner et al., 2012) reported high variability

- 50 in environmental factors that influence coral bleaching. Highly exposed reefs in Tanzania, Kenya, Seychelles, and
- 51 northwest Madagascar were found to have environmental conditions conducive to bleaching, whereas Mauritius and
- 52 southwest Madagascar experience lower seawater temperatures and UV radiation, and higher wind velocity and

53 currents, resulting in relatively low exposure to bleaching. The greatest sensitivity to fisheries decline linked to coral

54 bleaching was in Tanzania and parts of Kenya and Madagascar where livelihood dependence on fishing is high. 1

- 2 There are a number of indirect, and potentially quite significant, effects of climate change ecosystems, and on
- 3 communities that heavily depend on fisheries for livelihood sustenance. Climate change could amplify negative
- effects from overfishing, pollution and ecosystem degradation, such as where wetland conversion for agriculture,
 declining mangrove forest habitat, and degraded estuaries increases vulnerability to drought, changes in rainfall
- declining mangrove forest habitat, and degraded estuaries increases vulnerability to drought, changes in rainfall
 patterns, storm surge, saltwater ingression and other manifestations of climate change (Badjeck et al., 2010). Also,
- patterns, storm surge, satiwater ingression and other mannestations of climate change (Badjeck et al., 2010). Als
 damage to fishing infrastructure (e.g. boats, gear and landing sites), transportation networks, and other physical
- 8 infrastructure from storms, storm surges, and floods disrupts access of fishing communities to fisheries, which can
- 9 deepen poverty (Badjeck et al., 2010).
- 10
- The consequences of the many and diverse impacts on capture fisheries and aquaculture, both positive and negative, on food security are more difficult to estimate than the biological and ecological consequences. A preliminary study
- 12 on food security are more difficult to estimate than the biological and ecological consequences. A preliminary study 13 by Allison et al. (2009) estimated the vulnerability of the economies of 132 countries to climate change impacts on
- 14 fisheries, based on a composite of three components: exposure to the physical effects of climate change, the
- 15 sensitivity of the country to impacts on fisheries (measured by total fisheries production, contribution of fisheries to
- 16 national employment, export income and dietary protein) and adaptive capacity within the country (a composite
- 17 index derived from life expectancy, indicators of education levels, various indicators of governance effectiveness
- and size of economy). Their analysis determined that two-thirds of the most vulnerable countries were in tropical
- Africa due to the importance of fisheries to the poor and the close link between climate variability and fisheries
- 20 production. The most vulnerable of the African countries were found to be Malawi, Guinea, Senegal and Uganda.
- 21

Food security will be a major consideration in these vulnerable countries. Cochrane et al. (2009) estimated that capture fisheries (marine and inland) and aquaculture combined contributed 36 percent to Africa's animal protein intake in 2009, while in some coastal African countries fish may contribute up to two-thirds of total animal protein intake (Allison et al., 2009). Demand for fish is projected to increase substantially in Africa over the next decade and more, with much of that new demand likely met by aquaculture. To meet fish food demand by 2020, De Silva and Soto (2009) estimate that aquaculture production in Africa would have to increase nearly 500 percent.

28

29 Economically impoverished communities whose livelihoods depend on fisheries are highly vulnerable to climate 30 change, and require the greatest focus for adaptation. Increased flexibility in fishery livelihood options that reduce 31 reliance on one fish species or activity, and measures to allow for diversification away from fisheries, on a periodic 32 basis to cope with extreme events or more permanently where fishery activities can no longer be sustained, will be 33 critical (Badjeck et al., 2010). Private and public insurance schemes that help fishing communities rebuild after 34 extreme events, and education and skills upgrading that enable broader choices for fishing communities are 35 recommended. Additionally, policies and measures that reduce overfishing and other environmental stressors and 36 that strengthen governance are consistent with adaptation goals for fisheries (Allison et al., 2009; Badjeck et al., 37 2010).

- 38
- 39

40 22.3.3.1.5. Food security

41

42 Food security in Africa faces multiple stressors stemming from entrenched poverty, environmental degradation, 43 rapid urbanization, high population growth rates, and climate change and variability. The intertwined issues of 44 markets and food security have emerged as an important issue in Africa and elsewhere in the developing world since 45 the AR4. Price spikes for globally traded food commodities in 2007-2008 and food price volatility and higher 46 overall food prices in subsequent years have undercut recent gains in food security across Africa (Alem and 47 Soderböm, 2011; Brown et al., 2009, Hadley et al., 2011, Levine, 2011; Mason et al., 2011, Tawodzera, 2011). 48 Among the most affected groups are the urban poor, who typically allocate more than half of their income to food 49 purchases (Cohen and Garrett, 2009; Crush and Frayne 2010), in addition to the rural poor, especially female-headed 50 households (Kumar and Quisumbing, 2011).

51

52 The recent spike in global food prices can be attributed to a convergence of several factors, among them extreme

- 53 climatic events that reduced food production in globally important cereal producing regions, rising energy prices,
- 54 low global food stocks, land conversion from food to biofuel production in northern countries, and speculation on

1 commodity futures markets (Liverman and Kapadia, 2010; Wiggins and Levy 2008). The expected intensification of

2 climate change could exert upward pressure on food prices of basic cereals (Hertel et al., 2010; Nelson et al., 2009),

3 though the climate change signal in the recent food price crisis was likely minor relative to other factors (Gregory

4 and Ingram, 2008). Much more research is needed to better understand potential interactions between climate

- 5 change and other key drivers of food prices that act at national, regional, and global scales. As the food system
- 6 becomes increasingly globalized, African food security may become less fundamentally dependent on conditions 7 impacting food production in Africa. As the 2008 food price crisis demonstrated, factors in other regions profoundly
- 8 impact food security in Africa.
- 9

10 Africa is undergoing both rapid urbanization and transformation of its food system, which is becoming more 11 complex and diverse. Sub-Saharan Africa is the world's fastest urbanizing region, driven both by migration and 12 natural growth. In 1950 there were just 33 million urban inhabitants in Africa, rising to a projected 412 million in 13 2010 and 566 million by 2020 (Satterthwaite et al., 2010, 2012). As discussed in Section F1, some rural to urban migration is the direct or indirect result of climate change. With this demographic shift come related shifts in diet 14 and the food system, which expose new points of vulnerability and resilience to climate-induced food insecurity.

- 15 16 Reduce and perhaps to be considered under section F
- 17

18 The urban diet in Africa is far more dependent on markets that the rural diet. The reliance on purchased food in 19 urban areas means that the impact of climate change on food security may need to consider not just production, but

20

also the processing, transport, storage and preparation in the system that moves food from production to

21 consumption. For example, there are high post-harvest losses in Africa due to inadequate transport and storage 22 infrastructure (Godfray et al., 2010, Parfitt et al., 2010). Weaknesses in the food system may be exacerbated by

23 climate change in the region as high temperatures increase spoilage and floods damage transportation infrastructure.

24 Actions to address food security in Africa would therefore benefit from assessment of options and strategies to

25 reduce vulnerabilities at each stage required to get food to households (Battersby, 2012) Research gap; this will 26 require an examination of food security beyond a productionist framing.

27

28 As a result of the changes in local and international food markets, the African food system is becoming increasingly 29 differentiated, with some sectors developing greater adaptive capacity to climate change. After a slow start (Traill, 30 2006 too old? Check), much of Africa is experiencing supermarket expansion. South Africa, Kenya and Zambia 31 were early adapters to this system, but it is clear that many other countries are now experiencing the emergence of 32 this sector (Neven et al., 2009, Reardon et al., 2007). There is no single model for impact of this supermarketization 33 and of trade liberalization opening up export markets (Humphrey, 2007) Some countries, such as South Africa and 34 Kenya, found that small holder farmers are excluded from these markets (Neven et al., 2009). Others, like 35 Madagascar, found the opposite (Minten et al., 2009). Producers included in supermarket or export contacts may 36 better placed to adapt to climate change because of the extension and input support provided by contractors (Minten 37 et al., 2009; Neven et al., 2009).

38 39

41

40 22.3.3.1.6. Adaptation, agriculture and food security

42 Evidence has increased since the AR4 that farmers are changing their production practices in response to increased 43 food security risks linked to climate change and variability. Examples include planting cereal crop varieties that are 44 better suited to shorter and more variable growing seasons (Akullo and Kanzikwera, 2007, IIED check if it is the correct author, 2011, Laube et al., 2012; Thomas et al., 2007; Yaro, 2010; Yesuf et al., 2008), constructing bunds to 45 46 more effectively capture rainwater and reduce soil erosion (Nyssen et al., 2007; Reij et al., 2009; Thomas et al., 47 2007), reduced tillage practices and crop residue management to more effectively bridge dry spells (Marongwe, 48 2011; Ngigi et.al., 2006), and adjusting planting dates to match shifts in the timing of rainfall (Abou-Hadid, 2006; 49 Vincent et al., 2011). Additional assessment of adaptation in the agricultural sector is provided below.

- 50
- 51
- 52

1 22.3.3.2. Health

3 22.3.3.2.1. Vulnerability

Africa is particularly vulnerable to the health risks of climate change. Inadequate health systems, inadequate water
and sanitation infrastructure, and poor governance interact with changes in climate to multiply existing
vulnerabilities. Mostly women and children will feel the impacts. Adverse health consequences can arise from the
interaction of generic and place-specific causes of vulnerability with climate stresses in a particular region
(droughts, floods and other extreme weather events) (Chapter 11 ZOD and SREX chapter 2).

10

2

11 Despite efforts to meet the targets set for the MDGs, inadequate human and financial resources, poor health 12 infrastructure and health systems (public health and health care) compound vulnerability to many food-and water-

borne infectious diseases, especially in sub-Saharan Africa (SREX). The annual population growth rate is 2.4%

14 (4.9% in the part C1). The total population exceeds 1 billion, with 341 million Africans lacking access to clean

- drinking water and 589 million lacking access to adequate sanitation (WHO/UNICEF 2008). Sub-Saharan Africa
- 16 has the lowest drinking water coverage, with most countries having less than 50% coverage (WHO/UNICEF, 2012).
- 17

28

35

37

18 Developing countries lose \$100 billion a year from the consequences of poor sanitation and water coverage,

19 including a higher burden of infectious diseases (UN-Water, 2008; Factsheet on Water and Sanitation, UN-Water,

20 2008; UNDP, 2007). Frequent episodes of infectious diseases coupled with food insecurity exacerbate malnutrition,

21 particularly in children and pregnant women. The burden of climate-sensitive diseases such as malaria, diarrhea, and

22 malnutrition are already highest in Africa. There were 216 million cases of malaria and an estimated 655 000 deaths

23 in 2010; a child dies every minute from malaria (World Malaria Report 2011). In 2011, malaria accounted for 22%

- of all childhood deaths (World Malaria Report, 2011). Globally, nearly one in five deaths in children is due to
- diarrhea (1.5 million deaths annually) (WHO, 2012) with 80% of deaths in Africa and Asia (UNICEF/WHO, 2009).
 One third of childhood mortality is linked to malnutrition; 70% of all children's deaths from malnutrition occur in
- 27 Africa and Asia.

Pregnant women also are vulnerable to malaria, diarrhea, malnutrition, and other climate-sensitive health outcomes (WHO, 2011). Challenges they face that could be aggravated by climate change include activities to care for their families, such as cooking and fetching water and firewood; and access to health facilities due to poor roads, poverty, and distance (WHO, 2011). Africa has the highest maternal mortality rates (590 per 100,000 live births), with the rate in sub-Sahara Africa of 640 per 100,000 for comparison, the developed regions have a rate of 17 per 100,000 live births (WHO, 2010).

36 [Insert table showing gender, climate change, and health linkages]

38 The current high burden of diseases adversely affects development of African countries with low GDP's. Climate 39 change may deepen this burden. For example, the worldwide costs of treating climate change-related cases of 40 malaria, diarrhea, and malnutrition in the year 2030 may be up to \$10 billion globally (Ebi, 2008).

42 [Insert table showing current cost of key climate change diseases (by regions in Africa) and estimated cost for43 adaptation by various studies]

44

41

45 Another emerging vulnerability is that adaptation strategies, policies, and measures implemented in other sectors 46 may adversely affect health through changing habitats for pathogens and their vectors. For example, building new 47 dams for irrigation could lead to epidemics or spread of leishmaniasis, a debilitating disease endemic mostly in 48 North Africa that can cause facial scarring and stigmatization. Women agricultural workers bear the brunt of the 49 disease burden (M.K.Chahed et al, in press). Enhanced coordination across sectors and regions, including 50 regulations where appropriate are needed to ensure adaptation efforts consider the full range of possible

- 51 consequences.
- 52
- 53
- 54

1 22.3.3.2.2.

Impacts: current and future projections

Literature on the effects of climate change on human health in Africa generally lags other sectors. Although few, results indicate climate change is affecting the current transmission of certain vector- and food-water-borne diseases in Africa, with projections suggesting increases in the magnitude and extent of impacts with additional climate change.

7 8

11

2

9 Food and water-borne diseases 10

Cholera is primarily driven by poor sanitation, poor governance, and poverty; drivers that could be exacerbated by

climate variability and long term climate change (Rodo et al., 2002; Koelle et al., 2005b; Olago et al 2007; SREX,
 2012). The frequency and duration of cholera outbreaks are associated with rainfall variability in Ghana and other

14 African countries (de Magny 2007). Further examination of common spatial and temporal patterns will facilitate

15 development of more effective early warning (de Magny et al., 2006, 2007; Emch et al 2008). El Nino-Southern

16 Oscillation (ENSO) is a driver of cholera pathogenicity and transmission (de Magny et al., 2007). The rainy season

contributed to the worst outbreak in recent African history, from August 2008 to June 2009. An epidemic started
 Zimbabwe, with more than 92,000 cases and 4000 deaths: the case fatality rate was a record 4-5%. Contamination o

18 Zimbabwe, with more than 92,000 cases and 4000 deaths; the case fatality rate was a record 4-5%. Contamination of 19 water sources after the rains from the point source spread the disease (Mason 2009). In addition to climate, poor

20 governance, poor infrastructure, limited supplies and human resource, and underlying population susceptibility (high

burden of malnutrition) contributed to the severity and extent of the outbreak.

22

Climate change could increase child undernutrition in sub-Saharan Africa, even when economic growth is taken into
 account, causing increased rates of severe stunting; the projected increase in central Sub-Saharan Africa is 23% by
 2050 (Lloyd, et. al., 2011). However, local economic activity and accessibility are likely to reduce the incidence of
 malnutrition (Funk et al., 2008; Rowhani et al., 2010, 2011). Prevention of future undernutrition will require
 increased access to food, improved socioeconomic conditions, and reductions in greenhouse gas emissions (Lloyd
 et. Al., 2011).

29 30

31 Vector-borne diseases in Africa

Research continues to support the AR4 finding that climate change could affect the geographic range and incidence
of malaria along the current edges of its distribution. Additional research is needed that takes into account current
and projected economic status. Many studies concluded that altered temperatures and precipitation patterns will
influence the spread of malaria, including contractions or expansions. (IPCC 2007; Ermert et al., 2011; Paaijams et

al., 2010; Alonso et al 2011?). There is a growing consensus that highland areas, especially in East Africa, will

- 38 experience increased malaria epidemics; the change in projected epidemic potential varies with altitude. Areas above
- 2000m will be affected (Ermert et al., 2011; Gething et al., 2012; Pascual et al., 2006; Peterson 2009; Patz et al.,
- 40 2006, Paaijamas et al., 2010; Lou and Zhao 2010).
- 41

42 The shape of the association between malaria and daily temperature variation is uncertain, with some studies

43 concluding it is non-linear and others quadratic or exponential (Alonso et al., 2011; Chaves and Koenraadt, 2010;

Paaijamas et al., 2010). ENSO events in South Africa also may contribute to malaria epidemics (Mabaso et al.,

45 2007). The debate is ongoing on local vs. international shifts in the distribution of the pathogen and vector (Ermert 46 et al., 2011; Jackson et al., 2010; Gething et al., 2012; Caminade 2011). Whilst some claim there could be shifts in

47 vector species rather than spread to different areas, particularly in the Sahel, (Tonnang et al., 2010), others believe

there will be changes in spread (Ermert et al., 2011; Jackson et al., 2010; Gething et al., 2012; Caminade 2011). One

- reason for different projections could be due to use of GCMs versus REMO models (Ermert et al., 2012). Further,
- 50 few models incorporate other drivers, such as public health interventions, malaria vectors, land use change, and

51 other indirect effects (Saugeon et al., 2009; Kelly Hope et al., 2009; Omumbo et al., 2011)

52

53 Directly or indirectly, climate change may increase the incidence and geographic range of leishmaniasis.

54 Leishmaniasis, a highly neglected disease, has recently become a significant health problem in northern Africa (Ruiz

1 Postigo, 2010) with a rising concern in western Africa because of co-infection with the Human Immunodeficiency

2 Virus (HIV) (Kimutai et al., 2009). The epidemiology of the disease appears to be changing (Dondji, 2001; Yiougo

et al., 2007; WHO 2009; 2010). Previously an urban disease, leishmaniasis now has a peri-urban distribution linked
 to changes in the distribution of the rodent host and of the vector over the last 20 years in Algeria (Aoun et al.,

5

2008).

5 6

7 Cutaneous leishmaniasis has expanded its range from its historical focus at Biskra into the semi-arid steppe, with an 8 associated upward trend in reported cases. In Morocco, a 2009 review reported epidemic transmission of L. major 9 (vector Phlebotomus papatasi) with occasional outbreaks of up to 2000 cases, followed by long periods with few or no cases (Rhajaoui et al., 2011). The disease has now spread to areas in West Africa and East Africa including 10 11 Leishmania major MON-26 in Mokolo, Cameroon (Dondji, 2001), new outbreaks in Libo Kemkem, Ethiopia (2006-12 2007), Treguine, Chad (2007), Wajir, Kenya (2008) (Dondji, 2001; WHO 2009), and in peri-urban Ouagadougou, 13 Burkina Faso where proliferation of the vector has been linked with degraded environmental conditions (Yiougo et 14 al., 2007). Outbreaks of zoonotic cutaneous leishmaniasis (ZCL) have become more frequent in Tunisia, Algeria and 15 Morocco, where the disease is endemic. The spatio-temporal distribution of leishmaniasis in central Tunisia between 16 1999 and 2004 demonstrated several areas of high incidence rates. Climate was identified as one of multiple human 17 and environmental factors that could have caused the changes (Salah et al., 2007). Environmental modification, such 18 as construction of dams, can change the temperature and humidity of the soil and vegetation that may result in 19 changes in the composition and density of sandfly species as well as changes in populations of rodent vectors. In 20 Tunisia, data collected during 2005-2010 showed a significant positive relationship between ZCL and heavy rainfall 21 2 years prior, and warmer-than-average temperatures 6 months prior (Climate Change Adaptation in Africa 22 Programme Annual Report, 2010-2011). Also, new research on ZCL in Tunisia (Interim Technical Report no.5 23 ,200) suggests a positive association between monthly incidence of ZCL and average temperature 3 and 6 months 24 prior, and a positive association with host rodent density 6 months prior. Rodent density is also positively associated

25 with average rainfall 9 months prior.

26

27 Rift Valley fever epidemics in the Horn of Africa are associated with altered rainfall patterns. Additional climate 28 variability and change could further increase its incidence and spread. Rift Valley Fever epidemics are endemic in 29 numerous African countries, with sporadic repeated epidemics. Recent epidemics in 2006-2007 in the Horn of 30 Africa (CDC, 2007; WHO, 2007; Adam et al., 2010; Andriamandimby et al., 2008) and Southern Africa were 31 associated with heavy rainfall (Chavalier, 2011), strengthening earlier analyses by Anyamba et al., 2009) showing 32 RVF epizootics and epidemics are closely linked to the occurrence of the warm phase of the El Niño/Southern 33 Oscillation (ENSO) (Linthicum et al., 1999) and with elevated Indian Ocean temperatures. These conditions lead to 34 heavy rainfall and flooding of habitats suitable for the production of the immature Aedes and Culex mosquitoes that 35 serve as the primary RVF virus (RVFV) vectors in East Africa. Flooding of mosquito habitats also may introduce 36 RVFV into domestic animal populations by vertically infected Aedes mosquitoes.

37

38 Changing weather patterns could further aggravate poverty and hunger by expanding the distribution of ticks 39 causing animal disease, particularly in East and South Africa. About 300 million Africans depend on livestock for 40 their livelihood. In sub-Saharan Africa, livestock diseases cost an estimated US\$ 2 billion, aggravating poverty, 41 hunger, and disease in humans. Globally, six million cattle are exposed to ticks annually, more than a third of these 42 in Africa. Theileriosis (ECF) ticks are vectors and agents of diseases, causing anaemia and skin damage that exposes 43 cattle to secondary infections. Ticks are cold-blooded and thus sensitive to climatic factors. However, climate is not 44 the only factor influencing tick distribution, habitat destruction, land use and cover change, and host density (Rogers 45 and Randolf, 2006). Climate change is projected to affect the transmission of tick-borne diseases through its effects 46 on ticks and pathogens. Using a climate envelope and a species prediction model (Olwoch et al., 2007), found that 47 East Africa and South Africa are the most vulnerable to climate-induced changes in tick distributions and tick-borne 48 diseases; more than 50 % of the 30 Rhipicephalus species examined showed significant range expansion and shifts. 49 More than 70 % of this range expansion was found in economically important tick species. 50

- 51 There is growing evidence that resurgence or re-emergence of some diseases (for example Chikungunya fever and
- 52 schistosomiasis) may be associated with weather and climate. In 2004, Chikungunya (CHIK), a viral disease carried
- 53 by mosquitoes, re-emerged in nations cresting the Indian Ocean, affecting nearly 500,000 in Africa, including some
- 54 200 tourists who returned home with this illness. (Epstein 2007). Water resources development, such as irrigation

1 dams recommended for adaptation in agriculture, can amplify the risk of schistosomiasis, particularly in Africa 2 (Hunter et al., 1993; Jobin 1999; Huang 1992). Schistosomiasis causes approximately 4.6 million disability adjusted life-years (DALYs), with an estimated 280,000 deaths annually (King et al. 2008). More than 207 million are 3 already infected, with an additional 700 million people worldwide at risk (WHO, 2011). Migration and sanitation 4 5 play a significant role in the spread of schistosomiasis from rural areas to urban environments (WHO, 2011; Babiker 6 et al., 198; Yuan et al., 2002). Water temperatures affect the survival of the host snail in China. Temperature change 7 is projected to increase the geographic range of schistosomiasis in China (Xiao-Nong Zhou et al 2008). 8 9 Novel hantaviruses with unknown pathogenic potential have been identified in a variety of insectivores (shrews and 10 a mole) in Africa (Klempa 2009). Climate change could affect hantaviruses by altering their natural reservoirs. 11 Changes in the geographical distribution of the rodent carriers could deliver hantaviruses to new regions, altering 12 species composition in ways that could be epidemiologically important (Klempa, 2009). 13 14 HIV/AIDS and climate change interact to perpetuate and increase vulnerability not only of the affected communities 15 but also of the affected natural resources and ecosystems. This link is primarily based on exacerbated food insecurity 16 due to climate change that further compromises the poor nutrition in most people living with HIV/AIDs (Drimie et 17 al, 2010). 18 19 Laboratory studies support the that the geographic range of the tsetse fly (Glossina species), the vector of human and animal trypanosomiasis in Africa, may l be reduced under future warming scenarios (Terblanche et al., 2008). 20 21 22 Heatwaves and heat-related health effects due to climate change are only beginning to attract attention in Africa. 23 Recent studies in West and Southern Africa indicate heat-related health effects may be of concern. Headache, 24 fatigue, and feeling very hot among school children are associated with high indoor air temperature (Dapi et al., 25 2010; Mathee et al., 2010). 26 27 28 *Future projections* 29 30 Increasing global temperatures may influence the temporal fluctuations of cholera, as well as potentially increase the 31 frequency and duration of outbreaks (Emchet al., 2008). The World Food Program projected that by 2050 the 32 number of malnourished children in sub-Saharan Africa could increase by 24 million due to climate change (World 33 Food Program?) 34 35 Climate change is anticipated to affect the sources of air pollutants as well as the ability of pollutants to be dispersed 36 in the atmosphere (Denman et al., 2007). Assessments of the impacts of projected climate change on air quality 37 indicate that changes to surface temperature, land cover, and lightning are likely to alter natural sources of ozone 38 precursor gases and consequently ozone levels over Africa (Brasseur et al., 2005; Stevenson et al., 2005; Zeng et al., 39 2008). However, insufficient climate and emissions data for Africa prevent a more comprehensive understanding of 40 the nature of the changes to air pollution. Thus the potential impact of climate change on human health due to 41 changes in air pollution is not well understood. 42 43 [Meningitis] 44 [HIV/AIDs] 45 46 47 22.3.3.2.3. Adaptation 48 49 Generic and specific adaptations measures can reduce current and projected health burdens due to climate change. 50 Generic measures are aimed mainly at reducing existing risks and vulnerabilities through improving public health

51 surveillance and monitoring, access to safe water and improved sanitation, hygiene education, and waste

- 52 management strategies; and providing better access to health care and health insurance (see Chapter 11, Tol, 2008,
- 53 Tol et al., 2007). Specific measures include implementation of early warning systems (EWS), vulnerability mapping,
- 54 and public education, discussed further below.

22.3.3.3. Industry

[tourism and others forthcoming]

22.3.4. Key Processes

10 22.3.4.1. Human Security

11 12 The protection of the vital core of all human lives in ways that enhance human freedoms and human fulfilment is at 13 the core of the concept of human security. Providing human security means protecting individuals 14 and the community from violent conflicts and from denial of civil liberties and to ensure freedom of expression and 15 belief. It also encompasses the idea of satisfying the basic needs of individuals for food, shelter and clothing 16 (UNDP, 1994). Climate change and variability have the potential to impose additional pressures on the various 17 aspects of human security. Interrelating issues between climate change and human security include water stress, land 18 use and food security, health security, and environmentally induced migration amongst others. Violence, poverty 19 and inequality are inseparable in explaining and addressing the root problem of insecurity, whether social or 20 economic (Kumssa and Jones, 2010). Human security of people in Africa is particularly threatened by the impacts of 21 climate variability. Adverse climate events not only deepen poverty vulnerability in developing countries (Ahmed et 22 al., 2009), they impact on all aspects of human security, either directly, or indirectly.

23 24 25

26

1 2 3

4 5

6 7 8

9

22.3.4.1.1. Agriculture, food security, and economic growth

27 The impacts of climate change on the agricultural sector in Africa are probably of most direct and profound nature. 28 Impacts of climate change will particularly affect agricultural and food systems (Brown and Funk, 2008). It remains 29 critical that increasing temperatures and declining precipitation in Africa resulting from climate change are likely to 30 reduce yields for primary crops, changes, which will have a substantial impact on food security in Africa, although 31 the extent and nature is uncertain (Boko et al., 2007). Periods of droughts and floods will have an impact on food 32 availability, food access, and on nutrient access (Kotir, 2010). Agriculture in Africa is to a large extent rain-fed and 33 water scarcity has a direct impact on crop and livestock farming systems; warmer and drier climates adversely affect 34 net farm revenues translating into worsening food security situation in the region (Nhemachena et al., 2010). The 35 ultimate damages of climate change may significantly affect economic growth (Lecocq and Shalizi, 2007). Climate 36 extremes exert substantial stress on low income populations in particular, the poor are most vulnerable to multiple 37 dimensions of climate change such as heat waves, sea level rise, the destruction of coastal zones and water shortages 38 due to drought (Hope, 2009). In Tanzania for example, where food production and prices are sensitive to climate due 39 to the fact that 98 per cent of arable is rain-fed, changes in climate volatility could have severe implications for 40 poverty as agriculture accounts for about half of gross production, and employs about 80 percent of the labour force 41 (Ahmed et al., 2011). For Namibia, computable general equilibrium model simulations indicate that over 20 years, 42 annual losses to the Namibian economy could be up to 5% of GDP, due to the impact that climate change will have 43 on its natural resources alone, affecting the poorest people in first place with resulting constraints on employment opportunities and declining wages, especially for unskilled labour in rural areas (Reid et al., 2008). Such losses are 44 45 detrimental, considering that unemployment, poverty, the HIV/AIDS pandemic, and household food insecurity are 46 among the main problems facing the country (Ruppel, 2011). Agriculture is also the main source of livelihood of the 47 majority of the people living in the West African Sahel, a region stressed by a fast-growing population and 48 increasing pressure on the scarce natural resources. Increases in temperature and/or changing precipitation patterns 49 will impact on the agricultural sector. Thus, the vulnerability of livelihoods based on agriculture is increased and 50 most likely exacerbate and accelerate underdevelopment, poverty and environmental degradation (Sissoko et al., 2011). In Ghana, change and variability in rainfall, temperature, and the way crops and weeds respond to the carbon 51 52 dioxide fertilisation effect have the potential to influence the productivity of the commercial agricultural sector in 53 central and southern Ghana, and associated employment opportunities (Black et al., 2011). The high sensitivity of 54 cocoa can be cited as one example for agricultural products in Ghana being particularly prone to the effects of a

1 changing climate as the geo-graphical distribution of cocoa pests and pathogens, decrease crop yields, and impact 2 farm income; whilst the magnitude of the carbon dioxide fertilisation effect varies with different crop types (and 3 weed types) and the supply of water and nutrients (Black et al., 2011). This makes Ghana's agricultural and 4 economic sector particularly vulnerable, bearing in mind, that cocoa is the dominant cash crop and - along with gold 5 and timber - Ghana's single most important export product (WTO, 2008) and has been central to its debates on 6 development and poverty alleviation strategies. Furthermore, a decline of the lake levels caused by reduced rainfall 7 over the last forty years has been observed in Ghana, which is critical with regard to economic development 8 considering that the demand for power is increasing due to economic growth and in view of the fact that 9 hydroelectric power stations generate 80% of Ghana's total national power production (Black et al., 2011; Kuuzegh, 10 2007). 11 12 13 22.3.4.1.2. Health 14 15 Human health is an important aspect of human security, with climate change potentially inequities between rich and 16 poor (Costello et al., 2009). Threats to health security are usually greater for poor people in rural areas, particularly 17 children, due to malnutrition and insufficient access to health services, clean water, and other basic necessities. 18 19 20 22.3.4.1.3. Violent conflicts 21 22 The impacts of climate change on violent conflicts, changing migration patterns and human settlements are further 23 aspects related to the concept of human security with particular relevance on the African continent. 24 25 Environmental conflict research and the linkage between climate-related environmental variability and conflict have 26 attracted much attention and debate. While there seems to be consensus in that the environment is only one of 27 several inter-connected causes of conflict and is rarely considered to be the most decisive factor (Kolmannskog, 28 2010), it remains disputed, whether the changing climate increases the risk of civil war in Africa. With regard to 29 sub-Saharan Africa relevant in this context due to the region's high dependence on rain-fed agriculture, high 30 environmental vulnerability, and weak institutional coping capacity, it is on the one hand concluded that climate 31 variability is a poor predictor of armed conflict. Instead, African civil wars can rather be explained by generic 32 structural and contextual conditions: prevalent ethno-political exclusion, poor national economy, and the collapse of 33 the Cold War system (Buhaug, 2010). Another research also focusing on sub-Saharan Africa comes to the 34 diametrically opposite result concluding that warming does increase the risk of civil war in Africa (Burke et al., 35 2009b). It has been found that there exist strong historical linkages between civil war and temperature in Africa, 36 with warmer years leading to significant increases in the likelihood of war. A roughly 54% increase in armed 37 conflict incidence is predicted by 2030, or an additional 393,000 battle deaths if future wars are as deadly as recent 38 wars. It has been argued that conflicts are more likely in regions with higher ecosystem productivity (possibly 39 resulting from vegetation recovery after population are displaced out of conflict zones), and that increased levels of 40 malnutrition are related to armed conflicts (Rowhani et al., 2011). However, with an emphasis on the role of 41 renewable resources such as freshwater and arable land it is argued, that as a long term trend, population growth and 42 resource scarcities result in violent competition (Raleigh, 2010); short term causes may trigger the outbreak of conflict (Hendrix and Glaser, 2007). Distributional conflicts will arise as due to the degradation of natural resources 43 44 as a result from overexploitation and global warming (Kumssa and Jones, 2010). Such distributional conflicts are for 45 example occurring in Somalia, with the converse observation that armed conflict may exacerbate the drought due to 46 the fact that war and military activities, and the lack of State control or any other effective form of governance have 47 led to widespread misuse and overuse of natural resources and environmental degradation. An important part of the 48 war economy in Somalia, namely the commercial production and export of charcoal resulting in deforestation is one 49 example for environmental degradation contributing to drought (Kolmannskog, 2010). 50

- 51 Research on the links between climate and conflict has often explicitly focused on how short-term weather
- anomalies affect conflict occurrence directly, or indirectly through economic growth, migration and food security.
- 53 Despite the growing literature designed to identify a direct relationship between climate changes, degradation,
- resources, disasters and violence, none have confirmed a strong and consistent relationship that is not contingent

1 upon political and economic characteristics of states (See Nordås and Gleditsch, 2007; Raleigh and Urdal, 2007; 2 Raleigh, 2010; Theisen, 2008; Witsenburg and Adano, 2007; Adano et al., 2012; Scheffran and Battaglini, 2011). 3 Whether qualitative and quantitative national and sub-national levels studies of civil war, national or disaggregated 4 studies of communal violence, the results of the direct relationship are tenuous and increasingly dependent on case 5 selections (Sutton, 2009; Buhaug, 2010; Nordås and Gleditsch, 2007). Several strands of research suffer from a lack 6 of theoretical connections between its main driver (climate) and its possible consequence (conflict), and largely rely 7 on neo-Malthusian scarcity frameworks. Critiques suggest that much of the available literature continues to 8 exaggerate the impact of environmental factors in causing or exacerbating conflict, over predicts violence and 9 elevates possibly spurious correlations into causes (Hartman, 2010; Barnett & Adger, 2007; Gleditsch, 1998; Levy, 10 1995). In contrast, case study research suggests that the political manoeuvring within states, and the marginalization 11 of the most vulnerable by the governing powers, have heightened insecurity but rarely leads to conflict (Raleigh, 12 2010). 13 14 15 22.3.4.2. Urbanization 16 17 Urban population in Africa will treble by 2050, increasing by 0.8 billion (UN, 2010). African countries are 18 experiencing some of the world's highest urbanization rates (UN-HABITAT 2008). Many of Africa's evolving cities 19 are unplanned and have been associated with uncontrolled growth of informal settlements, inadequate housing and 20 basic services, and increasing urban poverty (Yuen and Kumssa, 2011). 21 22 Climate change, with its associated erratic rainfall and extreme weather events is expected to have significant 23 impacts on urbanization in Africa. In particular, the majority of migration flows observed in response to

environmental change are internal (Jäger et al, 2009; Tacoli, 2009). In particular, extreme climate variations and,
 more specifically, water shortages, are likely to cause abrupt changes in human settlements and urbanization patterns

26 in sub-Saharan Africa more than anywhere else in the world (Marchiori et al, 2012). Rural-urban migration has

27 typically been motivated by livelihood opportunities, and traditionally involves moving into large towns and cities

28 (Barrios et al, 2006; Annez et al, 2010). Such rapid rates of urbanization represent a burden on African economies of

29 urban areas, due to massive investments needed to create job opportunities and provide infrastructure and services

30 provision. This meant that basic infrastructure services are not keeping up with urban growth, which resulted in 31 decline in the coverage of many services, compared to 1990s levels (Banerjee et al., 2007).

32

Thus, African cities and towns represent some of the most vulnerable to the impacts of climate change and climate variability (Adelekan, 2010; Boko *et al.*, 2007; Diagne, 2007; Dossou and Gléhouenou-Dossou, 2007; Douglas *et al.*, 2008; Kithiia, 2011). The impacts of climate change, which could be seen as one of the key systematic shocks, have the potential to disrupt the whole urban systems as well as its sustainability (UN-Habitat, 2010).

37

Furthermore, most of those migrating from rural areas have limited skills and education. This means that they often end up in the informal sector of the urban economy and settle in squatter areas in the peripheries of cities where

40 poverty, overcrowding, unemployment, crime and environmental degradation are common (Yuen and Kumssa,

41 2011). For instance, despite African cities generating about 55–60% of the continent's total GDP, a massive 43% of

42 its urban populations live below the poverty line (Eriksen et al. 2008). Moreover, Sub-Saharan African countries

have the highest levels of urban poverty in the world (Eriksen et al. 2008). Similarly, a study on food security in

44 urban settlements in Southern Africa, found that 77% of the people were food insecure (DCETO 2009).

45

Squatter and poor areas typically lack provisions for the reduction of flood risks or for managing floods when they
happen (Douglas et al. 2008). Floods are already exerting considerable impacts on cities and smaller urban centers in
many African nations – for instance the heavy rains in East Africa in 2002 that brought floods and mudslides,
forcing tens of thousands to leave their homes in Rwanda, Kenya, Burundi, Tanzania and Uganda; and the very

serious floods in Port Harcourt and in Addis Ababa in 2006 (Douglas et al. 2008).

51

52 Another impact of climate change on coastal settlements in Africa is the induced sea-level rise along coastal zones,

- 53 which is likely to disrupt economic activities such as tourism, fisheries, and mining. It is noted in this respect that
- 54 more than a quarter of Africa's population live within 100 km of the coast and that about 12% of urban population

live within the low elevation coastal zones. Furthermore, coastal zones will experience significant impacts arising
 from storms, floods and sea level rise. In Africa, coastal cities such as Cape Town, Maputo and Dar es Salaam with

from storms, floods and sea level rise. In Africa, coastal cities such as Cape Town, Maputo and Dar es Salaam with arge and growing populations will be affected (Bunce, 2010). Despite being the most developed of Africa's urban

areas, coastal cities are particularly vulnerable to sea level rise. "Nearly 60 per cent of Africa's total population

5 living in low elevation coastal zones is urban, representing 11.5 per cent of the region's total urban population"

6 (UN-Habitat, 2008 pg 141). Because of their large adaptation deficit, African coastal cities are poorly equipped to

7 deal with sea level rise and will be amongst the most adversely affected, leading to devastating consequences (UN-

- 8 Habitat, 2008 pg 141). All of these climate change impacts affect the poor and vulnerable most severely (Douglas *et*.
- 9 *al.* 2008; Kithiia, 2011 pg 176) making climate change one of the greatest developmental challenges facing the
- 10 continent's cities.
- 11

12 African small and medium-sized cities have "low levels of capacity to adapt to the current range of climate

13 variability, let alone any future climate impacts" (UN- Habitat, 2011 pg 178). In other words they have a high

adaptation deficit (Satterthwaite *et al.*, 2009 pg 9). The shortfall in infrastructure in African cities is a particularly

15 critical concern as adaptation is often framed in terms of infrastructural changes. It is not possible, however, "to

16 climate-proof infrastructure that is not there" (Satterthwaite *et al.*, 2009 pg 9). It is also important to question the

17 appropriateness of hard infrastructural responses such as sea walls and channelized drainage lines (Dossou and

18 Gléhouenou-Dossou, 2007 pg, 78; Douglas *et al.* 2008 pg 199; Kithiia and Lyth, 2011 pg 251) that are costly and

- 19 often maladaptive.
- 20

21 The reason for the high level of vulnerability and low adaptive capacity has less to do with climate change (Kithiia,

22 2011 pg 178) and more to do with structural factors, particularly poorly capacitated and resourced local

23 governments. Weak local government creates and exacerbates a large number of problems including the lack of

24 appropriate regulatory structures and mandates, poor or no planning, lack of or poor data, lack of disaster risk

25 reduction strategies, poor servicing and infrastructure (particularly waste management and drainage) uncontrolled

settlement of high risk areas such as floodplains, wetlands and coastlines, ecosystem degradation, competing
 development priorities and timelines and the lack of co-ordination amongst governmental agencies functions

(Adelekan 2010 pg 434, 440; Diagne, 2007 pg 552, 553, 554; Dossou and Gléhouenou-Dossou, 2007 pg 70;

20 (Ruclekan 2010 pg 454, 440, Diagle, 2007 pg 552, 555, 554, Dossou and Orenoucliou Dossou, 2007 pg 76,
 29 Douglas *et. al.* 2008 pg 187,189, 195; Kithiia, 2011 pg 177, 178; Kithiia and Dowling, 2010 pg 471, 473; Mukheibir

and Ziervogel, 2007 pg 153, 156; Roberts, 2008 pg 537; UNEP, 2009 pg 230). This increases local exposure risk,

and as a result the adaptation agenda in African cities is increasingly being linked with the disaster preparedness

32 agenda (Diagne, 2007 pg 553; Douglas *et al.*, 2008 pg 204; Roberts, 2010 pg 402). The lack of disaster risk

33 reduction strategies, however, produces reactive rather than proactive responses from resource-strapped local

34 governments (Adelekan, 2010 pg 449; Kithiia and Dowling, 2010 pg 471; Kithiia, 2011 pg 179) effectively resulting 35 in the transfer of responsibility to the individual and household level (Douglas *et al.* 2008 pg 197).

35 36

37

38 22.4. Adaptation in Africa39

Since 2007, Africa has gained a wealth of experience in conceptualizing, planning and beginning to implement and support adaptation activities, from local to national levels and across a growing range of sectors. Many of these initiatives are yet to be assessed in terms of effectiveness, equity and sustainability, and there is consensus that the scale of the activities is not yet commensurate with the need. While adaptation planning is gaining traction in many countries, most of the adaptation to climate variability and change is autonomous and largely unsupported (Vermuelen et al., 2008; Ziervogel et al., 2008).

46

Multiple uncertainties in the African context mean that successful adaptation will depend upon developing resilience
 in the face of uncertainty (Conway, 2009). This uncertainty is related not just to climatic factors, but to the multiple

48 in the face of uncertainty (Conway, 2009). This uncertainty is related not just to climatic factors, but to the multiple 49 environmental, political, social, economic and institutional stressors that act across scales, levels, stakeholder groups

- 49 environmental, pointcal, social, economic and institutional stressors that act across scales, levels, stakeholder groups 50 and sectors. At the same time, many climate-sensitive sectors in developing countries throughout the world, and
- 50 and sectors. At the same time, many climate-sensitive sectors in developing countries throughout the world, and 51 including in Africa, are currently not well adapted to current climatic risks (Smith et al, 2012). An example lies in a
- 51 Including in Africa, are currently not wen adapted to current chinatic fisks (similar et al, 2012). An example nes in a 52 locality where there is little or no protection from contemporary climate risks like floods and drought – referred to as
- 52 locarry where there is fittle of no protection from contemporary climate risks like floods and drought referred to a 53 the adaptation deficit (Burton, 2004). The inadequacy of developmental strategies to counter current climate risks
- reinforces the need for strong inter-linkages between adaptation and development, and for low-regrets adaptation

strategies that produce developmental co-benefits (Bauer and Scholz, 2010). This is of particular importance for
 Africa, given the enduring development needs.

The recognition that adaptation and mitigation should not be viewed as trade-offs, but rather as complementary
elements of the global response to climate change, is gaining traction in Africa (ref). Given the poverty and
vulnerability context, this realisation is occurring within a pro-poor orientation that seeks to leverage developmental
benefits from integrated adaptation-mitigation activities.

Social-ecological system - planetary boundaries (Rockstrom et. al., 2009), social foundation concept – safe and just space for humans (Raworth, 2012), Scaling up to "safe operating space" – Commission on Sustainable Agriculture and Climate Change (Beddington et al, 2012) – linked to Africa's adaptation context

14 22.4.1. Adaptation Needs and Gaps

15 16 Current research on adaptation and adaptive capacity emphasises the multiple stressors to which people in Africa are 17 exposed, as set out in the foregoing text on vulnerability and impacts. There is consequently a need to strengthen or 18 develop the capacity to cope with and adapt not just to short-term weather-related variability or to longer-term 19 climate change, but to many more changes - demographic developments, large-scale migration, financial crises and 20 economic conditions, changing labour markets, public health issues, quality and availability of natural resources, changing political landscapes, governance failures at multiple scales, conflicts, and so on (O'Brien and Leichenko, 21 22 2000; O'Brien et al., 2004; Leichenko and O'Brien, 2008; Twomlow et al., 2008; Bryan et al., 2009; Goulden et al., 23 2009; Westerhoff & Smit, 2009; Bunce et al., 2010; Casale et al., 2010; Berrang-Ford et al., 2011). 24

While adaptive capacity thus encompasses the abilities needed to adapt to both climate and non-climate changes, adaptation needs should be informed by an assessment of climate risks and vulnerabilities, which may follow different methods, as discussed in Chapter 14. In Africa, the LDCs have generally used the National Adaptation Plan of Action (NAPA) process to assess vulnerabilities, explore impacts, and identify priority activities that respond to their urgent and immediate needs to adapt to climate change – those for which further delay would increase vulnerability and/or costs at a later stage (UNFCCC, 2002).

31

3

8 9

10

11

12 13

32 [Insert table synthesized from NAPAs, with needs, gaps and main adaptation sectors and priority actions]

33

The need to strengthen the capabilities to deal with and adapt to climate change and its interaction with other development pressures is particularly urgent in Africa, given the continent's foremost vulnerability to climate change, because physical effects are likely to be among the most severe globally. Secondly, overall adaptive capacity is considered to be low as a result of economic, demographic, health, education, infrastructure, governance and natural factors. Thirdly, high levels of vulnerability are observed to such impacts at household and community levels (Collier et al., 2008; Busby et al., 2010).

40

As Africa is still the continent most dependent on natural-resource based economies (Collier et al., 2008), most research on strengthening adaptive capacity is focused on rural contexts. There is nonetheless a growing recognition of the specific support requirements of urban dwellers and municipal planners in Africa for enhancing their adaptive capacity to climate change impacts (Lwasa, 2010). The literature, however, stresses the vast variety of contexts that shape adaptation and adaptive capacity - even when people are faced with the same stimuli, responses vary greatly (Cooper et al., 2008; Vermuelen et al., 2008; Ziervogel et al., 2008; Gbetibou, 2009; Westerhoff & Smit, 2009).

47

48 Rural people in Africa are adapting largely without external support to a range of climate change impacts

- 49 (Vermuelen et al., 2008). Supporting both civil society organisations' and government's capacity to access, interpret
 50 and use information and facilitating institutional linkages and coordinating responses across all boundaries of
- 51 government, private sector and civil society would further enhance adaptive capacity (Brown et al., 2010).
- 52

53 Adaptation needs encompass institutional, social, physical and infrastructure needs, ecosystem services and

environmental needs, and financial and capacity needs. One of the most pressing knowledge gaps in Africa

1 concerning adaptation is the gap between supply and demand of climate change information. As noted in the AR4 2 and subsequently highlighted in the literature, monitoring networks in Africa are insufficient and characterised by 3 sparse coverage and short and fragmented records, which makes modelling difficult (Boko et. al., 2007; Goulden et 4 al., 2009; Ziervogel & Zermoglio, 2009). Across Africa, shortage of relevant information and skills, in particular for 5 downscaling climate models and using scenario outputs for development and adaptation planning, has been observed 6 as well as under-resourcing of relevant organisations, such as Meteorological Agencies (Ziervogel & Zermoglio, 7 2009: Ndegwa et al., 2010). This is exacerbated by insufficient collaboration between scientists and practitioners 8 towards closing the data gap and insufficient attention by the scientific community to communicate climate change 9 information through the right channels and products targeted at specific users (Ziervogel et al., 2008). 10 11 [Systemic causes of knowledge gaps identified in parliamentarian's understanding of climate threats and responses, 12 such as limited access to parliamentary researchers and even to the internet (IIED, 2011b).] 13 14 Technology needs assessments have been conducted in many African countries, including Cote d'Ivoire, Ethiopia, 15 Kenya, Ghana, Mali, Morocco, Mauritius, Rwanda, Senegal, Sudan, and Zambia (GEF Evaluation Office, 2011). 16 17 [Add brief synthesis of identified technology needs] 18 19 In the field of agricultural research for food security, significant technology gaps may reduce the potential impact of 20 biotechnology advances, including under-resourced extension services, incomplete understanding of optimal crop 21 management practices or their application, and imperfect knowledge of target breeding environments (Reynolds et 22 al, 2012). 23 24 In addition to these specific gaps, the need for comprehensive programmes that promote adaptation through a more 25 holistic development approach has been identified. For the Sahel, Sissoko et al (2011) call for integrated 26 programmes on desertification, water management and irrigation, promoting sustainable agricultural practices, and 27 developing alternative sources of energy. 28 29 This assessment now discusses experience in Africa with building the governance system for adaptation and 30 implementing adaptation options, before progressing to an assessment of knowledge on adaptation constraints, 31 barriers and limits, and concludes with a summary on adaptive capacity in Africa. 32 33 34 22.4.2. Experiences in Building the Governance System for Adaptation 35 36 22.4.2.1. Regional and National-Level Adaptation Policies, Strategies, and Planning 37 38 22.4.2.1.1. Regional policies and strategies for adaptation 39 40 [still to be developed – will show emerging regional approach, and provide assessment of this. 41 Includes: SADC and Lake Victoria Basin Committee developing Climate Change Strategies and Action Plans -42 CCAA supported; 43 Agreed in 2011 to develop an African Green Growth Strategy - Towards Low-Carbon Growth and Climate 44 Resilient development", builds a shared medium and long-term vision to promote sustainable and low-carbon growth in Africa; linked adaptation-mitigation approach, with adaptation seen as an urgent priority] 45 46 47 48 22.4.2.1.2. National policy, adaptation planning processes, and mainstreaming 49 50 African countries have initiated the comprehensive planning process for adaptation by developing National 51 Adaptation Programmes of Action (NAPAs) or Climate Change Response Strategies (NCCRS) (Madzwamuse, 52 2010). As of December 2011, 32 Least Developed Countries in Africa had submitted NAPAs to the UNFCCC, with 53 only Equatorial Guinea and Somalia not yet having done so. The NAPAs identified key adaptation measures and included criteria for prioritizing activities, as well as a prioritized short list of activities, for which short profiles of 54

1 projects were developed to facilitate funding for urgent adaptation needs. Sectorally, these tend to focus on

2 agriculture, food security, water resources, forestry, and disaster management (Madzwamuse, 2010; Mamouda,

3 2011), and, with respect to mechanisms, on technical solutions, education and capacity development (Pramova et al, 2012).

4 5

6 While constituting an extremely useful first step in developing a policy and strategic framework for climate change 7 adaptation, a recent study found that NAPAs and NCCRS are not optimal for facilitating an integrated response as 8 they tend to be focused on biophysical vulnerabilities, adopt sectoral and project approaches to adaptation, and do 9 not incorporate adaptation needs at the micro-level (Madzwamuse, 2010). Thus they do not sufficiently include and 10 address the adaptation needs of vulnerable societal sectors, such as women, poor people and children. For instance, 11 while gender was one of the criteria for pre-selection of projects in the Burkina Faso NAPA, 67 per cent of the 12 projects have been assessed as benefiting men in particular, with the remaining 33 per cent being of benefit to both 13 men and women (Romero Gonzalez et al, 2011). Furthermore, NAPAs have failed to integrate energy adaptation, assuming that the energy services and infrastructure required for implementation of the identified projects is already 14 15 in place, with only the Democratic Republic of Congo having developed a prioritised energy access project, apart 16 from cross-sectoral projects in Benin, Lesotho, Rwanda, and Sudan (Mamouda, 2011).

17

18 Notwithstanding the largely sectoral approach adopted in NAPAs and NCCRS, cross-sectoral adaptation planning 19 and response and risk management are already happening to some extent in Africa, through mainstreaming

20 initiatives and multi-sector actions. Concerning mainstreaming adaptation into overarching economic and

21 development planning, and into sectors, twenty countries in Africa participated in the Africa Adaptation Programme

22 (AAP), initiated in 2008, to support integrated and comprehensive approaches. The AAP was designed as a

23 transformative model, intended to integrate adaptation into national development priorities, in order to introduce

24 long-term and dynamic measures to manage climate change's intrinsic uncertainties (UNDP, 2009), including

25 expanding financing options to meet national adaptation costs at sub-national, national and regional levels (UNDP, 2009; UNDP, 2010) - for instance, the Nigerian AAP project document included as an activity developing an 26

27 expanded national resource envelope to support climate change adaptation, through development of private sector

28 possibilities for funding adaptation activities; and through the global Adaptation Fund (Government of Nigeria et al,

2009). Assessment of the outputs and outcomes of the AAP, when available, should provide valuable lessons for 29

further developing the adaptation systems in Africa. 30

- 31
- 32

33

34 There is limited evidence of moves towards a more programmatic approach to national adaptation planning, such as

35 Ethiopia's Programme of Adaptation to Climate Change (EPACC), and the more integrated approach of national

[Insert table to show AAP activities, including the fiscal / budgetary components]

36 low carbon development plans and climate resilient development strategies, for instance Rwanda's National Strategy on Climate Change and Low Carbon Development, under development in 2012.

37 38

39 Notwithstanding this progress, significant disconnects exist at the policy and planning level and implementation of a

40 more integrated adaptation response is still minimal. For example, only a small percentage of the NAPA activities

41 have received funding, and macro-economic development frameworks in Africa have been found to undercut

42 adaptive capacity of poor people through measures to draw foreign direct investment and promote industrial

competitiveness (Madzwamuse, 2010), although Collier et al (2008) find that poor business environments in Africa 43

44 impede both FDI and adaptation. While subsistence farmers are amongst the most vulnerable groups in Africa,

45 agricultural policy is frequently biased towards commercial agriculture (add other refs...; Madzwamuse, 2010). 46 Fankhauser and Schmidt-Traub (2010) propose integrating adaptation and development by climate-proofing the

47 MDGs (add analysis).

48

49 Developing countries are establishing national funding entities to manage international and domestic climate change

50 funding and encourage mainstreaming programmes and projects into national development strategies and country

51 plans (Gomez-Echeverri, 2010; Smith et al, 2012), with a national fund in the process of being established in Nigeria.

1 Policy and legislative activity is in some cases resulting in supportive enabling environments for adaptation, such as 2 in Mozambique, although financial, organisational, networking and individual capacity limitations constrain 3 mainstreaming efforts (Sietz et al, 2008). Namibia has a robust national policy on climate change (IIED, 2011b) and 4 South Africa released a Draft National Climate Change Response Green Paper in November 2010, with adaptation 5 strategies at national and provincial levels still under development. Further relevant policy developments in Africa 6 for mainstreaming climate change adaptation have included a more proactive approach to risk management in 7 disaster risk management (DRM). For instance, Ethiopia's updated Disaster Risk Management policy, which 8 includes disaster risk reduction, focuses on proactive risk management, a multi-hazard and multi-sector approach, 9 decision making based on strong risk assessments and early warning, and emphasizes decentralized and community-10 based actions (Hunde, 2012). 11 12 Legislative and policy frameworks for adaptation in southern Africa remain fragmented (IIED, 2011b), as is the case 13 for the region as a whole, where adaptation policy approaches seldom take into account realities in the political and 14 institutional spheres (Naess et al, 2011; Lockwood, 2012). Civil society institutions and communities have to date 15 played a limited role in formulation of national adaptation policies and strategies, with these processes having been 16 dominated by government actors (Madzwamuse, 2010), at the risk of inadequate inclusion of and planned response 17 to stakeholder needs of the most vulnerable groups and communities. Moreover, children and youth, who form the 18 majority of Africa's population, are excluded from climate change negotiations and national policy development 19 (African Development Forum, 2010). 20 21 22 Spatial planning 23 24 Different approaches have been taken for integrating climate change considerations into spatial planning. In South Africa, a comprehensive system of plans for integrating biodiversity and climate change considerations into spatial

Africa, a comprehensive system of plans for integrating biodiversity and climate change considerations into spatial and development planning has been developed, formulated by incorporating climate change design principles into the existing systematic biodiversity planning (Petersen and Holness, 2011). These still need to be effectively implemented, and will require efforts to ensure that decision makers understand that ecosystem-based adaptation is an integral component of the developmental agenda, rather than a competing 'green' agenda.

- _____ START BOX 22-1 HERE _____
- 31 32 33

30

Box 22-1. Ecosystem-based Planning³ for Integration of Biodiversity and Climate Change in South Africa

34 35 South Africa is one of 17 mega-diverse countries on the planet, home to three biodiversity hotspots and almost 15% 36 of known coastal and marine species. South Africa's emerging strategy of ecosystem-based adaptation to climate 37 change is based on maintaining an optimal configuration of intact natural habitat, identified through systematic 38 biodiversity planning. This includes incorporating biodiversity into spatial and development planning, and a national 39 strategy for expanding protected areas to conserve biodiversity and promote ecosystem resilience. Climate change 40 has been specifically incorporated by identifying areas needed for maintaining ecosystem functioning under a range 41 of climate scenarios, thereby accommodating uncertainty linked to projections. Biodiversity sector plans are being 42 used in seven of the country's nine provinces, and aim to guide land-use planning and decision-making by all sectors 43 that impact biodiversity. Systematic biodiversity planning has also been used to map 44 important areas that capture 44 the full range of South Africa's biodiversity patterns and ecological processes and could form the basis for 45 expansion of the country's protected estate. Some provinces and districts have made good progress in implementing 46 these plans, but in general integration of biodiversity and climate change adaptation priorities into sector policies 47 and programmes is not seen as a crucial national priority. More effective use of the biodiversity plans will require 48 active capacity building efforts focused on land-use planners and other decision makers. 49

50 [FOOTNOTE 3: "Ecosystem-based adaptation is the use of biodiversity and ecosystem services as part of an overall

adaptation strategy to help people to adapt to the adverse effects of climate change" (Secretariat of the Convention

- 52 on Biological Diversity, 2009).]
- 53
- 54 Source: Petersen and Holness, 2011.

__ END BOX 22-1 HERE _____

[Add assessment of CCA integration into spatial planning in other countries]

An inter-sectoral approach to planning and implementation for climate change can be detected in the areas of
 integrated water resources management, integrated coastal zone management, disaster risk reduction, and in some
 cases, land use planning – see case studies on multi-sector synthesis.

11 A number of studies have highlighted the key role for institutional capacity development in mainstreaming

12 adaptation, for example with respect to development assistance in Mozambique (Sietz et al, 2008). The lack of inter-

13 departmental collaboration on climate change in many African countries is an institutional constraint, as is the 14 limited coordination between government and NGOs, CSOs and private sector actors and between different levels o

limited coordination between government and NGOs, CSOs and private sector actors and between different levels of
 government and communities (Brown et al., 2010). An illustration provided is the effect of nature conservation

policies which often undermine the adaptive capacity of those depending on the resources to be protected (Brown et

al., 2010; Bunce et al., 2010), although other studies highlight that adaptation strategies can be potentially harmful to

biodiversity and ecosystem services (add refs). A further example lies in policy in many countries that favours

sedentarisation, despite mobile pastoralists usually being better able to cope with extreme weather conditions due to

their opportunistic strategy of transhumance, which enables them and their stock to track forage and water in space

and time (O'Farrell et al., 2008; Mwang`ombe et al., 2011).

22

1 2

3 4 5

6

10

23 In general, therefore, mainstreaming climate risk at the national policy and planning level has received increased 24 emphasis in Africa, but this is at an early stage (UNDP-UNEP Poverty-Environment Initiative, 2011b). More 25 attention is needed on implementation of mainstreaming plans, on priorities such as mainstreaming health and 26 climate change risks (e.g. for global Tong et al, 2008; add Africa refs); and on locating climate adaptation 27 mainstreaming efforts within what Wilbanks and Kates (2010:719) refer to as "the larger envelope of social 28 relationships, communication channels, and broad-based awareness of needs for risk management that accompany 29 community resilience." Zhu et al (2011) highlight the importance of investigating potential changes in future 30 economic and social systems under different climate scenarios, in order to increase understanding of the

- 31 implications of adaptation strategy and planning choices.
- 32 33

34 22.4.2.2. Institutional Frameworks for Adaptation

The adaptive capacity of societies depends to a large degree on the ability to act collectively, through institutions that govern social relations between individuals and social groups and for natural resource management at multiple scales (Adger et al., 2004). In recognition of this, the Cancún Adaptation Framework sets out provisions on institutions for adaptation at the global, regional and national level. While the nature of the adaptation institutions at the global level, both within and outside of the UNFCCC, are of critical importance for Africa's ability to move forward on adaptation, this is covered in other chapters (add X-ref). Regionally, Africa has a range of institutions,

42 existing and emerging, relevant to adaptation coordination and planning.

43

It is clear that governance and institutional frameworks can either enhance or constrain adaptive responses in Africa.
 At the national level, cross-cutting institutions on climate change exist in different forms, linked to nascent policies

45 At the national level, cross-cutting institutions on climate change exist in different forms, linked to hascent pol 46 and strategies (IIED, 2011b). Institutional forms include inter-ministerial committees on climate change (for

47 example, as in Ethiopia, South Africa), sometimes supplemented by multi-stakeholder institutions for adaptation

- 48 planning at multiple levels in the case of Ethiopia, which has sub-national and local coordinating forums for
- disaster risk reduction / climate change adaptation (Hunde, 2012). Government-sector challenges that weaken
- 49 disaster fisk reduction / chinate change adaptation (Hunde, 2012). Government-sector chanenges that weaken 50 adaptive capacity include inadequate coordination linked to unclear or conflicting mandates, dysfunctional
- arrangements for integration between state and other actors, high staff turnover, inadequate financing levels, and the
- 52 burden created by external reporting requirements for example to the UNFCCC and donors compounded by
- 53 weak donor coordination (...; Madzwamuse, 2010; ...). Moreover, the developing literature on institutional
- 54 frameworks to deliver effective multi-level interactions for adaptation finds that country-level multi-stakeholder

1 partnerships for national coordination need to be developed and strengthened, as do national and sub-national civil

society networks (Madzwamuse, 2010; Harmeling et. al., 2011); and that climate change adaptation agendas are
 externally driven in many countries, by donors and international NGOs, and may reflect disparate interests rather

- 4 than coherent national policy (....; Madzwamuse, 2010).
- 5

Institutions that facilitate cross-sectoral adaptation planning in order to create multiple benefits (Bizikova et al,
2010) are required at all levels in Africa. Hartmann and Sugulle (2009) show that while pastoralists in Somaliland
require support for soil conservation, water harvesting, reforestation and rangeland improvement for adaptation and
mitigation purposes, local institutions and international NGOs working in the area lack concrete plans for climate

- 10 change awareness raising and facilitating adaptation actions.
- 11

Effective implementation of governance mechanisms for sustainable natural resource management is a critical precursor for sound adaptation responses. For example, it has been noted that policies and measures that reduce overfishing and other environmental stressors and that strengthen governance are consistent with adaptation goals

- 15 for fisheries (Allison et al., 2009; Badjeck et al., 2010).
- 16

17 In the context of high levels of donor support for adaptation and climate-resilient development, some African

18 countries have established technical working groups that include government, donors, UN agencies and NGOs to 19 promote coordination and reduce the duplication of efforts and a project-level approach, for instance Ghana,

Ethiopia, ... (ref). A consolidated assessment of the effectiveness of such institutional mechanisms is lacking, but it

has been found that scenarios developed in a participatory fashion on linkages between adaptation measures,

vulnerability reduction and development priorities of the countries help to increase the integration, effectiveness and

23 relevance of donor investments (Bizikova et al, 2010).

In contexts of particularly fragile governance, institutions for reducing climate risk and promoting adaptation may be extremely weak or almost non-existent (Hartmann and Sugulle, 2009; ...). Significant investments and external support may be needed in areas where high levels of climate risk are correlated with conflict, such as in Somalia.

28 29

24

30 22.4.2.3. Sub-National and Local-Level Governance Response

Since AR4, there has been additional effort on adaptation planning at sub-national and local levels in African
countries. Given the location-specific and nuanced nature of vulnerability and exposure to climate risk, local
adaptation responses are essential to enhance resilience and safeguard livelihoods (Tompkins and Adger, 2004;
....). Moreover, formulating sub-national and local development and adaptation pathways is useful to identifying
linkages between national and other sectoral priorities at the local and regional level, as well as with donor
approaches (Bizikova et al, 2010).

38

39 Provincial/state policies and strategies: Nigeria, South Africa, others

- 40 Municipal response cities e.g. Lagos, Durban, Cape Town, others
- 41 Integrating community-based DRR and CCA into local development planning ACCRA work in Ethiopia –
- 42 participatory methodology to enhance skills of local government
- 43 Weakness of local governments to cope with decentralised adaptation response (Madzwamuse, 2010)
- 44 There is evidence of some evolution of a multi-level and multi-sector approach, for instance Ethiopia's Programme
- of Adaptation to Climate Change (EPACC), which deals with adaptation at sectoral, regional, national and localcommunity levels (Hunde, 2012).
- 47 48

49 Local-level institutions

50

51 At the local level, institutions regulating access and use of natural resource, local action and social networks are

52 crucial to facilitate innovation, experimentation and risk sharing for adaptive response (.....; Debsu, 2012; Rodima-

- Taylor, 2012). At the same time, characteristics such as wealth, gender, ethnicity, religion, class, cast or profession,
- can act as social barriers for some to adapt successfully or acquire the required adaptive capacities (Ziervogel et al.,

2008; Godfrey et al. 2010; Jones & Boyd, 2011). Based on field research conducted in the Borana area of Southern
 Ethiopia, Debsu (2012) highlights the complex way in which external interventions may affect local and indigenous

- Ethiopia, Debsu (2012) highlights the complex way in which external interventions may affe
 institutions, by strengthening some coping and adaptive mechanisms, and weakening others.
- 4

5 Impacts of climate change at the local level cannot be separated from other development pressures, as people do not

adapt separately to pressures from climate change but to whatever mix of changes they face, emphasising the need
 for climate change risks to be addressed as part of ongoing development across all sectors (Klein et al., 2007; World

- Bank, 2010; Levine et al., 2011). Furthermore, there is general consensus that support to local-level adaptation is
- 9 best achieved by starting with existing local adaptive capacity, and incorporating and building upon present coping
- strategies (see, for example, Archer et al, 2008; Dube and Sekhwela, 2007; Huq, 2011). The important role of local
- 11 organizations and informal associations in influencing adaptation responses in poor communities in Africa is
- 12 increasingly being recognised. Rodima-Taylor (2012) shows how informal associations used for conflict resolution
- 13 and economic cooperation by the Kuria people of north-western Tanzania support innovative adaptation strategies
- that reduce local vulnerability; while Dube and Sekhwela (2007) call for frameworks to guide appropriate
 community participation in the governance of local resources, to mitigate against the erosion of traditional coping
- 16 capacities and to support adaptive responses.
- 17
- In addition to participation in governance structures, the role of participation in adaptation initiatives is also generally considered to be necessary for ownership and successful outcomes, and is discussed in subsequent text on adaptation as a participatory learning process.
- 21 22

23 22.4.2.4. Community-Based Adaptation24

Developing coping mechanisms and adaptive responses to manage and ward off projected climate impacts is dependent to a large degree on local-level and community actions (Huq, 2011; African Development Forum, 2010; ...).
But lack of focus on community-level practices has been a weakness of the global discourse on adaptation.

The Community-based Adaptation in Africa (CBAA) project supported three-year climate change adaptation pilot projects at community level in eight African countries (Sudan, Tanzania, Uganda, Zambia, Malawi, Kenya,

31 Zimbabwe, South Africa), which were implemented as a learning-by-doing research approach. [Add analysis /

- 32 assessment]
- 33

Recent analyses highlight the importance of social learning and collective action to promote adaptation, especially where livelihoods are particularly dependent on natural resources – for example, poor families in South Africa and Mozambique have started collective horticulture, poultry raising and maize production projects as an adaptation response to altered rainfall patterns, where formerly they had mainly worked alone. (UNDP/UNEP Poverty-

- 37 response to altered rainfall pattern38 Environment Initiative, 2011a).
- 30 39

40 Process-related emerging lessons from community-based adaptation pilot projects in Africa include the recognition 41 that viewing adaptation as a response to multiple threats can help to achieve community acceptance of needed 42 adaptation actions as co-benefits of responding to multiple stresses (Wilbanks and Kates, 2010). Furthermore, plans 43 to support community-based adaptation must be assessed thoroughly to make sure that actions are not restricting

- 44 communities' natural adaptive capacity.
- 45
- Concerning the substance of community-based adaptation, there is consensus that scientific information often fails
 to provide what is required to support communities in their local adaptation processes (see for example Huq, 2011) –
- this is discussed further in sections on needs and gaps, and on knowledge development, in this chapter. Local
- 49 adaptation planning using participatory scenario development workshops has revealed the following important areas
- 50 for pro-poor adaptation: social protection, services and safety nets to enhance the situation of vulnerable groups;
- 51 better water and land governance to enable effective infrastructure management and community-based activities;
- 52 enhanced water storage and harvesting, and better post-harvest services to maintain the livelihoods of rural people
- 53 and reduce outmigration; strengthened civil society, and involving decentralised structures and traditional authorities
- 54 in planning; and more attention to urban and peri-urban areas heavily affected by migration of poor people, yet

lacking production systems and livestock (Bizikova et al, 2010). These findings are based on work carried out in
 Mozambique, Ghana, and Ethiopia, as well as Bangladesh.

3 4

5

6

7

8

9

10

11

Given that much of the adaptation responses happening in Africa are autonomous, capacity development to advance bottom-up adaptation planning is required, as well as regional institutional capacity building, including through networks of practitioners (UNEP report (2011) and ACCA 2009). Country actions on developing the enabling environment for community-based adaptation are in their infancy, but examples include the developing frameworks in Morocco for up scaling community-based adaptation both horizontally, through replication of successful pilot projects, and vertically, through integration of community-based adaptation into national strategies and policies (Oumoussa, 2012).

12 [Incomplete – refs to add: Koelle and Anneke, undated; Heltberg et al, 2012; etc]

13 14 15

16

22.4.2.5. Equity, Gender, Children, and Human Rights-Based Approaches in Adaptation

17 While limited attention has been paid to the factors of equity and social justice in adaptation initiatives (Thomas and 18 Twyman, 2005), including questions on the differential distribution of adaptation benefits and costs (Burton et al. 19 2002), some additional experience has been gained in the recent past in Africa with respect to several critical 20 thematic areas for an equitable approach to adaptation: gender, human rights based-approaches, and involvement of 21 vulnerable or marginalized groups such as indigenous peoples and children. This is a vital area for further study and 22 assessment: as noted in the Special Report on Extreme Events, "Inequalities influence local coping and adaptive 23 capacity, and pose disaster risk management and adaptation challenges from the local to national levels" (SREX 24 SPM. 2012: 8).

25 26

27

22.4.2.5.1. Gender and adaptation in Africa

28 29 Gender is one of the critical dimensions for investigating how the impacts of climate change are distributed, as well 30 as for optimising adaptation actions (Patt et al, undated). It is increasingly understood that gender inequalities 31 amplify climate risks and vulnerabilities (Watkins, 2007). Given existing low levels of gender equality - a 2012 32 estimate was that 34 - 77% of the global population fall below the social foundation for gender equality (Raworth, 33 2012) - climate risks place gains made in this area in jeopardy. This relates both to a lack of empowerment and 34 participation in decision-making (Patt et al, undated), as well as by placing a heavier burden on women's household 35 roles (UNDP, 2011). In Africa, actions to cope with climate-related depletion of natural resources increase women's 36 workload and worsen women's time poverty, through for example additional time spent by women to fetch water or 37 firewood (Romero Gonzalez et al, 2011). This threatens developmental gains - for example, educational 38 achievements, if girls are kept out of school to assist with heavier household duties (Raworth, 2008). Despite 39 differential impacts, there has been little research on understanding different adaptive strategies of benefit for 40 women and men. Adaptation actions in Africa since the AR4 have made additional efforts to integrate gender as a 41 cross-cutting issue. Gender-sensitive approaches adopted to mainstream gender into climate change adaptation 42 planning and decision-making by the 20 African countries implementing the Africa Adaptation Programme (AAP) 43 fall into three categories, as depicted in Table 22-3. 44

45 [INSERT TABLE 22-3 HERE

46 Table 22-3: Mainstreaming gender into climate change adaptation in the AAP.]

47

48 As the analysis in which these examples were presented was made in early stages of implementation of the AAP,

49 results are not yet available from full implementation. It will also be important to understand how gender

50 dimensions are being integrated into disaster risk reduction, preparedness and response, given the heightened

51 vulnerability of women and girls to disasters (WFP, ??). Security of tenure over land and resource access is

52 commonly seen as a critical enabling provision for enhancing adaptive capacity of poor and vulnerable people

53 (African Development Forum, 2010; add refs), but this, together with opportunities for employment, is frequently

not sufficiently extended to women in adaptation response frameworks (Madzwamuse, 2010).

A recent study points to opportunities inherent in adaptation for women. It notes that women have been shown to be
better at the kind of decision making demanded by adaptation to climate change, including long-term thinking,
trusting and integrating scientific knowledge, and learning how to take decisions in uncertain conditions (Patt et al,
undated). *Look for relevant African analysis and reference*

6 7 8

9

19

24 25

26

1

22.4.2.5.2. Child-centered approaches to adaptation

10 While children and youth have largely not been involved in national or sub-national adaptation policy and strategy 11 formulation, an increasing number of programmes and research initiatives in Africa are now focusing on the 12 vulnerability of these groups to climate change, and on targeted adaptation responses for them, or what some term a 13 child-centred approach to disaster risk reduction and adaptation (Tanner and Seballos, 2011). Many of these involve 14 seeing children and youth as critical change agents (Unicef refs, IDS), and using approaches that stress agency and 15 empowerment, rather than passive victimization (Seballos and Tanner, 2011), or using the opportunities inherent in 16 their 'innovative energies' to constructively tackle climate change risks (African Development Forum, 2010:6), 17 while others caution on limits to this agency related to power imbalances between children and adults, and different 18 cultural contexts that may constrain children's agency (IDS - Cannon ref).

[Develop this section, drawing on refs in Africa, including IDS, Save the Children, Plan International, Unicef
 (country studies: South Africa, Kenya), Child-centred CBA in the Horn of Africa - Save the Children
 Link with percentage of African population under 18]

22.4.2.5.3. Human rights-based approaches to adaptation

27 Using a human rights-based approach to development (HRBA) can assist with ensuring that equity issues are 28 understood and interventions are designed to promote greater equity in development, disaster risk reduction and 29 adaptation to climate change. Using HBRA means asking the critical questions of 'what, why, who and what 30 capacities?' (UNDG, 2009 check date). For example, in the context of disaster risk, this means a risk analysis based 31 on human rights, which would include asking questions about what the underlying and root causes of the 32 vulnerabilities that are leading certain groups to suffer from disaster risk are, who has the duty to reduce these 33 disaster risks, and what capacities are needed to address disaster risk, both for rights holders and duty bearers. [Show 34 link to context of gender and children, e.g. Plan International – Climate change undermines children's rights - add 35 examples, and discussion on use in Africa in adaptation context]

36

At the community level in Africa, people continue to use indigenous and traditional knowledge that provides valuable input towards identifying measures for climate change adaptation. However, indigenous peoples remain hardly recognized in climate change policies and mechanisms, internationally and nationally, and their own potential to adapt is still barely understood and supported (Salick and Byg 2007). In addition, current agricultural policies, subsidies, research and intellectual property rights promote modern varieties at the expense of local knowledge and biodiversity (IIED 2011a).

43

HRBA highlight the need to focus adaptation efforts on vulnerable groups, which would include children and youth,
aged and disabled people, internally displaced persons and refugees. Given their higher vulnerability to climate
change, and lower adaptive capacity in many cases, adaptation responses need to specifically target these groups (...;
African Development Forum, 2010; ...). Concerning the overall approach to adaptation, some argue that what they
see as the necessary shift from technological-based adaptation to rights-based adaptation has yet to be made (Harjeet
Singh, Action Aid, personal communication at CBA6, 19th April 2012, *add document ref*).

- 50
- 51 [Explore potential contribution to changing power relationships through HRBA]
- 52 53
- 54

1	22.4.2.6. Interactions between Adaptation Governance Levels
2 3	Policies and institutions impact on the local level / autonomous response, and projects / local experiences may also
4	impact on policy
5	Emphasis in recent adaptation initiatives on policy advocacy; and importance of leadership and decision making
6	Emphasis in recent dauptation initiatives on policy davocacy, and importance of reductship and decision making
7	At national level, generally weak institutional capacity, in particular for managing shared natural resources such as
8	international rivers or other water bodies and forests (Goulden et al., 2009; Brown et al., 2010), for integrating
9	climate adaptation with development activities to coordinate and lead local level efforts (Belay Simane et al., 2012)
10	or for co-producing and integrating different knowledge systems between farmers and agricultural experts
11	(Newsham & Thomas, 2011) is what hinders adaptive capacity of people are local level.
12	
13	There is evidence of the influence of local-level projects on the adaptation policy environment too. Include examples
14	from AAP. Tschakert et al. (2010) suggests that dominant discourses on climate change in West Africa, which
15	emphasize drought and desertification are out of touch with local realities. Based on a case study of Ghana, she
16	found that extreme rainfall events - and related flooding - are prominent in local perceptions of climate risks, and
17	communities have developed a range of response strategies to cope with them. The official bias towards drought
18	means that policies do not capitalize on such local knowledge and experience for building resilience to future
19	climate change.
20	
21	Institutional factors that have been highlighted as particularly crucial for adaptive capacity in Africa are related to
22	land tenure and secure access to other natural resources (Brown et al., 2010; Bryan et al, 2009). Tenure security over
23	vital assets, not necessarily private ownership, is widely accepted as being crucial for enabling people to make
24	longer-term and forward-looking decisions in the face of uncertainty, such as changing farming practices, farming
25	systems or even transforming livelihoods altogether.
26	All Engening der englisse Charles and an der der engenen der ister (Series and engiette
27	Add: Emerging view that combination of bottom-up and top-down approaches is key to effective and equitable
28 29	adaptation
29 30	Under uncertain climatic futures, hierarchical governance systems that operate within siloes will no longer be viable.
31	but will need to be replaced with more adaptive, integrated, multi-level and flexible governance approaches, and
32	inclusive decision making that can operate successfully across multiple scales – or adaptive governance and co-
33	management (Folke et al., 2005; Olsson et al., 2006; Koch et al, 2007; Berkes, 2009; Pahl-Wostl, 2009; Armitage &
34	Plummer, 2010; Bunce et al., 2010; Plummer, 2012). Such governance systems, dealing with complex social-
35	ecological conditions are increasingly emerging and are recognising feedback processes, nonlinearity, collaborative
36	processes and systematic learning as a way of dealing with resource uncertainty and environmental change by
37	fostering multi-level (global to local) interactions among social actors, often with conflicting interests, innovative
38	ways of producing and sharing knowledge, and linking science and policy through communities of practice
39	(Plummer & Armitage, 2010).
40	
41	There has been additional emphasis in the literature and in practice on developing African leadership for climate
42	change. Initiatives have included building research leadership through the Africa Climate Change Fellowship
43	Programme (Climate Change Adaptation in Africa Programme, 2011); strengthening climate negotiators from LDCs
44	including through bursaries for extra delegates, evidence-based technical support and regional workshops to develop
45	negotiating strategies and develop relationships with finance, planning and foreign affairs officials and
46	parliamentarians (IIED July 2011 Reflect & Act); and other initiatives.
47	
48	
49 50	Decision-making for adaptation
50	Making desisions about adoptation langely concerns more in a superior superior superior state of the superior
51 52	Making decisions about adaptation largely concerns managing uncertainty and incorporating the perspectives of diverse stakeholders and system components, especially the most vulnerable. Some have concentualized the

- 52 diverse stakeholders and system components, especially the most vulnerable. Some have conceptualized the 53 decision-making process in terms of a set of steps, for instance, vulnerability and risk assessment, identifying
- 54 options for adaptation, and prioritizing options (Zhu et al, 2011).
 - _____

1 2 To be developed 3 "decisionmaking processes should be participative, facilitated, and consensus-building oriented" "To assist with 4 decision-making, the Community-based Adaptation (CBA) framework is proposed for creating inclusive 5 governance. The CBA framework engages a range of stakeholders directly with local or district government and 6 national coordinating bodies, and facilitates participatory planning, monitoring and implementation of adaptation 7 activities." (Zhu et al. 2011) 8 Stakeholder processes & criteria for prioritizing adaptation options (Zhu et al, 2011) 9 A critical issue is how planning and decision making for adaptation uses scientific evidence and projections, while 10 also managing the uncertainties within the projections (...; Dodman and Carmin, 2011). 11 Range of tools used in adaptation planning; most tools focus on early stages of planning, with fewer tools available 12 to assist with implementation and evaluation (CDKN guide and article) 13 14 15 22.4.2.7. Economics of Adaptation 16 17 Additional case study: Multiple stakeholders' economic analysis in climate change adaptation: case study of Lake 18 Chilwa Catchment in Malawi - Lunduka (IIED) 19 20 21 22.4.2.8. Monitoring and Assessing Adaptation 22 23 As defined in Chapter 14, success in adaptation is regarded as any type of adjustment that reduces climate risks or 24 vulnerability to climate impacts to previously determined levels and that promotes efforts to achieve economic, 25 social, and environmental sustainability (Doria, et al., 2009). 26 27 Regional / global assessments e.g. evaluation of the GEF Special Climate Change Fund (SCCF) 28 Assessing policy: Halsnæs and Verhagen (2007) show that it is possible to use indicators of wellbeing to assess 29 development-based climate change adaptation and mitigation. 30 Local-level monitoring of adaptation actions: e.g. in a participatory action research framework, combined with 31 integrating climate projections, local monitoring of climate variables and collaborative assessment of 32 coping/adaptation actions (for example, Archer et al (2008) in marginal environment of the Koue Bokkeveld, South 33 Africa) 34 A further identified problem is that vulnerability analysis mostly does not provide a baseline for measuring progress 35 (Moench, 2011). 36 Brooks et al (2011); Anderson (2011); UNDP evaluation framework 37 38 Osbahr et al (2010) focus on features of climate adaptive processes that lead to successful adaptation, while 39 emphasising that assessment of adaptation success is constrained by "the scale of analysis in terms of the temporal 40 and spatial boundaries of the system being investigated" re-word once additional references are added for this 41 point. Notwithstanding these constraints, possible key success factors lie in the role of social networks and 42 institutions, social resilience and innovation (Osbahr et al, 2010). 43 44 Adaptation actions funded through international funding mechanisms have been found to be highly relevant to 45 national sustainable development agendas of participating countries (GEF Evaluation Office, 2011). Some 46 assessments indicate that donor portfolios are supportive of adaptation - for instance, donor investment at the sub-47 national level in Mozambique was assessed as having a high share invested in sectors with climate sensitivity, and to 48 some degree in areas with high risks of cyclones, floods and droughts (Sietz et al, 2008). Add counterview 49 50 51

1 22.4.3. Experiences with Adaptation Options

22.4.3.1. Overview

There has been considerable progress in exploring adaptation options, approaches and decision tools in Africa since the IPCC Fourth Assessment Report. However, planning and selection of options for adaptation responses is still an evolving knowledge area (Dodman and Carmin, 2011), and many of the diverse initiatives implemented in Africa have been at the pilot or experimental scale. Adaptation options and approaches used at different levels and scales in Africa include disaster risk reduction, early warning systems and disaster preparedness; social protection and indexbased weather insurance; technological approaches and climate-resilient infrastructure; sustainable land management and ecosystem restoration; livelihood diversification and other social processes and socio-economic mechanisms. Projects, initiatives and programmes combine different approaches and mechanisms temporally and spatially, as do people and households. In recognition of the socio-economic dimension of vulnerability (Bauer and Scholz, 2010), the previous focus on

13 14

2 3

4 5

6

7

8

9

10

11

12

15

16 technological solutions to directly address specific impacts is now evolving towards a broader view that highlights

17 the importance of social, institutional, policy, knowledge and informational approaches (African Development

18 Forum, 2010; Chambwera and Anderson, 2011), and on linking the diverse range of adaptation options to the

19 "multi-faceted livelihood-vulnerability risks" faced by many people in Africa (Tschakert and Dietrich, 2010). "Soft 20 path" measures are seen as holding promise for adaptation strategies, as well as the possible objectivity of criteria-

21 based selection of adaptation options, compared to expert judgement (Martens et al., 2009).

22

23 Adaptation measures are presented in various categorisations, often in terms of apparent opposites: autonomous and 24 planned, anticipatory and reactive, private and public (AR4; Bauer and Scholz, 2010; Collier et al, 2008), and there 25 is consideration of what constitutes successful adaptation. Examining small-scale farming livelihoods in southern 26 Africa, Osbahr et al (2010) define as successful actions that promote the resilience of systems and 'legitimate'

27 institutional change, thereby initiating and maintaining collective action.

28

29 Given the variety of intersecting social, environmental and economic factors that may prevent (in the case of limits) 30 or hamper (in the case of barriers) society, governments, communities and individuals adapting to perceived and 31 future unknown climate variability and change (Jones et al. 2010, Jones 2011, Figure to be added), adaptation is 32 increasingly recognised as a complex process involving multiple linked steps at several scales rather than a series of 33 simple planned technical interventions (Moser and Ekstrom 2010). Thus an evolving focus in the literature is on 34 flexible and innovative approaches to planning and implementing adaptation. Flexible approaches are required to 35 deal with the uncertainty inherent in climate projections, compounded by other sources of flux that impact on

36 populations in Africa, and the desirability of adjusting approaches based on lessons learned (many more refs to add;

37 Dodman and Carmin, 2011; ...), through a learning-by-doing or experiential learning modality (....; ...; Huq, 2011).

38 Innovation is seen as a key component of potentially successful adaptation processes (Tschakert and Dietrich, 2010;

39 Scheffran et al, 2011; Dodman and Carmin, 2011). These issues are discussed further below.

40

41 Importance of gender analysis beforehand and consistent application of it: adaptation projects aimed at women may 42 actually negatively impact women – for example, by increasing their workload without giving them any more control 43 over assets, if they have not factored in strategic interests such as access to and control over resources (Romero 44 *Gonzalez et al*, 2011)

45 46 Within the context of the emerging Green Economy discussions, and given Africa's ongoing development needs, 47 questions to ask include how adaptation programmes can be designed towards meeting the health, education and em-48 ployment needs of communities (African Development Forum, 2010). Similarly, for integrated adaptation and 49 mitigation strategies to be effective and sustainable, it is necessary to understand the synergies and trade-offs 50 between approaches – for instance, in the agriculture sector, between various practices for food security and for

51 mitigation of greenhouse gases (Chambwera and Anderson, 2011).

1 Recent analyses emphasise the magnitude of actions for adaptation that are needed to protect societies and

2 economies from climate change impacts at the local scale, in both rural (refs) and urban (Dodman and Carmin,

2011), and add quote on significant amount of adaptive capacity to be built.

5 The following discussion of adaptation options and approaches under discrete headings does not imply that these are 6 mutually exclusive or being approached in isolation – people, institutions and projects are employing a range of 7 approaches in varying degrees of coordination and synthesis, as some of the discussion and examples that follow 8 indicate.

9 10

22.4.3.2. DRR and Disaster Risk Management

The link between disaster risk reduction and adaptation to climate change is well accepted, and African countries have gained experience in a range of approaches to offset the impacts of natural hazards on individual households, communities, and the wider macro-economy. Risk reduction strategies employed in Africa include early warning systems, emerging risk transfer schemes, social safety nets, contingency funds and investment to address disaster risk in national and local public planning and budgeting (....;UNISDR, 2011). These are important in responding to sudden disasters, slow-onset disasters, and complex emergencies, all of which may be climate-related.

The paradigm shift from crisis management to proactive risk management apparent at the global level has been taking place in Africa too. Investment in disaster risk reduction reduces both the short- and long-term impacts of disasters, and the co-benefits of integrating DRR and climate adaptation are becoming increasingly accepted (X-ref to chapter 14). Risk reduction mechanisms are intended to reduce vulnerability and strengthen resilience, thereby building capacities to advance adaptation to climate change impacts (UNFCCC, 2008; UNISDR, 2011). There are successes and challenges associated with each particular risk management strategy.

26 27

28

29

22.4.3.2.1. Early warning systems

Early warning systems (EWS) are gaining prominence as stakeholders from within and outside government in Africa are strengthening early warning capabilities in order to assess and monitor risks and warn communities of a potential crisis. Effective EWS are essential in order to assess, to monitor risk and warn communities of a potential crisis, and to save lives and livelihoods (UNFCCC 2008). Regional systems such as the Permanent Inter-States Committee for Drought Control in the Sahel (CILSS) have been providing farmers with critical agro-meteorological information and their operation as EWS is seen as crucial in the context of adaptation (Sissoko et al, 2011).

36

37 There are several national and local EWS on food and agriculture in West Africa and the Sahel that take various 38 food and nutritional threats into account. For example, Niger's EWS collects food availability and accessibility data 39 twice a year, helping both the government and international community effectively react to the food, nutritional and 40 pastoral crisis that raged in 2010. Additionally, community-based EWS and emergency response initiatives have 41 also been promoted in this region (FAO 2012). In Mauritania, following a locust outbreak in 2003 and 2004, 42 surveillance devices were strengthened to allow for regular information gathering, propagation risk assessment and 43 implementation of adequate response plans, preventing further upsurge to other countries in the sub-region (FAO 44 2012). A similar system is found in Ethiopia and Burkina Faso in which monthly monitoring is conducted by local 45 government officials against a set of indicators, including food production, prices, human and animal health and the 46 onset and distribution of rains. There are also ad hoc assessments following the onset of a crisis (Pantuliano and 47 Wekesa 2008). Add on FEWSNET and other national / regional responses

48

49 Kenya, Mauritius, Tanzania and Tunisia are introducing EWS through their participation in the Africa Adaptation

50 Programme, focusing on different issues and sectors, and with a gendered approach. In Kenya, local knowledge

51 systems used for making short, medium and long-term decisions on farming and livestock-keeping are being

52 supported by the EWS, whereas in Tunisia, the early warning system includes agreed indicators for coastal flooding,

- 53 sea-level rise and salt content in groundwater (UNDP, 2011).
- 54

1 In the health sector, EWS that have employed weather forecasting to predict disease have also been used for 2 adaptation planning and implementation for some diseases. In Botswana, the incidence of malaria four months prior 3 to a possible outbreak has been documented (see Chapter 11). Eco-climate data associated with disease outbreaks in 4 man and animals can be effectively monitored using global satellite data (Ayamba, 2006). Using a combination of

5 satellite and other measurements, including sea surface temperatures, outgoing longwave radiation, rainfall, and

- 6 landscape ecology using the normalized difference vegetation index (NDVI), conditions likely to lead to an outbreak
- 7 of Rift Vallev fever (RVF) were predicted and a 2-6 weeks warning provided, prior to the occurrence in the Horn of
- 8 Africa from December 2006 to May 2007. Entomological confirmation was later done in the areas predicted. This
- 9 facilitated prompt disease outbreak response and is likely to form a basis for future outbreak predictions using global
- 10 satellites (Ayamba et al., 2009). Models used to predict the incidence of meningitis are now also more advanced and
- 11 will be useful in adaptation planning and implementation (Thomson et al., 2006; Cuevas et al., 2007). 12

13 While there is evidence that African households can effectively manage climate variability if they receive early

14 warnings (refs), the challenge of conveying useful information in local languages remains a problem (FAO, 2011).

15 Moreover, households rarely have direct access to EWS as communication to remote areas remains a problem due to

16 limited electricity and phone access (Hellmuth et al., 2007). Another challenge with EWS is national-level mistrust

17 of locally collected data, which is perceived to be inflated to leverage more relief resources, resulting in additional 18 seasonal assessment exercises that prevent timely responses to crises (Pantuliano and Wekesa, 2008). Assessment

19 will be needed to understand whether and how the latest generation of EWS currently being developed in Africa are

20 able to overcome these challenges.

22.4.3.2.2. Vulnerability assessment and emergency preparedness

25 *Experience, capacities, tools and systems in food security and vulnerability analysis and mapping, emergency* 26 preparedness and response

27 Integrating climate change considerations into existing vulnerability and food security assessments; good example 28 WFP in Kenya, linking with preparedness

- 29 *Van Vliet (2010) – participatory vulnerability assessment in Cameroon*
- 30

21 22 23

24

31 Adaptation projects, including a SCCF project in Tanzania (ID2832), often use participatory vulnerability

32 assessment methods that incorporate local community experiences into the design of the adaptation activity. While 33 effectiveness of these approaches will only be demonstrated over time, there is promising evidence of intermediate

34 achievements towards project objectives (SCCF evaluation, 2011). However, vulnerability assessment at the

35 national level, carried out as a basis for the development of national adaptation plans and strategies, has not always

36 been conducted in a participatory fashion – for example, one study found that out of eight countries analysed, only

37 three (Uganda, Ghana and Tanzania) had conducted participatory vulnerability assessment (Madzwamuse, 2010).

38 39 While highest exposure and risk do often correlate with vulnerable ecosystems, socially marginalized groups and 40 areas with at-risk infrastructure, Moench (2011) cautions that when impacts are felt, those who are actually most

41 vulnerable may be in unexpected segments of the population, and calls for vulnerability analysis to be considerably 42 strengthened.

43

44 Vulnerability mapping can be used to pinpoint hotspots with nutritional problems to aid in adaptation planning in the 45 health sector. A study in Sub-Saharan Africa attempted to pinpoint hotspots of undernutrition using a spatial

46 resolution of 30 arc-minutes and investigating anthropometric data on weight and length of individuals. The impact

47 of climate change on production of six major crops (cassava, maize, wheat, sorghum, rice and millet) was analyzed

48 with a GIS-based Environmental Policy Integrated Climate (GEPIC) model with the same spatial resolution. Future

- 49 hotspots of hunger were projected in the context of the anticipated climate, social, economic, and bio-physical
- 50 changes. The study concluded that in the near future, regions located in Ethiopia, Uganda, Rwanda and Burundi,
- 51 southwestern Niger, and Madagascar are likely to remain hotspots of food insecurity, while regions located in
- 52 Tanzania, Mozambique and the Democratic Republic of Congo might face more serious undernutrition. Some
- 53 regions in northern and southwestern Nigeria, Sudan and Angola with a currently high number of people with
- 54 undernutrition might be able to improve their food security situation mainly through increasing purchasing power

1

2

3

4 5

6 7 8

9

11

15

17

(Lui et al., 2008). Mapping has also been useful in meningitis (Cuevas, 2007). Mapping of local factors associated with vulnerability to climate can guide allocation of interventions to reduce exposures and/or impacts (see Chapter 11).

[Insert figure on hotspots of undernutrition and food insecurity]

22.4.3.2.3. Disaster risk reduction through resilience-building activities

10 Resilience building activities and conceptual link with 3 kinds of adaptation activity, and with natural disasters; Xref SREX

12 Links between strengthening food security and household resilience through community level initiatives and delivery

13 of environmental conservation, asset creation and infrastructure development objectives and co-benefits 14

16 22.4.3.2.4. Role of DRR and indigenous knowledge in building resilience

18 For centuries, traditional and indigenous peoples around the world have adapted their livelihoods to a wide variety 19 of disturbances caused by environmental variability and change, in order to survive, and there is a wide range of 20 case studies documenting these efforts (Macchi et al., 2008). Initiatives in Kenya, South Africa, Swaziland and 21 Tanzania have also sought to deploy local and traditional knowledge for the purposes of disaster preparedness and 22 risk management (Galloway Mclean, 2010; Mwaura, 2008). 23

24 In a case study covering three South African provinces (Limpopo, North West and KwaZulu Natal) Thomas et al. 25 (2007) found a range of specific coping and adaptation strategies employed by farmers to respond to climate shifts.

26 For example, in response to perceived seasonal changes in moisture, farmers increased the planting distance of some

27 crops, planted short-maturing varieties of maize and build stone bunds to reduce soil erosion, which was perceived

28 to have increased in the last five years linked directly to changes in weather patterns (i.e. more intense and earlier

29 rainfall events). In another study conducted by Akullo and Kanzikwera (2007), the authors show how farmers in

30 Uganda adapt to the negative impacts of natural disasters by applying appropriate agricultural technology and

31 methods, such as selecting crop varieties resistant to droughts and flooding, as well as managing natural resources

32 and using ecosystems sustainably. In coastal Kenya, many farmers are going back to using traditional maize

33 varieties as they are hardy and better able to cope with unpredictable weather conditions and local pests. In addition,

34 they grow different varieties together to reduce the risk of crop loss and ensure some varieties survive even if crops 35 fail completely in some parts of the community area (IIED 2011a).

36

37 The challenges associated with the current risk reduction strategies call for improved user-friendliness of, and

38 accessibility to, early warning information to promote timely and informed actions by disaster risk management

39 decision-makers and practitioners at different levels; the need for enhanced understanding of locally available

40 resources, including community embedded knowledge and technologies, and their roles in systematic disaster risk

41 management processes; integrating social protection measures with disaster risk reduction and climate change

42 adaptation; and creating a platform where countries can share their lessons learned. Future analysis can examine the

43 importance and uptake of such mechanisms in other parts of Africa.

46 Livelihood recovery actions - "more difficult for women, who have no savings, since they spend all their income on 47 their children's food, health and education, and who usually find it hard to access formal credit, since they have no 48 assets to serve as security in order to obtain a loan (whereas men may have land or livestock)." (Romero Gonzalez

49 et al, 2011) study on woman farmers in Burkina Faso)

Child-centred DRR and DRM; AusAid-financed Somaliland pastoralist project (Save the Children) - component on 50

51 risk reduction and resilience building added in response to chronic and complex emergency situation

52

44

⁴⁵ Still to include:

1 22.4.3.3. Adaptation as a Participatory Learning Process 2 3 Participation and multi-stakeholder dialogue/processes; experiential learning; towards social and behavioural 4 change; innovation 5 Learning throughout the adaptation process ... ways of sharing experiences between communities; horizontal and 6 vertical 7 *Transdisciplinary approach (e.g. Evans 2010 for urban)* 8 9 A number of approaches to adaptation currently being explored in Africa emphasise the importance of iterative and experiential learning for a flexible adaptation planning and management process, usually through an enabling 10 11 participatory approach (Suarez et al, 2008; ...; Koelle et al, date;). The Climate Change Adaptation in Africa 12 programme's 46 projects highlight the utility of participatory action research for managing uncertainty in adaptation 13 responses (Ziervogel and Opere, 2010; CCAA, 2011). Plummer (2012) points out the potential for adaptive co-14 management, understood as "a process by which institutional arrangements and ecological knowledge are tested and 15 revised in a dynamic, on-going, self-organized process of learning-by-doing" (Folke et al., 2002: 20), to develop capacity for climate change adaptation. Some experience is being gained on the strategic adaptive management 16 17 (SAM) approach in protected areas of river systems, with implications for adaptation, for example, with respect to 18 aquatic protected areas in South Africa (Kingsford et al, 2011). 19 20 Based on work in Ghana, Tschakert and Dietrich (2010) propose creating learning spaces for iterative learning-by-21 doing to promote anticipatory adaptation, drawing together learning and principles from both resilience thinking and 22 action research/learning from a dynamic systems perspective. They put forward a methodological framework for 23 iterative learning processes and practical adaptive decision making, to support adaptation in contexts of high poverty 24 and complex vulnerability, as found in Africa. 25 26 Both of these studies emphasise the desirability of seeing adaptation as a learning process, which enables people to 27 adopt a proactive or anticipatory stance, and to build their capacity to prepare for surprises, as opposed to "learning 28 by shock" (Tschakert and Dietrich, 2010:page). They do, however, note several caveats and constraints. Plummer (2012) cautions that employing adaptive co-management as a strategy for climate change adaptation has inherent 29 30 difficulties as "it is neither a set prescription nor a governance panacea", but does provide a means to develop 31 capacity to deal with change, and support governance for adaptation. Tschakert and Dietrich (2010) highlight the 32 time and resources required from both local actors and external facilitators, as well as the need to develop more 33 creative learning tools for encouraging adaptation processes, particularly for countries where climate impacts with 34 high levels of uncertainty are likely to have serious negative effects on existing complex vulnerabilities. 35 36 *Concerning the integration of participatory scenario development with other research tools, Bizikova et al (2010)* 37 find that in the interests of balance between participation levels, qualitative methods, data collection and applying 38 models for relevant outcomes, project goals and objectives should be clear. 39 Creating safe/enabling spaces - for civic engagement, multi-stakeholder processes, experiential learning, child-40 centred adaptation; Tompkin and Adger (2003) - expand spaces of engagement for enhancing both social and 41 ecological resilience. 42 Creating such space for 'civic engagement' is limited by human resources, financial, and political constraints 43 (Madzwamuse, 2010). 44 Characteristics of local organizations that enable experimentation and learning for adaptation (Rodima-Taylor, 45 2012). 46 There is increasing emphasis on the importance of innovation for successful adaptation in both rural and urban 47 48 contexts, relating to interventions that employ innovative methods, as well as the innovation role of institutions (Tschakert and Dietrich, 2010; Scheffran et al, 2011; Dodman and Carmin, 2011). Adaptation projects are using 49 innovative methods to overcome the lack of relevant data, particularly local climatic data and analysis capability 50 51 (Tschakert and Dietrich, 2010; GEF Evaluation Office, 2011). Using a conceptual framework that links social 52 capital and networks, human capability and sustainable livelihoods, social resilience and co-development, Scheffran et al (2011) show the role of institutional innovation triggered by migration in response to climate threats in the

- et al (2011) show the role of institutional innovation triggered by migration in response to climate threats in the
 Western Sahel. They view communities and migrants as active social agents, with migrant social organizations
 - Do Not Cite, Quote, or Distribute

1 initiating innovations across regions by transferring technology and knowledge, as well as remittances and

2 resources. They postulate that these processes could enhance the creativity and flexibility of communities in the

process of addressing climate risk. Child-centred approaches to adaptation have been shown to deliver creative
 adaptation solutions advocating for change in households and communities (Tanner refs; Save the Children Horn of

5 Africa project; Unicef refs).

Box on participatory investigation into community responses to urban flooding in Mathare Valley Slums, Nairobi, Kenya (Thorn, University of Oxford)

11 22.4.3.4. Knowledge Development and Sharing

22.4.3.4.1. Climate data, observation, monitoring and prediction

Key problems regarding how science can inform decision making and policy are how best to match scientific information, for example about uncertainty of change, with decision needs, how to tailor information to different constituencies, what criteria to use to assess whether or not information is legitimate to influence policy and decision making or how to support scientists to provide information in such a way that it is accessible by practitioners (Vogel et al., 2007; Hirsch Hadorn et al., 2008).

21 Because adaptation in most African contexts is autonomous and rather an individual than a government decision,

22 supporting adaptive capacity and decision-making in view of choosing specific adaptation actions needs to be

23 informed by farmer's perceptions and be supported by the right information (Ziervogel et al., 2008; Bryan et al.,

- 2009; Godfrey et al., 2010). Use of climate information can, if accurate and relevant to the scale where decisions are
 made, increase adaptive capacity while poor forecast information can be harmful (Ziervogel et al., 2005; Vogel &
 O'Brien, 2006).
- 27

6 7

8

9 10

12 13

14

20

In addition to the inadequacy of climate information in Africa, Ziervogel & Zermoglio (2009) identify three main problems related to the lacking contextualisation of climate change information with special reference to Africa's agricultural sector: Firstly, climate change impacts are considered in isolation from the broader development context (declining yields are considered a result of changing rainfall patterns but not of overall degradation of the natural resource base (Ifejika Speranza, 2010)); secondly, the vulnerability context is not understood; and thirdly, climate change adaptation efforts often fail to contextualize climate change risks within the set of other climate information,

34 including historical data, real-time data and traditional knowledge, all of which are currently used in decision-

- 35 making at multiple levels.
- 36

There is increasing interest in and growing information on the potential of local and traditional knowledge for informing climate risk management in Africa, particularly at the community scale, where there may be limited access to, quality of, or ability to use scientific information. Across the continent, people use environmental observations to forecast weather and climate events and their agricultural and livelihood impacts, and growing literature demonstrates the relevance of local observations (or perceptions) of weather and climate, including rainfall, temperature, wind, and seasonal shifts, to climate change adaptation in Africa (Jennings and Magrath,

- 43 2009).
- 44 45

46

47

48

49

A significant amount of literature has been devoted to mapping local indicators of seasonable variability and change through zoological, botanical, climatic and other indicators across Africa (Orlove et al. 2009; Newsham and Thomas, 2011; West et al, 2008; Ziervogel and Opere, 2010). Indicators are typically used to predict the onset of rainfall or the outcome of the rainy season. In some cases, local indicators are perceived to have become less reliable as a result of socio-cultural, environmental, and climate changes (Hitchcock 2009; Jennings and Magrath 2009), but

- 50 it is clear that they continue to play an important part in many areas (Orlove *et al.*, 2010). A key question is the
- 51 extent to which local observations correspond to scientific records, with some literature pointing to strong agreement
- 52 (West *et al.* 2008 in Burkina Faso) while other studies find weaker correlation (Rao et al. 2011; Osbahr *et al.*, 2011).

1 Building on the tendency of local and traditional knowledge systems to incorporate other ways of knowing,

2 including scientific information and introduced technologies, recent efforts have been made to combine lessons from

3 local and traditional knowledge systems with Western science. In Kenya and Tanzania, this integration has resulted

4 in greater perceived reliability and uptake of scientific forecasts (Guthiga and Newsham, 2011; IDRC, 2010;

5 Ziervogel and Opere, 2010). Such efforts have also allowed contextualizing scientific data in particular settings

6 (West et al. 2008, Roncoli et al. 2009) as well as complementing scientific records with information on more locally 7 relevant parameters.

8

9 The extent to which the strategy of providing climate information to farmers in the form of daily and seasonal 10 forecasts, to increase the ability of farmers to take informed decisions on how to manage their crops was tested in

11 Uganda and Ghana using a gender lens (CCAFS and FAO ref). Add findings

12

A key contribution of local knowledge in responding to a changing climate is in insights into <u>how decisions are</u> <u>made</u>. Ifejika Speranza *et al.* (2010) emphasise the importance of understanding how local knowledge forms the "knowledge frame" through which scientific forecasts are interpreted (Roncoli *et al.* 2009; Ifejika Speranza *et al.*, 2010). In a case from North-Central Namibia, Newsham and Thomas (2011) suggest that there are opportunities to strengthen adaptive capacity through processes where knowledge is exchanged and "co-produced" between farmers and agricultural extension workers. However, careful attention is needed to facilitate processes that enable such co-

19 production.

20 21

22 22.4.3.4.2. Research 23

24 Research – or the social contract between science and society (Vogel et al., 2008) - has a key role to play in 25 providing information, that allows people at local to national levels to make informed decisions based on an 26 understanding of likely future changes, their complexity and interactions with other changes, while minimising the 27 risk of mal-adaptation (Frankhause & Tol, 1997; Ziervogel et al., 2008; Arendse & Crane, 2010). The importance of 28 an ongoing and regularly updated discussion between scientific and policy arenas has been highlighted (Dodman 29 and Carmin, 2011). Research information that supports adaptive capacity includes seasonal climate forecasting, impacts of climate change, and adaptation options and how to assess them. While there is significant activity in 30 31 research institutions in Africa on adaptation, a number of constraints have been identified. A study conducted in 32 eight countries found that much African research capacity is spent on foreign-led research which responds to 33 external research interests and may not relate to national knowledge gaps on climate change (Madzwamuse, 2010). 34 African research does not always enjoy the policy uptake or global recognition that it merits, partly because it is 35 often not published in peer-reviewed literature (Denton et al, 2011).

36

37 Strengthening agricultural research: Irrespective of climate change, tertiary agricultural education and training in 38 Africa is substantially under-resourced with respect to the challenge of sustainably increasing food production to 39 meet increasing demand. The declining trend in public investment in agricultural science and technology, observed 40 throughout Africa in recent decades, has begun to turn around in a few countries, where governments are actively 41 investing in agricultural science and technology, and through the formation of agricultural education and research 42 networks such as Regional Universities Forum for Capacity Building in Agriculture (RUFORUM) and the African 43 Network for Agriculture, Agroforestry, and Natural Resources Education (ANAFE) (Beintema and Stads, 2010; 44 Okyere and von Braun, 2009). Innovations in agricultural education and training that promote trans-disciplinary 45 investigations, forge linkages between students, educators and farmers, allow for multidirectional flows of 46 knowledge, and increase awareness of links between research and policy (Spielman et al., 2008) can provide a 47 foundation for learning that is adaptation focused. Such efforts help to build skills for conducting participatory 48 action research for adaptation that depend on integrating diverse knowledge streams (Bongkoungou et al., 2010; 49 Hounkponou et al., 2010), and for understanding complex issues, such as how interlocking climatic and non-climatic

50 stressors shape vulnerability and affect adaptive capacity (Laube et al., 2012; Tschakert, 2007; Ziervogel et al.,

51 2006). Areas for research specifically identified in the context of climate change include strengthening capacity for

52 surveillance, diagnosis, and early detection of agricultural pests and diseases in order to respond to new and

emerging threats (Barba et al., 2010; Smith et al., 2008) research gaps. Such efforts both build response capabilities

1 for new threats and provide a basis for better managing existing problems, thus providing a strong development-2 adaptation synergy. 3 3rd Africa Environment Outlook – 3 chapters on climate change and policy options, supported by CCAA 4 5 6 7 Local and traditional knowledge and climate change adaptation in Africa 22.4.3.4.3. 8 Studies published since the IPCC 4th Assessment Report show how local knowledge continues to play an important 9 role in adaptation to climate variability and change in Africa (Nyong et al., 2007; Osbahr et al., 2007; Ifejika 10 11 Speranza et al., 2010; Goulden et al., 2009). The Institute of Advanced Studies at the UN University recently 12 identified more than 400 examples of indigenous peoples' roles in climate change monitoring, adaptation and 13 mitigation (McLean 2010). 14 15 Responses are determined by the broader risk environment people live in, and mediated by the social, economic and 16 policy context. Local knowledge informing practice reflects a mix of planning and improvisation, referred to as 17 processes of "performance" (Richards 1993) and "planning" (Batterbury, 1996; Crane, 2010). 18 19 There are concerns about the future adequacy of local knowledge to respond to climate impacts amidst other social, economic, and environmental changes. One concern is the decline in intergenerational transmission as elders who 20 held and used local knowledge are dying out and their authority is being undermined by social transformations 21 22 associated with a globalised world (e.g. Ifejika Speranza et al., 2010). 23 24 Another concern is that knowledge-based practices which worked well under one climate regime may not do so 25 under new and unfamiliar climate patterns (Berkes, 2009). Based on analysis of the responses to the Sahel droughts 26 during the 1970s and 80s, Mortimore (2010) argues that local knowledge systems are more dynamic and robust than 27 what is often acknowledged. As pointed out by Nyong et al. (2007), the climate shifts that Sahel underwent during 28 the 1970s and 1980s exceed those predicted for the future. 29 30 31 22.4.3.4.4. Rights and cultural concerns 32 33 The ethical and political dimensions of engaging with local and traditional knowledge on climate change adaptation are an important but under-examined issue, especially in Africa. While the rights of indigenous peoples to 34 35 participate actively and meaningfully in global processes that affect their livelihoods and culture are enshrined in the 36 UN Declaration on the Rights of Indigenous Peoples (UN General Assembly, 2007), indigenous voices continue to 37 be largely absent or marginalized from UNFCCC and IPCC deliberations (Green and Raygorodetsky, 2010; Ford et al., 2011; Salick and Ross, 2009; Macchi et al., 2008). While the concept of indigeneity is debated in Africa, the 38 39 claims for active participation of marginalised groups in global climate deliberations described above are significant 40 for a wide range of communities in Africa. 41 42 Beyond participation and recognition within these processes, however, the undervaluing of local and traditional knowledge in relation to Western scientific knowledge further marginalises the potentially valuable contributions 43 44 that indigenous peoples can make to the broader discourse on climate change mitigation and adaptation (Green and 45 Raygorodetsky, 2010). It also threatens the sustainability of this knowledge as younger generations are in turn 46 educated into accepting the primacy of Western scientific knowledge over local ways of knowing (Ifejika Speranza 47 et al., 2010). 48 49 In sum, recent literature has confirmed the role of local and traditional knowledge in shaping perceptions of and responses to climatic variability and change in Africa. There is an expanding mapping of how local indicators 50 51 intersect with Western scientific models and increasing attempts to forge dialogue between them. There is also 52 increased recognition of importance of this knowledge to resilience and adaptive capacity in Africa. 53 Notwithstanding this utility, many argue that local knowledge should not be reduced to a technical input for 54 adaptation planning processes and science frameworks (Berkes, 2002; Harvey, 2009; Kronik and Verner, 2009).

Consideration must be given to the close link between this knowledge on the one hand and cultural systems and

power relations on the other. This awareness must guide strategies to engage with local and traditional knowledge in
 ways that a) recognize and affirm the cultural meanings that infuse it and b) support and protect the rights and
 claims of vulnerable and marginalized groups.

1

22.4.3.4.5. Knowledge sharing

9 To be developed

10 *Knowledge sharing networks e.g. AfricaAdapt*

11 *Of critical importance for learning by doing, has received insufficient attention*

12 *Little exchange of experiences and lessons takes place where networks of local NGOs are active on adaptation*

13 *initiatives (Madzwamuse, 2010).*

While there is emphasis on knowledge management in adaptation interventions, many opportunities for learning and sharing experiences are not being optimized, and more comprehensive and proactive systems for knowledge sharing are needed (GEF Evaluation Office, 2011).

18 19

14

20 *22.4.3.5. Communication, Education, and Training* 21

- 22 To be developed
- 23 Important for raising awareness, empowerment, behavioural change
- 24 Innovative ways being used to understand and communicate photo stories, oral history videos, drama, radio,
- television, festivals, involvement of youth, use of participatory video in communicating CBA within and between
 communities, and influencing policy decisions
- Not enough awareness. Strategies being used include children as change agents. Importance of awareness leading
 to behavioural change
- 29 Training usually a component in most adaptation interventions, sometimes gender sensitive, youth too
- 30 Education e.g. UNICEF in Nigeria; peer-to-peer education
- 31 Need to optimize lessons learning and knowledge sharing knowledge management systems (link with M&E),

32 networks of CBA groups and practitioners, research networks, government to government at different levels etc

33 *"effective flows of information through appropriate dissemination channels"* (Zhu et al, 2011) Huq, 2011

35 Understanding of climate change, its manifestation, its impacts, physical and social aspects of adaptation and the

36 perception of climate change and adaptation options by various stakeholders in most African contexts is currently

37 limited to a few experts and decision-makers (Belay Simane et al., 2012). Better evidence-based communication

38 processes are required that will enhance awareness of climate change and available responses, for both policy

39 makers and those involved in community level development. That requires that multiple users and producers of both

- 40 scientific and local knowledge, including civil society and the private sector, are brought together in a
- 41 transdisciplinary process (Hirsch Hadorn et al, 2008) to achieve a better understanding of the dimensions of the

42 problem, including the multiple causes that lead to it, as well as the political context in which interventions towards

- 43 reducing vulnerability and enhancing adaptive capacity is embedded (Vogel et al., 2007; 2008).
- 44

34

- 45 Communicating the role of social protection and resilient livelihoods in CBA Save the Children; children as
- 46 communicators and advocates for behavioural and policy change on DRR and CCA (IDS ref)
- 47 Enhancing political support for adaptation through methods that convey scientific evidence in targeted ways (....;
- 48 *Dodman and Carmin, 2011; ...).*

49 What is the status quo with respect to awareness of climate change impacts and adaptation in Africa? And to what

50 *extent is civil society lobbying and advocating for enhanced response?*

51

52 Concerning the impact of radio, cinema and vernacular publications in enhancing community based adaptation to

climate change in Malawi, Chikapa (2012) finds such tools to be critically important in influencing the efforts of

54 communities to mitigate climate change impacts and for long-term enhancement of rural development.

Public education using video and participation approaches have been shown to be useful tools to provide information and knowledge on community-level adaptation initiatives in Malawi and Mozambique, for example on health risk management, in a form that is accessible and useful to local decision-makers (Suarez et al., 2008).

5 6 7

8

1 2

3

4

22.4.3.6. Ecosystem Services, Biodiversity, and Natural Resource Management

9 There has been an increasing focus over the past few years on how Africa's longstanding experiences with natural 10 resource management and utilization of biodiversity may be harnessed for adaptation responses, with some evidence 11 that the conservation and sustainable use of natural resources can be an effective adaptation measure (refs). The 12 relevant experiences include coastal and inland afforestation, rangeland regeneration, catchment rehabilitation, 13 community forestry and other forms of community-based natural resource management. The evolving field of 14 ecosystem-based adaptation is discussed in the Emerging Issues section of this chapter.

15

16 There is growing recognition that intact ecosystem services and biodiversity are critical components for successful 17 human adaptation to climate change that may be more effective and incur lower costs than 'hard' or engineered 18 solutions (Abramovitz et al. 2002; ...: Petersen and Holness, 2011; UNDP/UNEP Poverty-Environment Initiative. 19 2011a; IFRI, ...; ...). This understanding provides a compelling reason for linking biodiversity, developmental and 20 social goals. Responding to climate change provides an opportunity to enhance awareness that maintaining

21 ecosystem functioning underpins human survival and development in the most fundamental way. This is of

22 particularly immediate significance in Africa, with its "dynamic and complex linkages and feedbacks between 23 human vulnerability and ecosystem vulnerability" (Shackleton and Shackleton, 2011).

24

25 Africa's long tradition of community-based natural resource management (CBNRM) was not specifically 26 implemented as a climate change adaptation response in the past, but embodies an approach that can form – and 27 arguably already is forming - part of local adaptation strategies, through placing greater responsibility on local 28 stakeholder institutions, which are then enabled to respond more flexibly to changing climatic conditions. Past 29 experience highlights the possibility inherent in CBNRM for improving links between ecosystem services and 30 poverty reduction (Shackleton et al, 2010), which will be an important component of sustainable adaptation approaches.

31 32

33 Add IFRI data for African countries showing community forestry approaches can significantly enhance adaptive 34 *capacity and resilience of forest communities* 35

36 Natural resource management practices that address desertification can also serve as adaptation measures for climate 37 change by improving the resilience of ecosystems and people to long-term changes in climate. Two dual-benefit practices that have become widespread in Africa are natural regeneration of local trees and water harvesting. 38

39

40 Natural regeneration, or the traditional selection and protection by farmers and herders of small trees to maturity has

41 in the Sahel, perhaps for centuries, produced extensive parks of Acacia albida (winter thorn) in Senegal (Lericollais,

42 1989), Adansonia digitata (baobab) in West and Southern Africa (Sanchez et al., 2011), and Butyrospermum parkii

(Shea butter) in Burkina Faso (Gijsbers et al., 1994). Recent natural regeneration efforts have increased tree density 43

and species richness at locations in Burkina Faso (Ræbild et al., in press) and Niger (Larwanou and Saadou, 2011), 44

45 though adoption and success is somewhat dependent on soil type (Haglund et al., 2011; Larwanou and Saadou,

46 2011). Certain fire-dependent Sudanian tree species require the heat and smoke of fire for natural regeneration

- 47 (Dayamba et al., 2008).
- 48

49 Water harvesting practices⁴ have increased soil organic matter, improved soil structure, and increased agricultural

50 yields at sites in Burkina Faso, Mali, Niger, and elsewhere (Fatondji et al., 2009; Vohland and Barry, 2009;

- 51 Larwanou and Saadou, 2011). In one area of Burkina Faso, 60% of farmers use these water harvesting techniques
- 52 (Barbier et al., 2009). Although these and other practices serve as adaptations to climate change, revenue generation
- 53 and other concerns outweigh climate change as a motivating factor in their adoption in individual villages in Burkina
- 54 Faso (Nielsen and Reenberg, 2010) and Senegal (Mertz et al., 2009).

[FOOTNOTE 4: Water harvesting refers to a collection of traditional practices in which farmers use small planting
 pits, half-moon berms, rock bunds along contours, and other structures to capture runoff from episodic rain events
 (Kandji et al., 2006).]

6 One potential measure to address desertification and adapt to climate change is the destocking of livestock during 7 drought periods. The lack of individual incentives to destock (Hein *et al.*, 2009), however, and other cultural barriers 8 to this and other climate change adaptation measures for livestock herders inhibit their widespread adoption in the 9 Sahel (Nielsen and Reenberg, 2010).

10

1

5

There is growing differentiation in the literature, particularly in the field of integrated water resources management, between 'hard path' and 'soft path' approaches to adaptation (Sovacool, 2011; Kundzewicz, 2011), with 'soft path' approaches sometimes equated with 'low regrets' approaches to adaptation (Kundzewicz, 2011; ...). For example,

conventional 'hard path' flood control may be based on embankments (levees) and dams, while the 'soft path' of

15 flood risk management aims to understand, adapt to and work with the forces of nature (International Rivers 16 Network, 2007).

16 1 17

18 Concerning flood risk management, there has been additional experience in Africa on climate change adaptation

based on the protection of natural infrastructure such as forests in watersheds and on floodplains, more efficient

20 resource use, better power and water sector planning, and decentralized technologies such as rainwater harvesting,

and power generation from geothermal, wind, solar, and sustainable biomass sources, as well as small and

unconventional hydropower technologies (e.g. kinetic "free-flow" turbines, wave and tidal power). *Check latter, and add examples – Nigeria AAP for SHP.*

24

Some argue, on the one hand, that the performance and safety of dams and other "hard" river infrastructure such as
flood-control embankments will be seriously compromised by the intensification of the hydrological cycle
(International Rivers Network, 2007; ...). Furthermore, the inflexibility of hard flood control is felt to be a major
weakness not only due to climate change, but also because urbanisation, other land-use changes and natural
geomorphological processes result in changed timing and size of floods (IRN, 2007; ...).

30 Section incomplete

31 4 SCCF projects on coping with drought and CC: Ethiopia, Kenya, Zimbabwe and Mozambique

32 SCCF: Reducing Disaster Risks from Wildfire Hazards in South Africa (ID 3934

33 Discuss these showing how they combine multiple components of NRM

34 35

36

37

40 41

43

45

49

22.4.3.7. Technological and Infrastructural Adaptation Options

This section to be largely composed from relevant text on adaptation in the freshwater, agriculture, urban, health
 and coastal sections of this chapter

42 22.4.3.7.1. Technologies for adaptation

44 To be developed from sectoral adaptation text

Technological and infrastructural adaptation options are being used in agricultural and water management responses,
 and for climate-proofing infrastructure, for instance construction of submersible roads, raising homesteads,
 retrofitting or designing buildings, and building sea and flood defences.

50 Based on an extensive literature review, Zhu et al (2011) identify 22 technologies for adaptation in the agricultural

sector, grouped under sustainable water use and management, soil management, sustainable crop management,

52 sustainable livestock management, and sustainable farming systems. (Two further groupings are planning for

53 climate change and variability, and capacity building and stakeholder organisation.)

1 Much can be learned from the body of literature on adoption of new technologies in agriculture with regards to 2 which assets and factors are crucial for supporting adaptive capacity: household characteristics (age, household size, 3 education, health), farm characteristics (size and land fragmentation), physical characteristics (agro-climatic 4 conditions, topography, soils, water), and economic and institutional factors (markets, infrastructure, land tenure 5 regime, labour and financial markets, extension) (Doss, 2003; Spielman, 2005; Maddison, 2006; Knowler & 6 Bradshaw, 2007). With regards to how assets relate to the propensity to adapt to climate change no major 7 differences to the findings from research on technology adoption are to be expected, and assets that enhance 8 adaptive capacity to climate change are related to human assets (household size, education, health, knowledge, 9 skills, farming practices, perception of natural resources, and access to extension), wealth (physical and financial 10 assets and access to credit), institutions (availability of off-farm activities, property rights, markets) and climatic 11 conditions, both averages and extremes (Gbetibou, 2009). 12 13 Conservation agriculture: Conservation agriculture has good potential to both bolster food production and enable 14 better management of climate risks (Kassam et al., 2012; Syampungani et al., 2010; Thierfelder and Wall, 2010; Thomas, 2008; Verschot et al., 2007). Such practices, which include conservation/zero tillage, soil incorporation of 15 16 crops residues and green manures, building of stone bunds, agroforestry, and afforestation/reforestation of 17 croplands, reduce runoff and protect soils from erosion, increase rainwater capture and soil water holding capacity, 18 replenish soil fertility, and increase carbon storage in agricultural landscapes. 19 20 Expansion of irrigation in SubSaharan Africa holds significant potential for spurring growth in the agricultural 21 sector while also better managing water deficiency risks associated with climate change (Dillon, 2011; You et al., 22 2011). Suitable approaches to expand irrigation in Africa, such as use of low-pressure drip irrigation technologies, 23 are becoming more widely available in SubSaharan Africa and can help foster diversification towards irrigated high-24 value horticultural crops (Karlberg et al., 2007; Woltering et al., 2011). Construction of small reservoirs also provide

opportunities for diversification to high value crops, in addition to providing for livestock watering, and as a source
 for supplemental irrigation of field crops to bridge dry spells (Biazin et al., 2011; Oweis and Hachum, 2006). Efforts

to manage agricultural water for adapting to increased drought risk and changes in rainfall patterns requires a

broader strategic approach that encompasses overall water use efficiency for both rainfed and irrigated production (Weißet al., 2009), embeds irrigation expansion efforts within a larger rural development context that includes

- (Weiβet al., 2009), embeds irrigation expansion efforts within a larger rural development context that includes
 increased access to agricultural inputs and markets (Burney and Naylor, 2012; You et al., 2011), and that involves
- an integrated suite of options, (e.g. plant breeding and improved pest and disease and soil fertility management, and in-situ rainwater harvesting) to increase water productivity (Biazin et al., 2011; Passioura, 2006 this is an old

reference check). Embedding irrigation expansion within systems-level planning that considers the multi-stressor
 context into which irrigation expansion is occurring can help to ensure that efforts to promote irrigation can be
 sustained and do not instead generate a new set of hurdles for producers or engender conflict (Burney and Naylor,

36 2012; Laube et al., 2012; van de Giesen et al., 2010; Ziervogel et al., 2006).

37 38 39

_____ START BOX 22-2 HERE _____

40 Box 22-2: Conservation Agriculture Successes in Africa

41

42 Recent success stories from smallholder systems in Africa illustrate the potential for transforming degraded 43 agricultural landscapes into more productive and sustainable systems that are also resilient to climate risks. The 44 integration of trees into annual cropping systems has been a critical element of this transformation. The presence of 45 trees in crop lands reduces exposure of crops to wind and heavy rainfall, enhances moisture retention and rainwater 46 capture, increases yields of grain crops, and provides for production of fruits, animal fodder and fuelwood from trees 47 that expand livelihood options. For example in Zambia and Malawi, an integrated strategy for replenishing soil 48 fertility on degraded lands, which combines planting of nitrogen-fixing Faidherbia trees with small doses of mineral 49 fertilizers, has consistently more than doubled yields of maize leading to increased food security and greater income 50 generation (Garrity et al., 2010). In southern Niger, farmer managed natural regeneration of Faidherbia albida and other field trees, which began in earnest in the late 1980s, has led to large-scale increase in tree cover across 4.8 51 52 million ha (Reij et al., 2009; Sendzimir et al., 2011). Devolvement of tree ownership from the state to the farmer was 53 an important catalyst for stimulating farmer managed natural regeneration, which has subsequently spread through

1 community-based efforts that include partnerships through farmers and NGOs. Adoption of these appropriate land 2 management 3

END BOX 22-2 HERE

5 6 Most of the continent's irrigated agriculture takes place in Northern Africa, where water resources for agriculture 7 will experience increasing pressures from degradation of the resource base, climate change and competition from 8 non-agricultural uses. The profound pressures facing the region's water supplies may prompt a need to shift policy 9 from increasing water supply to better managing water demand (Sowers et al., 2011) and from maximizing land productivity for agriculture to that of maximizing water productivity (Thomas, 2008). Agriculture remains the 10 11 predominant use of water, accounting for more than 75% of water withdrawals in Algeria, Morocco, Egypt, and 12 Libya (AQUASTAT, 2012), and agriculture remains a key economic sector and source of employment in these 13 countries. With rainfed agriculture sensitive to changes in the seasonality, distribution and intensity of rainfall, and increases in aridity, there is an increasing tendency for farmers to use groundwater to better control irrigation, often 14 15 without effective government control, placing more stress on aquifers (Chenini et al., 2008; Tekken et al., 2009; 16 Mougou et al., 2011; Sowers et al., 2011). Moreover, risks of salinization of agricultural lands are increasing with 17 greater reliance on degraded irrigation water sources, such as where saltwater intrusion of aquifers has occurred due to over-extraction of groundwater (Sowers et al., 2011). 18

19

4

20 As population and non-agricultural demand for water increases in Northern Africa, agriculture will need to reduce 21 its dominant consumptive use of water through adaptation in irrigation systems (Rochdane et al., 2012; Iglesias et 22 al., 2010; Hanafi et al., 2011). Investments to upgrade and modernize irrigation and drainage networks would help to 23 stem the significant loss of irrigation water that occurs in poorly maintained systems (Sowers et al., 2011; World 24 Bank, 2006 The reference is quite old and check if it is the good name for the author). Governments in the region 25 have begun to incentivize adoption of water demand management technologies, in particular drip irrigation. Water 26 pricing can encourage water efficiency, but if not managed carefully could have negative implications for those 27 without the capacity to shift to more efficient irrigation regimes (Frija et al., 2011; Chebil et al., 2010). The diversity 28 of agricultural and irrigation regimes employed by farmers are thought to reduce the potential effectiveness of 29 centralized approaches to groundwater management, and there have been initial experiments in and analyses of more 30 flexible strategies, including those based on participatory dialogue (Kuper et al., 2009; Bekkar et al., 2009; Errahj et 31 al., 2009; Batt and Merkley, 2009; Faysse et al., 2010).

32

33 In addition to improving irrigation systems, importing food crops and the 'virtual water' embedded in their

34 production may become an increasingly attractive option for addressing Northern Africa's water supply problem 35 (Chapagain and Hoekstra, 2008; El-Sadek, 2010; Zeitoun et al., 2010). Some estimates of current virtual water

36 imports for Egypt are as high as 300 BCM per year, chiefly in terms of soy and wheat (Zeitoun et al., 2010), while

37

other estimates for Egypt give more conservative values of 10.9 BCM (what is the meaning this is an acronym) per year, but calculate a net deficit in virtual water trade across North Africa of 45 BCM due to agricultural exports 38

39 (Chapagain and Hoekstra, 2008). There are high political and economic costs associated with increased water

40 dependency resulting from virtual water trades (El-Sadek 2010), particularly in light of recent price volatility for

- 41 globally traded agricultural commodities.
- 42

43 Using a case study of drought-tolerant maize technology in Nigeria, Tambo and Abdoulaye (2012) show that more 44 support is needed for adoption and investment by smallholder farmers, notwithstanding the appropriateness and 45 value of the technology under conditions of climate change. Overcoming adoption constraints will necessitate 46 improving timely access to information about climate change and to the available adaptation technology and 47 complementary inputs, as well as better access to credit for resource-poor farmers.

48

49 Plots of land worked by women smallholder farmers may produce lower yields and be more vulnerable to climate 50 change for a variety of reasons. Gender-related non-ownership of land has been shown to lead to non-investment in 51 plots in Burkina Faso, compounded by as non-employment of adaptation techniques such as *zai* pits and stone walls 52 as women may lack the physical strength, lack of access to appropriate tools which are reserved for men's plots, and 53 non-use of fertiliser which may be reserved for family plots (Romero Gonzalez et al, 2011).

2 technologies, more efficient food preservation, greater access to processing facilities, and improved transportation 3 systems that deliver products to markets more quickly (Brown et al., 2009; Codjoe and Owusu 2011; Godfray et al., 4 2010). Rough estimates place global losses of food to waste between 30 and 40 percent (Godfray et al., 2010). 5 Inadequate food storage was identified as a key concern in vulnerability and adaptation analyses carried out in 6 Nigeria and Sudan (Ziervogel et al., 2006), and Ghana (Armah et al., 2011; Codjoe and Owusu, 2011; Yaro et al., 7 2010). Low cost farm-level storage options, such as metal silos (Tefera et al., 2011), and triple-sealed plastic bags 8 (Bauoa et al., 2012) are effective for reducing post-harvest losses from pests and pathogens. Better storage would 9 also allow farmers greater flexibility in when they sell their grain, thus potentially reducing the selling of their yield at low prices after harvest and buying it back at higher prices during times of shortage (Brown et al., 2009). 10 11 Moreover, improved storage increases food safety through reducing post-harvest infection of grain by aflatoxins, 12 which is linked to human immune suppression and liver cancer (Shephard, 2008), and is a widespread threat to food 13 safety in Africa. The severity of aflatoxin infection of grain increases with drought stress and high humidity during 14 storage (Cotty and Jaime-Garcia, 2007).

Food storage: Food security can be enhanced by reducing post-harvest losses through improved storage

15 16

17

18

24

1

22.4.3.7.2. Infrastructure

19 To be developed from sectoral adaptation text

- 20 *Madagascar submersible roads (IFAD)*
- 21 Enhanced construction and infrastructural standards such as raising foundations of buildings, strengthening roads
- 22 and increasing storm water drainage capacity are steps to safeguard buildings in vulnerable locations or with

23 inadequate construction (UN-Habitat and UNEP, 2010; Mosha, 2011).

2526 22.4.3.8. Social Protection and Other Socio-Economic Responses

There has been a significant increase in attention, effort, and practice to implement effective national and local
instruments to offset the impact of natural hazards in Africa. Particularly in countries like Ethiopia, Rwanda, and
Malawi, there is a growing focus on the socio-economic aspects of risk as demonstrated via existing social

31 protection mechanisms and insurance schemes used to buffer against the impacts of disasters.

32 Social protection mechanisms are being used to buffer against the impacts of shocks and disasters by building assets

and increasing household resilience of both chronically and transiently poor people (Heltberg et al. 2009; other refs).

34 Examples of social protection systems being progressively scaled up to allow for a more predictable and established

35 system to respond to larger shocks are Ethiopia's Productive Safety Net Program (PSNP), and Rwanda's "Vision

36 2020 Umurenge Program" (VUP). The PSNP, established as a response to the frequent droughts, combines public

works employment opportunities with non-labour provisions for those who cannot work (del Ninno et al. 2009;
Morton and Mousseau 2010; Pelham et al. 2011). Initiated in 2008 in Rwanda, the VUP system of cash transfers for

public works to extremely poor households was active in the four poorest sectors in all 30 districts, with plans to

40 expand coverage year-by-year (World Bank 2011).

- 41
- 42
- 43 22.4.3.8.1. Insurance
- 44

By providing financial security against droughts, floods, tropical cyclones and other forms of weather extremes, insurance instruments present an opportunity for developing countries in their concurrent efforts to reduce poverty and adapt to climate change (Linnerooth-Bayer et al. 2010). In recent years, there have been number of new approaches and instruments in the insurance sector in Africa, including the emergence of index-based insurance contracts as opposed to traditional loss-based insurance, which pay out not with the actual loss but with a

- 50 measurable event that causes loss.
- 51
- 52

1

2 3

18

19

27

31

_____ START BOX 22-3 HERE _____

Box 22-3. Experience with Index-Based Weather Insurance in Africa

4 5 Malawi's initial experience of dealing with drought risk through index-based weather insurance directly to 6 smallholders appears positive: 892 farmers purchased the insurance in the first trial period, which was bundled with 7 a loan for groundnut production inputs (IRI 2009). In the next year, the pilot expanded, with the addition of maize, 8 taking numbers up to 1710 farmers and creating stimulated interest among banks, financiers and supply chain 9 participants such as processing and trading companies and input suppliers (IRI 2009). A pilot insurance project in 10 Ethiopia was designed to pay claims to the government based on a drought index that uses a time window between 11 observed lack of rain and actual materialization of losses (Krishnamurty 2011). This allows stakeholders to address 12 threats to food security in ways that prevent the depletion of farmers' productive assets, which reduces the future 13 demand for humanitarian aid by enabling households to produce more food during subsequent seasons 14 (Krishnamurty 2011). Another key innovation in Ethiopia is the insurance for work program which allows cash-poor 15 farmers to work for their insurance premiums by engaging in community identified disaster risk reduction products, 16 such as soil management and improved irrigation (WFP 2011). This makes insurance affordable to the most 17 marginalized and resources poor sectors of society (WFP 2011).

____ END BOX 22-3 HERE _____

While insurance programs can offer affordable economic security to vulnerable communities, UNFCCC (2008)
found that fewer than five percent of households and business in the developing countries actually have insurance
coverage for catastrophic risks. Instead, such risks are dealt with by a mix of social networks and informal postevent credit. Lack of insurance may also stunt development because smallholders cannot risk investing in fixed
capital or concentrating on profitable activities and crops for fear of losing them, and falling into debt (UNFCCC
2008).

In the fisheries sector, where fishery activities can no longer be sustained, private and public insurance schemes that help fishing communities rebuild after extreme events, and education and skills upgrading that enable broader choices for fishing communities, have been recommended (Badjeck et al., 2010).

While social protection and disaster risk reduction measures designed to limit damages from shocks and stresses may be helping Africa adapt to climate change, these mechanisms may not be sufficient in the longer term (Davies et al., 2009). For social protection to be resilient to climate change impacts, it will need to consider how reducing dependence on climate sensitive livelihood activities can be part of adaptive strategies.

36 37

38

39

22.4.3.8.2. Migration as an adaptive response

Whilst migration is often portrayed as a negative consequence of climate change, leading to increases in livelihood
insecurity and increased exposure to hazards, others have noted that it is wrongly identified as conflict-inducing (see
Goldstone, 2002; Urdal, 2005; Reuveny, 2007; Fox and Hoeshler, 2010), seeing it instead as a fundamentally critical
process for most African families to incorporate agency into their risk profile. Especially in chronically violent
environments, migration is used as a key strategy to limit predation (Adano et al., 2012; Mkutu, 2008), although this
migration differs in structure form typical labour migration processes (Young et al., 2005).

46

Other authors have highlighted that the decision to migrate is made within a complex decision-making process and often supports adaptation to climate change (McLeman and Smit, 2006; Scheffran et al, 2012), and may specifically unlock diverse and innovative responses through the regional role of migrant social institutions (Scheffran et al,

2011). As key responses to environmental (and non-environmental) transformations and pressures (Tacoli, 2009),

51 mobility and migration should be considered in policy responses. Measures to prevent harmful environmental

- 52 changes and build resilience will diminish the influence of environmental change on migration, but are unlikely to
- fully prevent it (Foresight Migration and Global Environmental Change, 2011). In some areas, there is evidence of
- 54 the increased importance of migration and trade, as opposed to subsistence agriculture, and a decreasing importance

of climate factors for livelihood strategies, as shown by Mertz et al (2011) for the Sudano-Sahelian region of West Africa.

22.4.3.8.3. Cultural aspects

There is agreement that culture - shaping social norms, values and rules including those related to ethnicity, class, gender, health, age, social status, cast and hierarchy - is of crucial importance for adaptive capacity. Culture is important both as a positive attribute but also as a barrier to successful adaptation at the local level, as well as being important in defining who will lose and who will win from adaptation. However, further research is required in this field, not least because culture is highly heterogeneous within a society or locality (Adger et al, 2007; 2009; Nielsen & Reenberg, 2010; Jones, 2011).

13

1

2

3 4 5

Extraction of local and traditional knowledge from the social context that gives it meaning and legitimacy may expose it to the risk of being misunderstood, misused, or misappropriated (McGregor, 2004). To avoid these pitfalls and realize beneficial synergies of local and scientific knowledge, it is therefore essential to ground their encounter in appropriate and equitable processes of participation and communication between scientists and local people (Nyong *et al*, 2007; Orlove *et al*, 2010). Ford *et al*. (2011) also suggest that integrating cultural components such as

19 stories, myths and oral history into initiatives to document this knowledge is a key to better understanding how

20 vulnerability and adaptation are experienced and broaden our perspectives on how climate change is framed.

- 21 Crane (2010)
- 22

Given the integral link between culture and local knowledge on adaptation (Ensor and Berger, 2009), culture can
 present both opportunities and barriers to effective adaptation. Nielsen and Reenberg (2010) found that in Northern

25 Burkina Faso, issues of social prestige and cultural identity prevent upper caste households from engaging in

adaptive strategies, such as labour migration, employment with development projects, dry season gardening, and

27 women's income-generation activities. Further, while traditional knowledge may hold significant adaptive and

broader social value, it may also be closely-guarded or selectively transmitted (Davis, 2010). Social and cultural

norms may prevent public discussion or sharing or such knowledge with outsiders or even with certain social groups
 within the community (Roncoli *et al.*, 2009).

31 Customs and legal barriers in many parts of Africa restrict women's ownership of land, thereby limiting their

32 financial and economic opportunities (McFerson, 2008) and their adaptive capacity. Furthermore, land provides

financial and food security, and can be a significant asset in the event of an emergency (Denton, 2002).

34 35

36

37

22.4.3.8.4. Financial mechanisms

38 Rural finance and micro-credit (IFAD) as enabling activities for adaptive response

39 *Credit and storage systems to support families during the lean period to prevent sale of assets to buy food when* 40 *market prices are higher (Romero Gonzalez, 2011)*

41

42 In addition to improving irrigation systems, importing food crops and the 'virtual water' embedded in their 43 production may become an increasingly attractive option for addressing Northern Africa's water supply problem 44 (Chapagain, & Hoekstra 2008; El-Sadek 2010; Zeitoun et al 2010). Some estimates of current virtual water imports 45 for Egypt are as high as 300 BCM per year, chiefly in terms of soy and wheat (Zeitoun et al 2010), while other 46 estimates for Egypt give more conservative values of 10.9 BCM per year, but calculate a net deficit in virtual water trade across North Africa of 45 BCM due to agricultural exports (Chapagain, & Hoekstra 2008). There are high 47 48 political and economic costs associated with increased water dependency resulting from virtual water trades (El-49 Sadek 2010), particularly in light of recent price volatility for globally traded agricultural commodities. 50

50 51

53

52 22.4.3.9. Livelihood Diversification

54 Increasing evidence of the importance of livelihood diversification as a defence against climate shocks

1

Livelihood diversification enables households to build resilience by spreading risk.

There is evidence that over the past 20 years, households in the Sahel have reduced their vulnerability and increased their wealth through livelihood diversification, particularly when diversifying out of agriculture (Mertz et al, 2011). Households may employ a range of strategies, including on-farm diversification or specialization (Sissoko et al, 2011).

Market failure as a hindrance to livelihood diversification (Laube et al, 2012)

Diversification may replace formerly sustainable practices with livelihood activities that are socially and environmentally detrimental. For example, a study conducted in pastoral societies of Somaliland shows that charcoal-burning has become a major source of income for 70 percent of poor and middle-income pastoralists in some areas, with resultant deforestation, while income from charcoal is often spent on the stimulant 'qat', rather than on food for families (Hartmann and Sugulle, 2009).

16 Risks that the traditional adaptive pastoralism system may be replaced by maladaptive activities

17 18

19 22.4.3.10. Maladaptation Risks

20 21 Exposure to multiple stressors and their interactions, manifested in context, outcome and feedback (Bunce et al., 22 2010), relates both to countries and to people – and in both cases there are winners and losers (O'Brien and 23 Leichenko, 2000). There are risks of maladaptation that may serve short-term goals but come with future costs to 24 society because research and development intervention often fail to consider how different types of change interact 25 and undermine the ability of people to cope with multiple stressors. This leads to policy interventions being 26 designed which in themselves act as stressors or allow people only to react to short-term climate variability (Bryan 27 et al., 2009; Bunce et al., 2010). The short-term nature of many development interventions and of national policy 28 and development priorities favouring economic growth and modernisation over resilience and human security 29 (Brooks et al., 2009) in much of Africa contribute to the vulnerability of poor communities and those dependent on 30 natural resource-based livelihoods to acquire the necessary adaptive capacity to deal with multiple stressors (Bunce 31 et al., 2010).

- 33 Add brief discussion of some practical examples, link with transformation
- 34 35

32

36 22.4.4. Constraints, Barriers, and Limits to Adaptation in Africa

37

38 Local and traditional knowledge studies in Africa can assist with understanding the barriers that exist to

39 adaptation. Smucker and Wisner (2008) found that political and economic changes in Kenya mean that farmers can

40 no longer use traditional strategies for coping with climatic shocks and stressors, and particularly the poorest

41 increasingly have to resort to coping strategies that undermine their long term livelihood security, such as more

42 *intensive grazing of livestock and shorter crop rotations.*

43 The UN Permanent Forum on Indigenous Issues (UNPFII) has reported that "the main barrier to indigenous

- 44 peoples' coping and adaptation capacities is first and foremost the lack of recognition and promotion of their
- 45 human rights" (UNPFII, 2008).
- 46 Barriers and limits: point about Africa's population Africa is hot-spot for increased water stress (New et al,
- 47 2011), and the driver for this is primarily population, with climate an additional stressor (Mark New Inaugural
- 48 Lecture, UCT, 11th April 2012)
- 49 SREX states that there is high agreement and robust evidence that "actions that range from incremental steps to
- 50 transformational changes are essential for reducing risk from climate extremes" (SPM page 18).
- 51 Shift to solutions in the form of common principles for building adaptive capacity from problem identification –
- 52 *analysing vulnerability (in context of vulnerability analysis) (Moench, 2011)*

Transformations are "facilitated through increased emphasis on adaptive management and learning. Where
 vulnerability is high and adaptive capacity low, changes in climate extremes can make it difficult for systems to
 adapt sustainably without transformational changes". (SREX SPM page 18)

- 5 The last few years have seen the emergence of a growing body of theoretical and conceptual literature on the 6 constraints, barriers and limits to climate change adaptation that places much greater emphasis on the influence of 7 social factors, in relation to more widely acknowledged and discussed biophysical, financial and technical factors, 8 on the process of adaptation, on adaptive capacity and on the uptake of adaptive strategies (Agrawal 2008, Agrawal 9 et al. 2008, Adger et al. 2009, Moser and Ekstrom 2010, Jones 2011). This has come partly in response to the 10 realisation that neither autonomous nor planned adaptation to climate change is necessarily materialising in the ways 11 expected nor at the pace desired, and that simply providing the right technology and sufficient funding to carry out 12 local level programmes (the dominant approach to adaptation to date) is seldom a guarantee for change on the 13 ground (Ludi et al. 2012). There is increasing evidence that there are many significant hurdles to adaptation and that 14 these interact in multiple and complex ways across scales influencing how local people both decide or are enabled to 15 respond or not to changes in their environment.
- 16

4

17 Adaptation requires identifying and learning about risks, evaluating response mechanisms, creating enabling

- 18 conditions, mobilising resources, implementing adaptation options, and revising choices with new learning. Moser
- and Ekstrom (2010) argue that barriers can emerge at multiple stages in this process. There is a need for improved
- 20 knowledge regarding what influences decision making at these different steps. For instance, the best technical
- solutions may be ignored or rejected if cognitive, behavioural and cultural barriers exist regarding the need to adapt
- and the willingness to accept change. In other situations, the ability of certain individuals to employ particular forms
- of adaptation may be impeded by regulative controls, societal norms and various forms of institutional inequities.
- 24 25
- Relatively few studies from Africa have specifically employed a barriers and limits lens or framework to
- 26 understanding the factors that may prevent or constrain adaptation at the local level amongst different social groups.
- 27 However, it is possible to distil out some of the barriers, both perceived and experienced, from the general literature
- on adaptation in Africa and from case studies. Several case studies (e.g. Roncoli et al. 2010, Bryan et al. 2011,
- 29 Nyanda et al. 2011, Ludi et al. 2012) have attempted to identify constraints (as one of several research questions)
- 30 from the perspective of the resources needed for adaptation, the factors influencing adaptive capacity, the reasons
- for not employing particular adaptive strategies or not responding to climate change signals, and the reasons why
- 32 some groups or individuals adapt and not others. It is these that are discussed here. The available literature,
- especially the peer reviewed literature, tends to be dominated by studies from East and southern Africa, and this is reflected in the observed barriers described below (Berrang-Ford 2011).
- 35

36 [INSERT TABLE 22-4 HERE

Table 22-4: Summary of recorded barriers and limits to climate change adaptation in Africa. [STILL COLLECTING
 LITERATURE TO ADD TO THIS TABLE AND THINKING RE THE BEST WAY TO DO THIS]]

39

40 In a comprehensive study of climate change adaptation amongst small-scale farmers in Ethiopia, Kenya and South

41 Africa it was found that 37%, 19% and 62% respectively of farmers interviewed had not attempted to take any

42 adaptive action to perceived changes in climate conditions (Bryan et al. 2009). The reasons for this lack of response

- 43 were explored. In Kenya, the responses farmers reported employing to climate variability tended to be fairly low
- 44 cost (e.g. planting new varieties, soil and water conservation), while those that they mentioned they would like to
- 45 adopt, such as irrigation, water harvesting or changes of crop variety, were often constrained by a lack of money or
- 46 resources (Bryan et al. 2009). Specific barriers or constraints mentioned included financial (lack of cash or credit),
- 47 biophysical (lack of access to water), institutional and physical (lack of access to land, lack of access to inputs), and
- 48 informational (lack of information on agroforestry/reafforestation, different crop varieties). Other constraints
- 49 mentioned included shortage of labour, poor quality of seed and inputs attributed to a lack of quality controls by 50 government and corrupt business practices by traders, poor soil quality, land fragmentation, poor roads and pest and
- 51 diseases (Roncoli et al. 2010). Participatory exercises emphasised the importance of improving human and
- 52 organisational capacity, training and the formation of groups suggesting that these are currently social barriers.
- 53 Other social and political barriers highlighted included the growing rate of theft, crime, insecurity, violence and
- 54 conflict and governance issues such as corruption and poor quality services (Roncoli et al. 2010). It was also found

1 that farmers in more arid environments were less likely to adapt relative to those in temperate regions, and that

2 amongst the latter a greater range of adaptive responses were recorded (27 versus 10). This suggests biophysical

barriers to adaptation in the arid areas of Kenya that could present as limits for more vulnerable groups if current

climate change trends continue. For example, Sallu et al. (2010) in Botswana found that the most vulnerable
members of their study communities had not succeeded in fully recovering from a severe drought experienced 10

6 years previously – this group lacked adaptive options surviving by working for others and relying on social welfare.

7 Such groups may face real limits in the future and need targeted support.

8

9 Among the high proportion of farmers in South Africa (Bryan XXXX) that had not taken any action to perceived

climate change, the following reasons were put forward for this. Similar results were found in a study of livestock
 farmers in the East Cape in South Africa, where Mandeleni and Anim (2011) found that 71% of 500 farmers

12 interviewed had not employed any climate change adaptation strategies, with the following barriers highlighted as

preventing adaptation: lack of climate information (2.9%), lack of money (22.9%), lack of inputs (45.7%), lack of

- 14 property (8.6 %) and lack of other information (17.1 %).
- 15

Few of these local level studies have tried to dig deeper into understanding the role of cognitive and normative
behavioural or cultural barriers, and most were focussed on agriculture, failing to consider the multiple livelihood
strategies that underlie the livelihoods of many rural households in Africa. Nyanga et al. (2011) argue that the

19 extension services in Zambia focus too much on technical skills and fail to address the social factors that influence

20 the adoption of new technologies. They saw this as a major barrier to farmers making the links between climate

21 change and conservation agriculture as an adaptive strategy. Ludi et al. (2012) also argue that the top-down mode of

22 planned adaptation support commonly provided by NGOs and governments can act as a barrier to long-term

23 adaptation as little attention is given to building local agency and innovation through the provision of information 24 and opportunities for learning.

25

26 Cognitive barriers – Case study from Zimbabwe – Grothman and Patt (2005)

Cultural barriers - Case study from Northern Burkina Faso – Nelisen and Reenberg
 28

29 The use of predictive models and early warning systems in the health sector provides an example of how technical, 30 social and cultural barriers to adaptation may be inter-linked. Despite the potential of predictive models for disease 31 control, there are lengthy timeframes for validation and operationalisation of them (Cuevas, 2007) Limits to model 32 accuracy may limit use of climate data for early warning systems, rendering some geographic locations more 33 suitable than others. The cost of developing the system, including the cost of errors, has been identified as one of the 34 barriers. A more practical barrier is appropriate societal response which will lead to societal benefits. This requires 35 an understanding of the particular societal context and processes including cultural norms, as availability of the data 36 itself will not usually generate a societal response (Aron et al., 2006).

37

38 Institutional barriers have similarly not received as much attention as they should. In a recent briefing paper, Ludi et 39 al. (2012) list three ways in which institutional barriers were found to prevent sustainable adaptation based on 40 evidence from an ACCRA project (Africa Climate Change Resilience Alliance: 2010 -2011) in Uganda, Ethiopia 41 and Mozambique. These included: 1) elite capture of some institutions and corruption; 2) poor survival of 42 institutions without social roots – e.g. a savings group that did not conform to existing norms; and 3) the lack of 43 attention to the institutional requirements of new technological interventions. For example, they show that where 44 water infrastructure is improved this does not necessarily guarantee access for everyone. Institutional and social 45 barriers play a role: women remonstrated that they lacked money to pay bribes and the social standing to make 46 claims and so continued to experience water insecurities (Ludi et al. 2012). There is also evidence that innovation may be suppressed if the dominant culture disapproves of departure from the 'normal way of doing things' (Ludi et 47 48 al. 2012). In particular, women's ideas may not be supported because their opinion may not be valued or given much 49 weight (REFS). Other barriers mentioned by these authors included a lack of ability to take financial risk, lack of confidence and limited access to information and new ideas. 50 51

Other social barriers – add some examples related to gender – Peach Brown 2011, Djoudi and Brockhaus 2011,
 Ardev et al. 2012

1 At a higher level many of same types of barriers emerge. Some policy orientated studies have shown that adaptation

- 2 options in Southern Africa have been blocked by political and institutional inefficiencies (Magadza 2000). Other
- authors suggest that adaptation is often not perceived as a priority. Madzwamuse (2010) suggests that the slow
- response to climate change adaptation in South Africa is the result of the dominance of the mitigation discourse
 because of the country's heavy reliance on fossil fuels. The neglect of the poor, in particular, is attributed to the
- 5 because of the country's heavy reliance on fossil fuels. The neglect of the poor, in particular, is attributed to the lack 6 of political champions to speak for and represent the interests of this group. She argues that to move forward with
- of pointear champions to speak for and represent the interests of this group. She argues that to move forward with
 climate change adaptation implementation "a deeper understanding of the barriers to adaptation both by African
- 8 governments and the donor community" is required and this is currently lacking. Berrang-Ford et al. (2011) suggest
- 9 that poor measurement of progress on adaptation may act as a barrier to governments investing in adaptation
- 10 interventions. Policy and government laws and regulations themselves can also act as barriers to adaptation at a local
- 11 level. Bunce et al. (2010) found that government policies related to the control of water flows in upstream dams, the
- designation of conservation areas and the expansion of urban development and tourism all worked as barriers to adaptation amongst poor coastal communities in Tanzania and Mozambique. Discourses and policies that take a
- disaster-focused short-term view of climate variability and that focus on transient food insecurity and relief can act
- as a barrier to a longer term perspective that emphasises adaptation, livelihood security and resilience (Conway and
- 16 Schipper 2011). They also argue that the perception of climate change as an environmental issue in government in
- 17 Ethiopia rather than as a broad development issue constitutes a barrier to action. In Mali Brockhaus and Djoudi
- 18 (2008) argue that "adaptation in soci-political subsystem is lagging behind autonomous reactive adaptation and
- 19 hindering the switch from the latter to planned adaption through reflective and strategic decision making processes".
- 20
- 21 Mather et al. 2010. Durban case study

22 FIND AND ADD MORE THIS PART ON HIGHER LEVEL BARRIERS; MORE EXAMPLES OF

- 23 KNOWLEDGE BARRIERS NEEDED
- 24 Climate uncertainty, high levels of variability, a lack of information on the frequency and intensity of extreme 25 events and poor predictive capacity at a local scale are often cited as barriers to adaptation from the individual to 26 national level (Repetto 2008). At the local level, it is very difficult for untrained observers to detect trends amidst 27 short term fluctuations - variability has always been a feature of the weather. Consequently, these issues can result 28 in cognitive barriers to adaptation. Perceptions studies from Africa, however, show that most rural farmers are 29 perceiving changes in weather patterns and acknowledge the associated risks, although the cause of the changes are 30 not always known (Mandleni and Anim 2011, Roncoli et al. 2010, Byran et al. ###, Clarke et al. 2012 REFS). This 31 differs from the USA and Australia where there is much more overt scepticism and divided views (e.g. Repetto
- 32 2008, Buys and Van Megen 2011). However, access to appropriate real-time and future climate information that can
- 33 help in decision-making for different users is a universal barrier.
- 34

Interaction with cognitive barriers – Case study from Zimbabwe – Grothman and Patt (2005)
 Conway and Schipper – Ethiopia 2011

37

38 Regarding autonomous adaptation, in many parts of Africa especially the drylands, traditional adaptation strategies 39 have been constrained by social-ecological change and drivers such as population growth, land privatisation, land 40 degradation, widespread poverty, poorly conceived policies and modernisation and erosion of traditional knowledge 41 to the extent that it is difficult or no longer possible to respond to climate variability and risk in ways that people did 42 in the past (The African Drought Risk and Development Network (ADDN) 2008). As a result the number of 43 response options has decreased and traditional coping strategies are no longer sufficient. Increasingly people are 44 reporting obstacles to mobility, past collective practices, use of indigenous knowledge and diversification activities 45 that hinder their ability to adapt. Studies have shown that most autonomous adaptation usually involves minor 46 adjustments to current practices (e.g. changes in planting decisions); there are simply too many barriers to 47 implementing substantial changes that require investment (e.g. agroforestry and irrigation) (Bryan et al. 2011). Such 48 adaptation strategies require government and private sector/NGO support. 49

- 50 Urban examples East African cities Kithiia 2011. South Africa book
- 51
- 52
- 53

1 22.4.4.1. Expected Barriers, Residual Damage, and Limits to Climate Change Adaptation in Africa 2 3 Small island states, coastal area, arid areas.... Moving into the area of uncertainty.. But evidence of limits in the 4 future. 5 HAVE SOME REFS BUT STILL NEED TO WORK ON 6 Addo et al. 2011 7 Hinkel et al. 2012 8 9 10 22.4.4.2. Overcoming Barriers and Limits 11 12 Main Points that will be discussed 13 Paper on regreening of the Sahel. Sendzimir, J., Reij, C.P. and Magnuszewski, P. 2011. Rebuilding resilience in the 14 Sahel: regreening in the Maradi and Zinder regions of Niger. Ecology and Society 16(3):1 15 http://dx.doi.org/10.5751/ES-04198-160301. Expanding access to credit or cash earning opportunities would enable farmers to meet the initial costs of more 16 17 considerable investments such as irrigation (Bryan et al. 2011). In cases where barriers limit adaptation (such as the arid zones of Kenva) more needs to be done to build resilience 18 19 to climate crises such as the integration of drought management and drought preparedness plans into rural 20 development efforts, the development of early warning systems and expanding access to weather insurance (Bryan 21 et al. 2011). Emergency relief does not build long term resilience. 22 Effective policy levers to overcome adaptation barriers include access to social safety nets, extension services, credit 23 and climate information (Bryan et al. 2011). Furthermore, the focus should not be only on investments in 24 agriculture, but also on providing options for livelihoods diversification. 25 There is a need for multisectoral interventions and adaptations that include technical and institutional supports 26 (Roncoli et al. 2010). Local people themselves recognise the need for enhancing human and social capital at the 27 local level, not only to build capacity to understand climate information and adaptation options and technologies but 28 also to ensure empowered citizenship. 29 Based on evidence from the ACCRA project CCA interventions, if they are to help people overcome multiple 30 barriers to adaptation, should provide information and the means to access and select different adaption options 31 rather than directly providing technologies and assets – e.g. instead of handing out seeds put farmers in touch with 32 seed providers (Ludi et al. 2011). "Seeing information and knowledge as key components of adaptive capacity 33 would encourage use to put more emphasis on giving people a much wider range of information, appropriate to a much wider range of circumstances" (Ludi et al. 2012). 34 35 Adaptation is not only about technology and physical structures - it is about enhanced adaptive capacity and 36 developing innovation. To ensure this, particular attention needs to be paid to informational, social and institutional 37 barriers. Lindsey Jones - 2010 Overcoming social barriers to adaptation - ODI background note. Some good points to 38 39 include in this section. 40 List of issues in ADDN 2008 – page 14, 17. ADD 41 Add a section on forms of social protection as a way to overcome barriers - example Conway and Schipper 2011 42 43 44 22.4.5. Funding Constraints for Adaptation in Africa 45 46 Currently, developing countries receive an estimated US\$1–4 billion per year in international financial support for 47 adaptation, which is significantly below estimated future needs. There are indications that Africa receives 48 proportionately lower amounts. For example, while 12 out of 35 Special Climate Change Fund projects were in 49 Africa, the nine projects located in Asia accounted for 31% of the SCCF funding (GEF Evaluation Office, 2011). 50 51 Based on an analysis of governance arrangements in eight countries, Madzwamuse (2010) points to insufficient 52 investment in strategic areas of adaptation such as coordination, financial cooperation, advocacy and legislative

53 components, with most actors being involved in awareness raising, capacity development and research.

Appeals for increased funding for adaptation for highly vulnerable regions like the Sudano-Sahelian region of West
 Africa (Patt et al, 2010).

3 Insurance companies have pointed out that the adaptation deficit seems to be growing, as shown by the increasing

- 4 *losses from climate-related extreme weather events (Munich Re, 2008).*
- 5 Evidence of need for more coordinated approach ... Coordination between development funds and adaptation funds
- 6 could help ensure that all funds support development and adaptation to climate change"
- 7 Increase capacity building through concrete adaptation projects funded internationally

10 22.4.6. Adaptive Capacity in Africa

11 12 13

8 9

Re-work and develop further

While African societies have developed an inherent capacity to cope, adapt and respond to unforeseen climate variations or weather extremes linked to the seasonality, variability and uncertainty inherent in African climates (Cooper et al., 2008), it is uncertain that these strategies will be capable of dealing with future changes, among them climate change (van Aalst et al., 2008), and its interaction with other development processes. There is thus a need to build on, strengthen and if required support the development of a new set of capacities that allow people, communities and nations to deal with new challenges, and to make sound decisions in an overall environment of

- 20 growing uncertainty.
- 21

22 In the emerging field of adaptive capacity, national level assessments have been carried out using a range of

indicators and indices, including economic wellbeing and stability, demographic structure, global interconnectivity,
 institutional stability and wellbeing and natural resources dependence (Vincent, 2007; WRI, 2009). An analysis of

1,741 documents by Berrang-Ford et al. (2011) concluded that there are distinct differences in adaptation between

- 26 high and low-income countries as a result of their adaptive capacity. Adaptation in most low-income countries,
- 27 including most African countries, is reactive in response to short-term motivations, is usually occurring at the
- individual / household level with weak involvement or support from government stakeholders, and adaptation
 activities are more likely to occur in relation to natural resource-based livelihoods, such as agriculture, forestry or
- 30 fisheries.
- 31 32

33 22.5. Case Studies34

35 22.5.1. Climate Change Impact on Kilimanjaro

Kilimanjaro in Tanzania, Africa's highest summit and a global symbol for the continent, is a typical example of
conditions prevalent in many other parts of Africa but unique in combining them on one mountain, with its huge
diversity of habitats, the wide-ranging systems of land tenure and management that are practiced there, and the
variety of livelihoods that Kilimanjaro supports. In addition to its melting glaciers, several ecological consequences
are observed in the mountain regions. Climate change impacts are in many cases exacerbated by other global change

- 42 components such as land use intensification and anthropogenic land cover changes, whose direct impacts on
- 43 biodiversity, ecosystem functioning and livelihood are assumed to be even stronger than future effects of climate
- 44 change, especially in tropical regions (Sala et al. 2000, Jetz et al. 2007, Lovett & Hemp, 2010).
- 45
- 46 *Observed Changes*
- 47 Kilimanjaro has lost over 80% of their extent since 1912 (Thompson et al., 2002) and annual precipitation decreased
- 48 by over 30% (Figure 22-9; Hemp, 2005a). This declining trend in precipitation and air humidity is increasingly held
- 49 responsible for the retreat of glaciers since 1880 (Kaser et al., 2004; Mölg et al., 2008, 2009a) rather than increasing
- 50 temperature. For East Africa, a re-analysis of meteorological data indicates a surface temperature increase of about
- 51 0.95 K over the past 60 years (sector: 2.5° to 5.0° South, 37.5° to 40.0°East), and the latest IPCC A1B scenarios
- reveal that an increase of another 3 K must be expected by 2100 (IPCC, 2007; Boko et al., 2007; Hudson & Jones,
- 53 2002; Nakicenovic et al., 2000). Regarding precipitation patterns, the IPCC A1B scenarios indicate an overall
- annual increase in rainfall and a shift in its inter-annual distribution for East Africa (IPCC, 2007). However, changes

1 in local climatic conditions are likely to be triggered not only by large-scale effects (such as ocean circulation and

- dust-aerosol interactions), but also by regional orographic effects (Mölg et al., 2009b) and land-use feedback effects
 (e.g. Christensen et al., 2007; Pepin et al. 2010; Mölg et al. 2012).
- 3 (e.g. Christensen et al., 2007; Pepin et al. 2010; Mölg et al. 2012).
- 5 [INSERT FIGURE 22-9 HERE
- 6 Figure 22-9: Annual precipitation in Kilimanjaro (1900-2005). Source: Hemp, 2005a.]
- 8 Impact

9 Fires: Due to a drier and warmer climate and higher anthropogenic impact, fires played increasingly a destructive

- role in the forests of Kilimanjaro during the last 100 years but in particular over the last three decades. During this
- 11 period Kilimanjaro has lost about 150 km² of high altitude forests due to fire, which is nearly 15 % of Kilimanjaro's
- forest and the upper closed forest line was lowered by 900 m (Figure 22-10; Hemp, 2005a, b, 2009). During this
- 13 period several 10,000 years fires occurred with various intensities on Kilimanjaro, as suggested by old charcoal
- horizons in the soil (Hemp & Beck, 2001; Verschuren et al., 2009; Zech et al., 2011; Schüler et al., 2012).
- 15

7

- 16 However, speed and extent of recent fire-driven changes in forest cover are alarming. High frequency of fires in the
- 17 upper regions have caused typical alpine Helichrysum heath to extend downslope, replacing sub-alpine forests. This
- 18 is in contrast with trends seen in temperate-zone mountains, where alpine vegetation has been found to migrate
- 19 upslope under climate change (Grabherr & Pauli, 1994; Körner, 2003). The pyrophytic ericaceous belt and the drier
- 20 climate hold the explanation. In addition, losses due to clear cutting of lower elevation forests amount to 450 km2
- since 1929 (i.e. Kilimanjaro had lost about 40% of its forests; Hemp 2006b; Hemp et al., in press). This sum does
- not account for the massive logging inside the still existing forest belt as documented during an aerial survey in 2001
 (Lambrechts et al., 2002).
- 23 24

25 [INSERT FIGURE 22-10 HERE

- 26 Figure 22-10: Changing land cover in Kilimanjaro. Source: Hemp, 2005a,b, 2009.]
- 27
- 28 Impact on water balance and consequences for livelihood

29 The average annual water yield of the whole forest belt can be estimated at about 500 million m3. The loss of 150 30 km2 of cloud forests since 1976, which have an important function of fog water collecting in addition to the normal 31 rain water input, corresponds to an estimated loss of 20 million m3 of fog water per year (Hemp, 2005a). This is 32 equivalent to the annual water demand of the 1 Million inhabitants on Kilimanjaro. In contrast, the annual water 33 output of the glaciers of only 1 million m3 is hydrologically almost negligible. For the Chagga people, who – with 34 their extensive irrigation system – are highly dependent on steady river flows, the loss of fog-intercepted water 35 presents a serious threat to the long-term sustainability of their livelihoods. The problem is being compounded by 36 population growth and increasing water demand (United Republic of Tanzania & CES, 2002). The situation on 37 Kilimanjaro affects a much larger region. Water resources within the Pangani Basin, with a catchment area of roughly 42,000 km2, originate largely from Kilimanjaro. The Pangani River, one of Tanzania's largest rivers, 38 39 provides water for the hydro plants of Nyumba va Mungu (8 MW), Hale (17 MW) and Pangani Falls (66 MW), 40 which together generate some 20 % of Tanzania's total electricity output. A water shortage during dry periods 41 would increase the incidence of power cuts, which even now are severely inhibiting economic growth. Fishing in the

- 42 Nyumba ya Mungu dam yields a catch of about 4,000 tonnes annually. Water from the Pangani River underpins the
- 43 large-scale South-East Moshi rice scheme. The southern slopes of Kilimanjaro also provide the water that feeds the
- 44 Arusha Chini sugarcane plantations of the Tanganyika Planting Company (TPC). In Kenya, the Amboseli ecosystem

45 – including the wetlands of Ol Tukai and Kimana, which support Masai pastoralists and abundant wildlife – depends

- 46 for its survival on Kilimanjaro's water catchments (Hemp et al., in press).
- 47
- 48 Changing weather patterns and migration of animals
- 49 Changing weather patterns influence also the distribution of animals. The Amboseli National Park in Kenya, on
- 50 Kilimanjaro's northern foothills, has experienced sweeping habitat changes since the early 1960s, including a
- 51 dramatic loss of tree and shrub cover, driven to a large extent by a growing elephant population, rapidly increasing
- 52 populations of Masai and their livestock and by rising temperatures (Altmann et al., 2002). This has caused an
- 53 increasing migration of elephants from the Amboseli ecosystem via the so-called Kitendeni Corridor into the forests

1 of Kilimanjaro with negative consequences for forest cover (impeded forest regeneration and increasing the risk of 2 fire: Hemp et al., in press).

3

4 Striking examples for an upward movement of organisms on Kilimanjaro can be found amongst the grasshopper

5 fauna. In contrast to alpine flora, savanna grasshoppers are spreading from lower elevations to the submontane,

6 montane and even afroalpine zone due to anthropogenic opening of the closed forest and a warmer microclimate 7 (Figure 22-11; Hemp & Hemp, 2008).

8 9 **[INSERT FIGURE 22-11 HERE**

10 Figure 22-11: Upward movement of organisms in Kilimanjaro. Source: Hemp and Hemp, 2008.]

11

12 *Climate change impact on agriculture*

13 The traditional Chagga homegardens, covering an area of about 1000 km2 represent a special type of coffee-banana

agro-forestry. The large species diversity provides both subsistence and cash crops and minimizes risk (less 14

15 production failure, increased resistance against droughts and pests; Hemp 2006a; Liniger et al., 2011). However,

16 part of the homegarden area is irrigated by a network of canals depending on runoff from the montane forest and,

17 thus, with this suffering from forest loss as described above. Therefore, many systems are now in disrepair. Today,

18 the Chagga highland homegarden works only in combination with a lowland field where maize, beans and sunflower

19 are grown to ensure food security. These foreland crops depend on sufficient precipitation and are prone to drought.

20

21 Degradation of natural savanna vegetation

22 Loss of natural habitats due to land cover changes and fires is most severe in the foothills of Kilimanjaro. Between

23 1976 and 2000, over 40 % of the natural vegetation was converted into cultivated fields, resulting in land

24 degradation and erosion, as well as the loss of wildlife habitat and biodiversity (Hemp et al., in press). As a result

25 Kilimanjaro is becoming an increasingly isolated ecosystem, an island surrounded nearly entirely by cultivation. In

1976, there was a corridor of sub-montane forest linking Kilimanjaro with Mt. Meru, but this has now completely 26

27 vanished. In the past, it facilitated the dispersal of forest animals, as illustrated by the large number of endemic

28 forest grasshopper species that are shared by both mountains (Hemp & Hemp, 2008). Today such movement has been curtailed.

29 30

31 Impact on scenery of the shrinking glaciers

32 The most pronounced impact of the shrinking glaciers is likely to be purely sentimental. Since 1848, when Rebmann 33 first drew the world's attention to the presence, so close to the Equator, of glaciers on Kilimanjaro, this ice-capped

34 dome in the hot African sun has not only intrigued scientists, geographers, geologists and biologists (among them

35 Meyer, Volkens, Lent, Jaeger, Klute, Uhlig, von Höhnel, Johnston, and Schlieben), but also writers such as

36 Hemingway. Today, the Kilimanjaro National Park (KINAPA) is a major tourist attraction, generating more foreign

37 currency earnings for Tanzania than any other national park (Newmark & Nguye, 1991). Since the Park was

established in 1972, the number of visitors to KINAPA has increased five-fold. Most visitors are intent on reaching 38

39 the summit of Kibo, known as Uhuru Peak, the highest point in Africa. Kilimanjaro will undoubtedly lose part of its

40 beauty once all its glaciers have disappeared and an important palaeoclimatic archive (Thompson et al., 2002). But

41 even without glaciers, Kilimanjaro will still be covered with snow periodically, and will remain the highest

42

mountain in Africa, a key consideration for most tourists and climbers (Hemp et al., in press).

43

Conclusions 44

45 Changing weather conditions, large-scale habitat conversion, agricultural intensification and rapid human population 46 growth have reached a critical stage at Kilimanjaro. Decreasing precipitation is the main driver for increasing forest

47 fires in combination with illegal logging activities affecting e.g. fog water collecting capacity and with this, the

48 water balance of the whole mountain. Kilimanjaro has lost about 40% of its natural forests, in the upper areas,

- largely by climate change driven fires, on the lower forest border mainly caused by clearing. This endangers its function as water tower for northern Tanzania, on which nearly 10 million people depend on. The problem is 50
- 51 exacerbated by an increase in local population density (10 times in 90 years to over 1 Million in 2002). Based on
- 52 current global climate scenarios, Kilimanjaro's ecosystems will be subject to significant further climate warming
- 53 and shifts in precipitation patterns, enhancing the above threats (Christensen et al., 2007; Huntingford et al., 2005;
- 54 McDonald et al., 2005).

22.5.2. Multi-Sector Synthesis Case Studies

[possible Durban and Madagascar case studies forthcoming]

22.5.3. Okavango Delta Case Study

(short blurb now, more will be added in next draft)

11 Living conditions along the Okavango are changing. Communities are growing and so is the demand for resources 12 such as food and energy. Globalization, the connection to global markets, changes consumption patterns and further 13 affects demand in resources. Intensification of land use has emerged for instance in the form of large scale irrigation 14 projects which consume large amounts of water and are not well adapted to small scale farmers' needs. Climate 15 change is predicted to increase water related stress and the decline of the Miombo belt continues. In addition, the use 16 of the river in Angola influences the use opportunities in Namibia. At the same time Botswana is cautiously looking 17 at how the upstream use affects the natural jewel of the Okavango Delta. These changes will need integrated and 18 coordinated decision making and management in order to use the river for the benefit of the people in the basin and 19 the environment alike.

20 21

22

23

1 2 3

4 5

6 7 8

9

10

22.5.4. Coastal Zones and Urbanization

24 The city of Lagos, located in the low-lying coastal zone of south west Nigeria is one of Africa's particularly 25 vulnerable coastal lowland cities to climate change, sea-level rise and flooding. Changes in the intensity and pattern 26 of rain storms coupled with land use changes and subsequent changes in the hydrological fluxes of the urban 27 watershed associated with urban growth have increased flood risks in many parts of the metropolis

28 29 A comparison of rainfall characteristics for the periods 1971–1995 and 1996–2005 show marked differences even 30 though the mean annual rainfall is not significantly different (1,697.8 millimetres for 1971–1995 and 1,647.3 31 millimetres for 1996–2005). Analyses of rainstorms for the period 1971–2005 show that in the latter years (1996– 32 2005), heavier rainstorms were recorded while the number of rain days per annum had decreased (Adelekan, 2010).

33 Fewer rain days were recorded during the more 1996-2005 period, indicating that rainstorms in the latter period

34 were much heavier than those of the earlier period and resulted in more flooding. An earlier study of nine poor urban

35 communities in different parts of metropolitan Lagos showed that flooding appears to have worsened between 2002

- 36 and 2006, with 71 per cent of respondents reporting flooding of their streets in 2006 compared with 54 per cent in 37 2002 (LMDGP, 2006).

38 39 The impact of floods in the city of Lagos though widespread is especially felt by the urban poor. A study of four 40 poor urban communities in Lagos by Adelekan (2010) showed that recent flood events usually leave communities 41 flooded for up to four days, with the level of water in communities reaching no less than knee high. The range of

42 impacts in poor communities includes damage to roads, flooding of houses, and disruption of movement. Although

43 the severity of impacts varies within communities, they nevertheless affect the functioning of the community and its

44 members. In Makoko, for example, residents noted that sections of the community that have benefited from an 45 improved drainage system experienced less flooding than areas where the drainage system was poor.

46

47 At the household level impacts of flood events are observed in flooding of houses and rooms, loss or damage to

48 household property, and displacement from homes. The impacts of floods on the health status of household

- 49 members are also evident as floodwater, sometimes reaching waist height, flow into homes carrying a mix of
- 50 drainage, surface run-off, sewage and all sorts of organic wastes(Adelekan, 2010; Douglas et al, 2008). The
- 51 worsened environmental conditions arising from flood events contribute to the prevalence of waterborne diseases,
- 52 hepatitis, intestinal diseases and malaria in poor urban communities. Douglas et al (2008) also noted the impact of
- 53 floods on child health in the poor urban communities of Iwaya/Makoko in Lagos. Furthermore, potable water
- 54 shortages, due to water pollution and damage to water pipes following flood events, were highlighted by 94.5 per

1 cent of respondents as burden consequent on flood events. A high percentage (91%) of households in affected poor

urban communities make regular visits to health centres because of ill-health, incur increased medical expenses and
 income loss due to inability to work as a result of illness. Households also incur cleaning and repair costs associated

4

with floods.

5 6 A noteworthy impact of flooding in these poor urban communities relates to the mental health of residents. As a 7 result of the annual flooding of communities, the urban poor live in perpetual fear of future flood events and the 8 possible outbreak of an epidemic. The consequence of this include loss of peace of mind, the inability to sleep well, 9 loss of appetite, discouragement and a feeling of neglect. This can lead to depression as the flood-affected population feels helpless due to the overwhelming impacts. The mental health aspects and consequences of repeated 10 11 flooding can therefore be far-reaching, difficult to cope with, and call for some consideration in the planning of 12 formal responses. 13

At the individual level, flooding of homes and communities deter social interactions as friends and family cannot visit. The nutritional status of members of flood-affected households is also affected as the floods result in loss of food items and scarcity of food. In terms of economic and livelihood activities, over 90 per cent of respondents in the four communities indicated that flood events denied them of job opportunities or hindered their economic activities. Restrictions on economic activities as a result of floods make poor urban dwellers highly vulnerable as majority depend on wages earned from daily work.

20 21

23

22 22.6. New Emerging Issues

24 22.6.1. Climate as a Push Factor – Migration

25 26 A common theme in discourses on climate is that future changes will lead to the displacement of millions of people 27 as "environmental refugees" or "environmental migrants". While the terminology in this respect is varying and 28 inconsistent and creates conflicts of legal nature, when it comes to the question as to whether or not a person can be 29 classified as a refugee with the legal consequences of international refugee law, it can generally be stated that there are people who migrate either temporarily or permanently, within their country or across borders, and who have an 30 31 environmental signal in their reason for migration (Warner et al., 2010). The available evidence suggests that, 32 globally, the large majority of people displaced by disasters caused by sudden-onset hazards (hurricanes, floods, 33 earthquakes, etc.) remain temporarily and internally displaced with people returning home to rebuild their homes 34 and lives (Tschakert et al., 2010; IDMC, 2011). However, this may apply in the case of slow onset disasters such as 35 droughts and sea level rise with increasing cross-border movement of permanent nature (US National Intelligence 36 Council, 2010).

37

38 The issue of internal displacement has been taken up by the African Union by adopting the African Union

39 Convention for the Protection and Assistance of Internally Displaced Persons in Africa in 2009 in Kampala. It is the

40 first regional legal instrument in the world containing legal obligations for states with regard to the protection and

41 assistance of Internally Displaced Persons (IDPs) (Ruppel, in print). So far, the Kampala Convention has 34

- 42 signatories.⁵ Only 9 countries⁶ have ratified the Kampala Convention and it has thus not entered into force.⁷ The
- 43 Kampala Convention defines IDPs as "persons or groups of persons who have been forced or obliged to flee or to
- 44 leave their homes or places of habitual residence, in particular as a result of or in order to avoid the effects of armed
- 45 conflict, situations of generalized violence, violations of human rights or natural or human-made disasters, and who
- 46 have not crossed an internationally recognized State border." The Convention explicitly recognises its relevance for 47 climate change induced displacement as it is states in Article 5 that "States Parties shall take measures to protect and
- 48 assist persons who have been internally displaced due to natural or human made disasters, including climate
- 49 change." However, the Kampala Convention applies to all situations of internal displacement regardless of its causes
- 50 (Article 15).
- 52 [FOOTNOTE 5: SADC Member States signatories to the Kampala Convention are the Democratic Republic of
- 53 Congo, Lesotho, Mozambique, Namibia, Tanzania, Zambia and Zimbabwe.]
- 54

51

1 [FOOTNOTE 6: As of 4 January 2012, the following Member States have ratified the Convention: Central 2 African Republic, Chad, Gabon, Gambia, Guinea-Bissau, Sierra Leone, Togo, Uganda and Zambia,] 3 4 [FOOTNOTE 7: Ratification of 15 Member States is required for the Convention to come into force.] 5 6 The evidence base in the field of migration is both varied and patchy. An absence of a coherent framework for 7 addressing the role of future environmental change on migration may explain why different assessments of future 8 trends have recently produced contradictory conclusions (e.g. ADB, 2011; Tacoli, 2011). 9 10 A global study conducted in 2009 reveals that in 2008, at least 36 million people were newly displaced by sudden-11 onset natural disasters such as floods and storms, of those 697,066 in Africa. The number of displaced people in 12 Africa has increased from 697,066 in 2008 to 1,1 million in 2009 and 1,7 million in 2010 (IDMC, 2011). Of the 36 13 million people displaced, over 20 million were displaced by sudden-onset climate-related disasters, i.e. disasters 14 which climate change can influence both in terms of frequency and severity. It is likely that many more are 15 displaced due to other climate change-related drivers, including slow-onset disasters, such as drought and sea level 16 rise (OCAH, 2009). 17 18 It should be noted, however, that estimates on migration flows resulting from climate change remain speculative, as 19 migration drivers are usually not mono-causal but influenced by multiple factors (Smith, C et al., 2011) (Table 22-20 5). 21 22 [INSERT TABLE 22-5 HERE 23 Table 22-5: Percentage of people displaced; global summary 2008–2010. Source: IDMC, 2011.] 24 25 26 22.6.1.1. Migration Drivers 27 28 The causes for disasters, displacement, and migration, are manifold, however, climate change is one of the 29 interlinking issues. Potential drivers of migration are push and pull factors related to the region or country of origin 30 or destination respectively, and intervening factors that facilitate or restrict migration, all of which may interact in 31 different ways (Black et al., 2011b). Besides economic, social and political reasons, environmental conditions have 32 been identified as drivers for migration (Foresight, 2011; Thomas, 2011; Middleton et al., 2011; Beauchemin, 2011; 33 Parnell and Walawege, 2011). If environmental factors do play a part, they typically reinforce existing migration 34 patterns. The typical migrant engages in temporary, circular and internal movements (Raleigh and Jordan, 2010) and 35 is responsive to income variability (Lilleør and Van Der Broeck, 2011). 36 37 Three types of impacts of climate change on migration have been identified that seem most likely to have an effect 38 on migration patterns: Extreme weather events, sea-level rise and water stress (Gemenne, 2011a). With regard to 39 forced migration in sub-Saharan Africa a study observed that conflict and the quest for job opportunities are the 40 most significant determinants of international migration, but that environmental factors are also important. It was 41 found that one additional natural disaster per year could lead to an increase in net migration of 0.6 per 1,000 (Naude, 42 2010). 43 One approach in assessing future migration potentials, with considerable relevance to the African context focused on 44 capturing the net effect of environmental change on aggregate migration, through analysis of both its interactions 45 with other migration drivers and the role of migration within adaptation strategies rather than identifying specific 46 groups as potential 'environmental migrants' (Foresight, 2011). 47 48 START BOX 22-4 HERE 49 50 Box 22-4. Framework for Assessing the Impact of Climate and Environmental Change on Migration 51 52 The framework distinguishes between types of migration, rather than the types of migrant, because migration is 53 typically a function of multiple drivers. A distinction is drawn between mobility and displacement, and it is 54 recognised that these can be seen as two ends of a continuum. Displacement is broadly interpreted as a reaction to an

1 event which challenges safety, security or livelihoods, and is usually seen as involuntary and/or forced, and 2 frequently sudden. Mobility is broadly interpreted as a proactive move to improve livelihoods and opportunities, and 3 is typically seen as voluntary and planned. 4 5 Human migration has social, political, demographic, economic and environmental drivers, which may operate 6 independently or in combination, and all of which may be affected, one way or another, by the additional impacts of 7 future environmental and climatic changes (Foresight 2011, Figure 22-12). The conceptual framework accounts for 8 factors that drive migration, but these same factors can cause some people to stay. Most of the world's population 9 are not and do not want to be migrants. This is because they lack the resources – personal and financial - to move. 10 The potential impacts thereon of future environmental and climatic change were considered in the context of 11 scenarios of low to high global economic growth and fragmented-inclusive global governance. Using these analyses, 12 movement outcomes for the future were considered in terms of those likely to present potential operational or 13 geopolitical challenges in terms of both displacement and planned migration. 14 15 [INSERT FIGURE 22-12 HERE 16 Figure 22-12: Drivers of migration, which can all be influenced by future environmental change, and the link to the 17 decision to migrate or not. Source: Black et al., 2011b.] 18 19 Source: Foresight, 2011. 20 21 _____ END BOX 22-4 HERE _____ 22 23 Future climate change will undoubtedly impact on the suite of drivers of human migration in Africa. Even if 24 Africa's population doubles by 2050 to 2 billion (Lutz and Samir, 2010) and the potential for displacement rises as a 25 consequence of the impact of rapid-onset climate events, recent analysis (Foresight, 201;, Black et al., 2011a) shows 26 the picture for future migration is much more complex than previous assessments of a rise in climate refugees 27 suggest, and relates to the intersection of multiple drivers with rates of global growth, levels of governance, and 28 climate change. 29 30 Further empiric research is required on displacement related to climate related shocks and slow-onset disasters in 31 Africa, to provide more evidence on the links between climate change, conflict, and displacement, and climate 32 change impacts on those who already are displaced. Further topics will need to be considered, such as displacement 33 linked to measures to mitigate or adapt to climate change. Biofuel projects and forest conservation could for instance 34 lead to displacement if not carried out with full respect for the rights of indigenous and local people (Kolmannskog, 35 2010). 36 37 38 22.6.1.2. Impacts 39 40 Empirical base for major migration consequences is very weak (Gemenne, 2011b; Lilleør and Van Der Broeck, 41 2011; Black et al., 2011b) and non-existent for international migration (Marchiori et al., 2011). Temporary, circular, 42 and internal migration is an important aspect of spatial mobility in drought-affected areas; and is often a component 43 of household survival strategies for coping with drought and high levels of production uncertainty (Perch-Nielsen et 44 al., 2008). However, even across the same climate disaster, the response can vary. Soil quality is correlated with a 45 decrease in migration in Kenya, yet is with an increase in Uganda (Gray, 2011). Rainfall deficits tend to increase the 46 risk of long-term migration to rural areas and decrease the risk of short-term moves to distant locations, but in parts 47 of Kenya and Niger, this has resulted in mobility decreases due to lack of labor demands (Findlay, 2011) whereas in 48 cases of flooding, movement in Ethiopia and Niger was very short term while in Chad and Somalia, drought may 49 push movement, but only if ongoing conflict allows for mobility (Raleigh, 2011). 50 51 Climate change impacts on size and characteristics of rural and urban human settlements in Africa. Ecological 52 hazards occur with sufficient frequency to influence how people incorporate such risks into their livelihoods (Perch-53 Nielsen et al., 2008; Piguet, 2010; Piguet et. al., 2011). Where, or if, people move in response to a calamity is often 54 strongly shaped by social networks (de Haas, 2011). People are most attracted to close areas, and closer small to

76

1 large cities in the global south (Potts, 2010; Beauchemin, 2011). Yet, potential or destination characteristics beyond 2 economic gain are increasingly shaping movement (Brooks & Waters, 2010; Brettell, 2008).

3

4 Mobility is indeed a strategy (not a reaction) to high levels of climatic variation that is characteristics of Africa 5 (Tacoli, 2011; Perch-Nielsen et al., 2008) and the specifics of the response is determined by the economic context of 6 the specific communities. Urbanization through migration is also leading to new vulnerabilities as new migrants face 7 significant ecological issues including floods etc. (Seto, 2011). African urban dwellers have the least access to water 8 and sanitation (McGranahan et al., 2009). There are millions of urban dwellers that have unsafe, unreliable, difficult 9 and possibly privatized access to water; less than 10% of the population is connected to sewers (Satterthwaite,

- 10 2010).
- 11

12 The problems associated with voluntary or involuntary environmentally induced migration to Africa's large and 13 intermediate cities will exacerbate as a result from climate change. Migration flows can be observed away from flood-prone localities, as well as potentially large-scale internal and cross-border mobility away from agricultural 14 zones undermined by changing climatic conditions or declining water availability (UN-Habitat and UNEP, 2010). 15 16 Environmental and climatic stress not only raises existing inequalities between rich and poor, it also contributes to 17 rural-urban migration on the African continent (Scheffran and Battaglini, 2011; Hope, 2011). In sub-Saharan Africa, 18 climatic change is considered to be an important determinant of urbanization growth and climatic conditions push 19 people out of rural/agricultural areas to urban areas (Barrios et al., 2006). Declining rainfall, droughts and floods 20 have the potential of rendering agricultural lands unproductive or making rural settlements inhabitable, which in turn 21 affects the livelihoods of rural residents, forcing them to migrate to the urban areas (Hope, 2011). As a result, 22 African large and medium-sized cities experience extreme population growth. In 2009, almost 40 per cent of 23 Africa's total population of one billion lived in urban areas and it is estimated that by 2030, Africa's collective 24 population will become 50 per cent urban and 60 per cent by 2050 respectively (UN-Habitat and UNEP, 2010). 25 Africa counts 37 cities with populations above one million, half of which are within low elevation coastal zones 26 (Mosha, 2011). Low-lying cities located on lagoons, estuaries, deltas or large river mouths, such as Alexandria, 27 Cotonou, Dar es Salaam, Lagos, Maputo and Mombasa as well as the Cape Flats area of Cape Town are particularly 28 vulnerable to extreme weather events caused by climate change. They are likely to experience storm surges, sea-29 level rise, increased flooding, (semi-) permanent inundation, coastal erosion, landslides, and the increase of water-30 borne diseases, which may all have devastating effects on human settlements, especially, if no measures have been 31 taken to ensure risk reduction in terms of urban planning, land-use management and the quality of housing and 32 infrastructure (Mosha, 2011). In this regard, the high risk for low-lying urban slums has to be pointed out. Although 33 the proportion of urban slum dwellers is decreasing, informal settlements remain one of the major threats to African urban stability and, by extension, to overall political stability (UN-Habitat and UNEP, 2010). African inland cities 34 35 are rather exposed to experience higher ambient temperatures and more frequent heat waves, with potential risk of 36 water shortages, damage to infrastructure, and desiccating vegetation, due to the impacts of climate change. 37 38 Climate change not only affects populations; increased flooding, more frequent severe storms and rising sea levels

39 increasingly influence the integrity of the built environment including the supporting infrastructure consisting,

40 amongst others of roads, transport, water supply, sewers, energy, electrical grids, and telecommunications.

41 Depending on their location and nature of construction, buildings and supporting infrastructure are vulnerable to

42 flooding and other extreme weather events, which increase the likelihood of landslides and building subsidence,

43 especially on clay soils, requiring enhanced construction and infrastructural standards for resistance for initial

44 protection, such as, raising foundations of buildings, strengthening roads and increasing storm water drainage capacity (UN-Habitat and UNEP, 2010; Mosha, 2011).

45 46

47 The evidence base suggests that climate change will have a significant but complex impact on African migration,

48 affecting those who migrate, those who cannot and the nature of migration itself (Foresight, 2011). However, this

49 has to be set in the context of migration already being a vital dynamic of African livelihoods and societies, with the

- 50 environment playing an important role in migration characteristics. Recent population displacements due to
- productivity failures and rapid onset events have occurred respectively due to drought in the Horn of Africa and 51
- 52 southern Sudan and floods in western Zambia and northern Namibia. Planned movement within households is
- 53 however a major characteristic of populations in many sub-Saharan African drylands (Tacoli, 2011). It is a strategy 54

1 onset effects of land degradation on ecosystem services including crop yields (Gray 2011, from Kenya), as well as 2 of drought (Burkina Faso: Henry et al., 2004, Ethiopia: Gray and Mueller in press).

3 4

5

6

7

8

9

A meta-analysis of 34 case studies, many from Africa, identifies the capacity to respond to environmental and climate stress by migrating is greater for households with accumulated capital (Stafford Smith, 2011), with poorer groups lacking the ability and resources to move in a planned way (e.g. Van der Geest, 2011b). In this respect those previously affected by environmental disturbances such as drought may have less capital to respond through movement to subsequent environmental stresses. Consideration of future migration dynamics in Africa needs to recognise not only groups that choose to migrate or are forced to move, but also those who are 'trapped' and unable to move despite wishing to (Black et al., 2011b).

10 11

13

14

15 16

17

18

12 Despite doubts over the contribution of migration to recent African urban growth, a recent assessment predicts an increasing role in coming decades (ARI, 2012). A decline in rural prospects or a sudden economic collapse, either of which might be driven e.g. by the impact of negative climate changes on the rural resource base and economy, could trigger longer-term mobility or short-term reactive displacements towards urban areas, trends that have been noticeable in recent decades to date in Asia but also in some African contexts (e.g. Karley, 2009). Some of these are in low lying coastal areas, where net in-migration of c5 million occurred in Africa between 2000-2010 (CEISIN, 2011), with the low elevation coastal population of North Africa additionally modelled to rise from 1.5 million in

19 2000 to 7-12 million by 2060 and in sub-Saharan Africa from 2.7 million to 16-24.5 million (Foresight, 2011).

20

21 Regardless of whether it is natural growth or in-migration that drives urban population growth in Africa, the number

22 of African urban poor is expected to rise in the future. Within urban areas the poor have least choice of where to

23 live, such that the dominance of slum growth is expected to continue as African urban centres grow further (Pieterse,

24 2011). Linked with this, 40% of new migrants to Dakar, Senegal have moved to areas subject to high flood risks

25 (World Bank, 2010a), with the number of people living in urban areas prone to flooding predicted to rise in Africa 26 from 2 million in 2000 to 26-36 million by 2060 (depending on scenario, Foresight 2011).

27

28 Besides low-lying islands and coastal and deltaic regions, sub-Saharan Africa is one of the regions that would 29 particularly be affected by environmentally induced migration (Gemenne, 2011a). Case studies from Somalia and 30 Burundi (Kolmannskog, 2010), two African countries considered to be among the most vulnerable countries in the 31 world, emphasise the interaction of climate change, disaster (in particular drought), conflict, displacement, and 32 migration. Not only armed conflicts, but also the changing climate and droughts in particular are the main drivers for 33 displacement in Somalia and some of the displaced crossed the border to Kenya, a country which itself has 34 experienced one of the worst droughts in 2009, with millions in urgent need of food aid. Many different protection 35 challenges arise from climate-related disasters and conflict, such as food, water, shelter, healthcare, and sexual and 36 gender-based violence (Kolmannskog, 2010). Although there was no survey or systematic monitoring of people 37 moving away (or subsequent returns) in Burundi, a country that has recently come out of a civil war, the drought in 2008 in the northern province of Kirundo resulted in many people displaced, some of them moving across the border 38 39 to neighbouring Rwanda (Kolmannskog, 2010). In Ghana for example, an African country with few conflicts caused 40 by political, ethnic, or religious tensions, and thus with migration drivers more likely related to economic and 41 environmental motivators (Tschakert and Tutu, 2010), some different types of migration flows are considered to 42 have different sensitivity to climate change. Seasonal migration of pastoralists and agricultural labour to the North of Ghana for example have a high sensitivity to climate change, long-term rural-rural and rural-urban migration have a 43 44 medium sensitivity to climate change while long-term urban-rural (return), intraregional and international migration 45 are considered to have a low sensitivity to climate change (Black et al., 2011b). One analysis shows that at Ghana's 46 national level, districts with more out-migration than in-migration tend to be more sparsely vegetated than districts 47 with a migration surplus. It has been found that migration flows in Ghana can be explained partly by vegetation 48 dynamics but are also strongly related to rural population densities, because access to natural resources is often more 49 important than the scarcity or abundance of natural resources per se (Van der Gesest et al., 2010). In Mozambique, 50 floods, cyclones and droughts are natural hazards particularly affecting the people, just as coastal soil erosion with a particularly high risk of inundation and erosion for the river delta regions. The floods in 2000, the tropical cyclones 51 52 in 2000 and 2007 and following flooding made thousands of people temporarily homeless. In 2008 the Zambezi 53 River flooded once again, displacing more than 90,000 people and it has been observed that along the Zambezi

River Valley, with approximately 1 million people living in the flood affected areas, temporary mass displacement is taking on permanent characteristics (Warner *et al.*, 2010; EACH-FOR, 2009).

22.6.2. Futures with Alternative Pathways

[forthcoming]

22.6.3. REDD+ Experience in Africa

Forest cover in Africa currently stands at 675 million hectares, which represents 21% of global carbon forest biomass in 2010 (FAO 2011). This endows the continent with great potentials for global climate change response in mitigation depending on the carbon dynamics in accretion or depletion (Williams et al. 2007). Forest integrity in Africa is highly threatened by both climate and non-climatic factors. The most dominant systematic change in land use occurring in the continent is deforestation and forest degradation severely affecting forest cover (Nakakaawa et al. 2011). The principal non-climate drivers of forest land use change are market access, poverty and population (Nakakaawa et al. 2011). Other non-climate drivers included slope, soil quality and presence or absence of a stream network. In Africa, there is an uneven distribution of forest cover; Central Africa (37.79%); Southern Africa (28.81%); North Africa (11.69%); West Africa (10.86%); and East Africa (10.85%) (FAO, 2011). This creates differential potentialities for REDD+ including carbon stock per hectare in the region, as well as shapes the architecture of livelihood dependencies on forest resources. Over the period of 2000 - 2010, deforestation rate was -0.49% with the highest rates in West Africa (-1.12 %) and East Africa (-1.01%). The loss of forestlands has the twin consequence on climate change by contributing to emission levels and loss of vital carbon sinks, and by reducing the adaptive capacity of communities who depend on forest resources. Abating CO2 emissions characterizing land use change has emerged as an important mechanism for addressing climate change through REDD+. Framed in market instruments, this introduces a global service for tropical forests besides their local services for national development and local communities through the goods and services they provide (Metzger et al. 2006). There is an increasing trend in Africa reported in the area planted to forest (2.5% of total forest area), and forest area designated for conservation of biodiversity (14%) (FAO 2011). None of these motivated trends is attributed to or triggered by the incentives of REDD+. Globally, there have been increases in biomass across many forest types and attributed to climate change (McMahon et al. 2010). However, the consistent vegetation greening trend occurring in the Sahel which includes shrublands, cannot be explained by simply climate change (Olsson et al. 2005).

Forest remains intricately linked and spatially connected to people in Africa serving as dwelling places for
 communities such as the case of over 30 million forest indigenous people (e.g. Pygmies etc.) in the Congo Basin

- 37 Forest of the Central African Region (CBFP 2006), and as sources of resources for rural and urban communities in
- both nearby and distant places following the multiple goods and services they provide for household livelihoods as
- 39 well as contribution to the national economic development, and safeguarding other ecosystems (CBFP,2006). In
- 40 support of food security, forests provide vital nutritional supplements especially for children, and constitute major
- 41 dietary complements such as bush meat as principal protein sources for households (Nasi et al. 2008, Dudley et al.
- 42 2008). The medicinal products they provide, serve as frontline interventions for household healthcare for majority of
- 43 people in rural areas (Colfer et al. 2006). This makes adaptation and mitigation inseparable as climate change
- 44 responses in forest systems (Guariquata et al. 2007; Nkem et al. 2007). By linking global processes and national and 45 local needs, REDD+ is entrapped under different climate change priorities which requires reconciliation between
- 45 focal needs, REDD+ is entrapped under different climate change profiles which requires reconclination between
 46 mitigation and adaptation especially in using spatial planning in finding solutions (Apuuli et al. 2000; Biesbroek et
- 47 al. 2009). Harnessing the full potentials and cost-effectiveness of REDD+ depends on the opportunity cost (Kremen
- 48 et al. 2000), which in the case of Africa, links to the trade-offs in social benefits for local communities as well as
- 49 support for national development efforts in addressing demands for food, fuel and fiber underlying the decision
- 50 making process for land use change (Thomson et al. 2010).
- 51

52 The lack of affordable alternatives in household energy supply, continue to challenge forest integrity that is required

- 53 for the implementation of REDD+. Fuelwood remains the dominant and pro-poor household energy supply
- 54 (Howells et al. 2006) especially among the rural and peri-urban population and with significant contribution to

1 household income in addressing poverty (Manyatsi and Hlophe 2010). Forest wood removal in Africa as fuelwood

2 represents 33% of the global total of fuelwood removal (FAO 2011). Industrial woods represent about 10% of wood

removals in Africa which, together with fuelwood amount to US\$2.9 billion in 2005. This holds significant
 economic potentials for countries in the continent yet, industrial woods removal only represents 11% of the global

5 total (FAO 2011). This draws concerns on the cost-benefits analysis for land use change.

6

Besides the expected range of benefits, directly in cash-flow from developed to developing countries, reducing emissions, and indirectly for biodiversity conservation, improvement in other ecosystem services e.g. hydrological services etc. implementation poses major methodological challenges (Karsenty and Pirard 2008). Under vastly different context in the implementation of REDD+, the implications on rural communities is also largely different and shaped by local context (Westholm and Kokko 2010). For example, the conversion of grassland for the establishment of tree plantation for carbon offset could be detrimental to local communities in accessing land for

establishment of tree plantation for carbon offset could be detrimental to local communitygrazing, biodiversity resources, water and cropland (Karumbidza and Menne 2011).

14

Although forests play important roles in rural household livelihoods in Africa, their use for anticipatory adaptation is limited and predominantly serves for reactive coping (Fisher et al. 2010). Opportunity exists in using forests for planning adaptation especially through forest governance reforms that improve access by communities to forest

resources (Kalame et al. 2008). At the national level of planning, there is very little attention in integrating forests in

- national programmes and strategies on adaptation as compared to mitigation (Bele et al. 2010; Kalame et al. 2011;
- Sonwa et al. 2011). Forest goods and services are primarily used as safety nets other than the financial returns from
- markets through sales of forest goods and services are primarily used as safety nets order than the rinaneur retains nonmarkets through sales of forest goods and services including REDD+ that can contribute to planned adaptation to

climate change (Nkem et al. 2010). Discourse among forest actors shows separate policy pathways and inclinations

for adaptation and mitigation with a strong government preference for mitigation while the priority of local

communities and community-based actors is on adaptation (Somorin et al. 2011). Reconciling financial and non-

- financial motivational use of forest goods and services by communities has major implications for REDD+
 implementation (Paumgarten and Shackleton 2011).
- 27

28 Forest ownership in Africa is highly centralized and predominantly state ownership with limited community and 29 private ownership (CBFP 2006, Sunderlin et al. 2008). This raises serious issues of tenure and the need for land 30 ownership reforms for the effectiveness of forest governance for climate change response in mitigation and 31 adaptation (Agrawal et al. 2008; Unruh 2008). Surrounded by indigenous communities, the rights to forests and the 32 rules for resource use that pose major risks and vulnerability of forest indigenous communities remain contentious 33 issues in the implementation of REDD+ (Larson 2011). Gains made developing countries in the trend in 34 decentralization of forest management that empowers forest communities with the rights of access and use could be 35 jeopardized with the centralization of REDD mechanism in national systems (Phelps et al. 2010). There is a fear of 36 exclusion of local communities from REDD+ which raises major concerns on the equity outcomes under current 37 forest governance structure (Suivi 2010). Enhanced governance and resilience are vital conditions for managing 38 climate risks and reducing the vulnerability of forest dependent communities (O'Brien et al. 2006). Local 39 communities have important roles to play in carbon offset systems through community forest but this entails land-40 use flexibility (Purdon 2010). Incorporating trees on-farm could expand the opportunity for participation in carbon 41 offset schemes by smallholder farmers (Kung'u et al. 2011). Similarly, the local knowledge of communities can 42 support adaptation and mitigation efforts drawing from locally appropriate options (Nyong et al. 2007; Ogden and 43 Innes 2009). 44 45 Flexibility in the presently centralized system of REDD+ could reduce the complexity, transactions and improve on

the efficiency in risk reduction and the welfare of the forest-dependent poor (Peskett and Harkin 2007). This is

47 important in overcoming some of the perceived challenges of REDD+ in terms of the complexity in the design,

technical capacity for implementation, opportunities for participation, and benefit sharing and addressing shifting

- 49 cultivation for food production (Brown et al. 2011). Therefore, flexible REDD+ model that include agriculture and
- adaptation may widen the scope for pro-poor participation (Wertz-Kanounnikoff et al. 2011) especially in Africa
- 51 where food security and adaptation are major priorities (Nkem et al. 2008). This is crucial in avoiding the
- 52 undesirable trade-offs in the local adaptive capacities of communities, ecosystems and nations as well as increased
- 53 vulnerability of some key sectors like agriculture, with the implementation of REDD+ (Kimbowa et al. 2011).
- 54

1 Rural livelihood in Africa will continue depend on forest resources which contributes to their vulnerability to

2 climate impacts under environmental degradation especially forest loss (Sale and Agbidye 2011). REDD+ therefore

3 offers opportunity for synergy between mitigation and adaptation that could be universally applicable and can be

4 communalized and translated into local contexts. Adaptation measures are required in addressing other climate-

5 induced decline in forest stands, production, and soil carbon stocks other than human-induced deforestation and 6 degradation that could affect REDD+, such as drought- and heat-related tree decline and mortality (Allen et al.

7 2010; Martinez-Vilalta et al. 2011). Maintaining the integrity of mangroves and mitigating anticipated losses under

8 climate threats of sea level rise, requires adaptation measures that improves resistance and resilience through coastal

- 9 planning to facilitate mangrove migration with sea level rise (Gilman et al. 2008).
- 10

11 12

22.6.4. Biofuels and Land Use 13

14 The potential for first-generation type biofuel production in Africa, derived from bioethanol from starch sources and 15 biodiesel production from oilseeds, are significant given the continent's extensive arable lands, labor availability, 16 and favorable climate for biofuel crop production (Amigun et al., 2011; Arndt et al., 2010; and Hanff et al., 2011). 17 Africa's large extent of marginal and 'abandoned' lands are viewed as particularly suitable for biofuel feedstock 18 production in light of the need to avoid competition for land between food and energy crop production. Several 19 governments in Africa are moving forward with efforts to introduce policies for and entice investments in biofuel 20 production. Land acquisition for domestic biofuel production in Africa is lagging substantially behind that of foreign 21 investment for export production of biofuels, where, according to Amigun et al. (2011), individual land acquisitions 22 from foreign interests range from tens of thousands to millions of hectares. Foreign demand for biofuels from Africa 23 are occurring in response to mandates for blended fuels in the European Union, which are prompting private sector 24 investment from northern countries in Africa, as well as government and private sector investment from fast

25 growing regions outside Africa to help address energy security needs of these regions.

26

27 While biofuel production could have positive energy security and economic growth implications, the prospect of 28 wide-scale biofuel production in Africa carries with it significant concerns about environmental and social

29 sustainability. Among the concerns are competition for land and water between fuel and food crops, adverse impacts

30 of biofuels on biodiversity and the environment, contractual and regulatory obligations that expose farmers to legal

- 31 risks, changes in land tenure security, and reduced livelihoods opportunities women, pastoralists, and migrant
- 32 farmers who depend on access to the land resource base (Amigun et al., 2001; German et al., 2011; Schoneveld et al;

33 2011, Unruh; 2008). Much more research is needed to fully understand the distributional consequences of biofuel

34 production across different African countries and to develop effective policy frameworks that avoid or mitigate 35 negative consequences from biofuel production on food and livelihood security and the environment in Africa.

36

37 The effect of biofuel production, particularly large-scale schemes, on land-use change and subsequent food and

- livelihood security, is a critical knowledge gap. For instance, an important justification for pursuing biofuel 38
- 39 production in Africa is that the continent contains extensive areas of marginal and/or abandoned lands that would be
- 40 suitable for biofuel crops capable of growing under harsh conditions (Cai et al., 2011). However, the concept of
- 41 'abandoned lands' is contested. Unruh (2008) argues that land in Africa is rarely ever abandoned but rather that
- 42 these marginal areas serve as a common property resource under traditional jurisdictions for transient and seasonal
- use by pastoralists and that women are often allocated low quality lands for food and medicinals production. 43
- 44 Conversion of marginal or abandoned lands for biofuel plantations could therefore impact the ability of these groups
- 45 to participate in land-use and food production decisions (Amigun et al., 2011; Schoneveld et al; 2011). Biofuel
- 46 production could potentially lead to extensification of agriculture into forested areas. As noted by German et al.
- (2011) in Zambia "Significant land use changes, both direct and indirect, were observed as a result of the integration 47
- 48 of Jatropha into smallholder farms. Direct land use changes occurred due to the integration of Jatropha into
- 49 permanent cropland, the opening of fallow vegetation or the opening of mature woodland. Indirect land use changes
- were also observed in many households as new plots were opened in fallow or mature forest to offset food crop 50 displacement."
- 51
- 52
- 53 Better agronomic characterization of biofuel crops is another important knowledge gap. For example, there is a

1 under conditions of intensive cultivation across differing growing environments, despite the fact that Jatropha has 2 been widely touted as an appropriate feedstock for biofuel production in Africa because of its ability to grow in a 3 wide range of climates and soils. Oilseed yields of Jatropha can be highly variable, and even basic information about 4 yield potential and water and fertilizer requirements for producing economically significant oilseed yields is scanty 5 (Achten et al., 2008; Hanff et al., 2011; Peters and Thielmann, 2008). Such knowledge would not only provide a 6 basis for better crop management but would also help to gain better estimates of the extent of water consumption for 7 biofuel production in the context of non-biofuel water-use needs across landscapes. Assessments of Jatropha's 8 potential as an invasive species and its potential allelopathic effects on native vegetation are also needed, in light of 9 the fact that some countries have designated Jatropha as an invasive species (Achten et al., 2008). 10 11 12 22.6.5. Ecosystem-Based Adaptation 13

Ecosystem based Adaptation (EbA) aims to support human adaptation to climate variability and change through the
 sustainable management, conservation and restoration of ecosystem services. EbA promotes proactive, 'no regret',
 adaptation strategies which embrace both reducing people's vulnerability and safeguarding ecosystem resilience
 (Roberts et al., 2011).

18

Because of their low cost and accessibility, ecosystem based strategies are the first line of defence for the poorest and are integral for their income generation and food security. For instance, forest ecosystem services constitute important safety nets in times of extreme droughts for many vulnerable pastoral herders in the Sahel, ensuring the survival of herds for several months (Djoudi et al., 2012). Forest goods and services reduce the negative impacts of

drought and floods on agricultural and livestock-based livelihoods in Mali, Tanzania and Zambia (Robledo et al.,

24 2011). When drought affects agriculture, vulnerable women in several African countries assure their livelihoods by

using different forest products such as charcoal and non-timber forest products (Brown, 2011; Paavola, 2008).

26

In the global climate change debate, EbA is an emerging concept; however, ecosystem-based strategies are not new in many African local contexts. Based on their long experience with climate variability, people in the Sahel have developed different ecosystem-based responses. Pastoralists practice mobile grazing to deal with both spatial and temporal rainfall variability (Djoudi et al., 2012). Communities in the Maradi and Zinder regions of Niger have restored large degraded areas by planting trees, which decreased the sensitivity of their production systems to drought. The livelihoods of those farmers were less affected by the last droughts compared to other regions in Niger

(Tougiani et al., 2009; Sendzimir et al., 2011). Despite the evidence from studies such as those cited above, scaling up to prioritise ecosystem-based adaptation plans at the national level and in policy has been slow.

35

36 The National Adaptation Programmes of Action (NAPAs) were the first national adaptation planning exercise for

37 many African countries to set a policy framework and to prioritize most urgent adaptation needs and projects. Even

- though many NAPA projects focus on technical solutions, education, and capacity-building without direct
- management of ecosystem services, some include ecosystem measures (Pramova et al., 2012). In these projects,
- 40 ecosystem conservation or restoration can have different objectives: (1) reducing human vulnerability to climate

variability or change, (2) increasing human well-being, or (3) benefiting the environment. Projects with objective 3
 focus solely on ecosystems, for example, Sierra Leone proposes new forest reserves and Burundi the reduction of

- focus solely on ecosystems, for example, Sierra Leone proposes new forest reserves and Burundi the reduction of ecosystem vulnerability through conservation but none specify how these actions help people adapt. Although
- 45 ecosystem vulnerability inrough conservation but none specify now these actions help people adapt. Although
 44 important, they cannot be considered EbA. Projects with objective 2 aim at enhancing the provision of ecosystem
- 44 Important, mey cannot be considered EbA. Projects with objective 2 aim at enhancing the provision of ecosystem
 45 services to support local livelihoods; for example, the Central African Republic promotes suburban forestry to
- 45 support Shea oil, timber and firewood livelihoods, while forest restoration in Malawi is proposed to regulate water
- flows and diversify livelihoods with forest goods. Projects with objective 1 have a more explicit contribution to
- 48 adaptation; for instance, Djibouti targets mangrove restoration to reduce salt water intrusion and coastal production
- 49 losses due to climate hazards, while Sudan prioritizes agroforestry to protect land and production against drought
- 50 and desertification (Pramova et al., 2012)(Figure 22-13).
- 51
- 52 [INSERT FIGURE 22-13 HERE
- 53 Figure 22-13: Some examples of ecosystem-based adaptation. Source: Pramova *et al.*, forthcoming.]
- 54

1 Tree-planting is a popular measure in African NAPAs (e.g. Burkina Faso, Niger, Senegal, Sudan, and Gambia) but

2 getting the seedling in the ground should not be the sole focus. In order to avoid mal-adaptation, more attention

should be paid to livelihood obstacles and enhancing farmer capacities to manage both short- and long-term risks, as

research in the gum-arabic agroforestry systems of the Sudanian NAPA has shown (Kalame et al., 2011). South
 Africa's early EbA experience has demonstrated that structured programmes leading to direct and immediate

6 development co-benefits for local communities are essential (Roberts et al., 2011).

7 8

Adaptive environmental governance represents one of the future challenges for the implementation of EbA

strategies in Africa. Sustainable use of resources, secure access to meet needs under climate change, and strong local
institutions to enable this are further challenges. Issues strengthening underlying conflicts over resources in Africa,
such as unclear land tenure and legislation forbidding ecosystem use, will have to be resolved if ecosystems are to

12 contribute to adaptation beyond short-term coping (Robledo et al., 2011).

13 14 15

21

22.6.6. Integrated Adaptation / Mitigation Approaches

[forthcoming]

20 22.6.7. Climate Finance and Management

22 Mismanagement and misuse of funds transferred to developing countries to address the risk of climate change is a 23 serious challenge (Transparency International 2011:xxvi). Indigenous and rural poor communities in remote 24 locations, the urban poor living in precarious settlements, and displaced persons, especially women and children are 25 those most adversely affected by climate change and they are actually meant to be the main beneficiaries of adaptive 26 action. However, mismanagement and misuse of funds eventually puts at risk the rights of those most vulnerable to 27 the negative effects of climate change. The reasons for the high degree of fund mismanagement with regard to 28 climate finance and adaptation funds are rooted in the level of complexity, uncertainty and novelty that surrounds 29 many climate issues. Another challenge is that adaptation funds are often provided to national governments that may 30 or may not direct the funds to the most vulnerable.

31 32

34

36

33 22.7. Cross Cutting Themes: Livelihood and Poverty, Gender, Children

35 22.7.1. Human Rights in Africa and Climate Change

In 2009, the Human Rights Council adopted Resolution 10/4⁸ which noted the effects of climate change on the enjoyment of human rights, and reaffirmed the potential of human rights obligations and commitments to inform and strengthen international and national policy making. In that resolution, the Council welcomed the exchange of information between the Office of the High Commissioner for Human Rights (OHCHR) and the UNFCCC Secretariat (McInerey-Lankford 2009)

- 41 Secretariat (McInerey-Lankford, 2009).
- 42
- 43 [FOOTNOTE 8: U.N. Doc. A/HRC/10/L.11.]
- 44

The impacts of climate change on human rights have also been explicitly recognised by the African Commission on Human and Peoples' Rights (hereafter African Commission). In its AU Resolution (ACHPR/Res 153 XLV09) the

47 African Commission called on the Assembly of Heads of State and Government to take all necessary measures to

48 ensure that the African Commission is included in the African Union's negotiating team on climate change. The

49 1981 African (Banjul) Charter on Human and Peoples' Rights (hereafter African Charter) is a human rights treaty

50 that protects the right of peoples to a 'general satisfactory environment favorable to their development' (Article 24).

51 The recognition of this a right by the African Charter and the progressive jurisprudence by the African Commission

52 underline the relevance and linkage between climate change and human rights (Ruppel, 2010).

53

1 Many if not most African countries have acceded to both the International Covenant on Civil and Political Rights

2 (ICCPR) and the International Covenant on Economic, Social and Cultural Rights (ICESCR), together with the

3 Universal Declaration of Human Rights (UDHR), are often referred to as the International Bill of Rights. Both the

4 ICCPR and the ICESCR call on State Parties to take steps (legislative or other measures) to give effect to the rights

- 5 contained therein. Most of the rights and freedoms recognised in the ICCPR are also entrenched in national
- constitution's Bill of Rights. This may include, amongst others, the right to dignity, the right to life, the right to
 health, the right to water, the right to legal representation, the guarantee against torture and other cruel or inhuman
- 8 treatment or punishments, the protection against discrimination on any ground, and others. The ICESCR and the
- 9 ICCPR provide internal protection for specific rights and freedoms. Both Covenants recognise the right of peoples to
- self-determination; both have provisions which prohibit all forms of discrimination in the exercise of human rights;
- and both have the force of law for the countries which have ratified them. States have obligations under international
- human rights law to address disadvantage, threats to human rights and ensure that policies aimed at limiting the
- 13 effects of climate change are not implemented effectively and in ways that don't overburden or discriminate against
- specific vulnerable groups, e.g. women, children and indigenous people (Ruppel, 2011).
- 15

16 Article 3 of the ICESCR encourages States Parties to ensure the equal right of men and women to the enjoyment of

17 all economic, social and cultural rights as set forth by the Covenant. The Convention on the Elimination of All

Forms of Discrimination against Women (CEDAW) obliges States Parties to take all appropriate measures,

19 including legislation and temporary special measures, to ensure that women enjoy all their human rights and

20 fundamental freedoms. The Beijing Declaration embodies the commitment of the international community to the

advancement of women and to the implementation of the Platform for Action, ensuring that a gender perspective is

reflected in all policies and programmes at national, regional and international levels. The Beijing Platform for Action, on the other hand, sets out a number of actions for national and international implementation for the

- 24 advancement of women (Ruppel, 2008).
- 25

26 Adherence to the Convention on the Rights of the Child (CRC) could require that national government

Adherence to the Convention on the Rights of the Child (CRC) could require that hational government
 policymakers, especially those in developed countries, ensure the fair representation of children and young people
 and that children's specific needs are given due consideration in adaptation and mitigation policy (UNICEF, 2009).

Particularly relevant to climate change are the principles contained in the CRC Articles 2, 3, 6 and 12, covering the

- 30 issues of non-discrimination; the best interests of the child; the right to life, survival and development; and respect
- for the views of the child. No less important in the same context are the rights contained in the CRC referring to civil
- rights and freedoms, containing inter alia the right to access to appropriate information; and the right not to be subjected to torture or other cruel, inhuman or degrading treatment or punishment. The group of basic health and
- welfare summarises the Convention's Articles 6, 18(3), 23, 24, 26, and 27(1)–(3), namely the right to survival and
- development; the right to special protection of children with disabilities; the right to health and health services; the
- 36 right to social security and child care services and facilities; and the right to an adequate standard of living. In this
- 37 context, national climate change related efforts to combat HIV and AIDS and diseases such as malaria and
- tuberculosis, particularly among special groups of children at high risk, need to be mentioned. Special protection measures are laid down providing for, *inter alia*, children in situations of emergency; refugee children; children in
- 40 conflicts; children in situations of exploitation; and children belonging to minority or indigenous groups (Ruppel,
 41 2009).
- 41

The Declaration on the Rights of Indigenous Peoples reaffirms that indigenous peoples, in the exercise of their rights, should be free from discrimination of any kind, recognising the urgent need to respect and promote the inherent rights of indigenous peoples which derive from their political, economic and social structures and from their cultures, spiritual traditions, histories and philosophies, especially their rights to their lands, territories and resources (Meijknecht, 2001).

48 49

50 22.8. Research Gaps

51

52 The following data and research gaps have been identified:

- Multi-tiered approach to building institutional and community capacity to respond to climate risk
- Developing methods in vulnerability analysis for capturing the complex interactions in systems across scales

- Frameworks for designing adaptation measures to cope with high levels of uncertainty
- 2 Improved analysis of adaptation technologies to build adaptive capacity and resilience
- Methodologies / "cyclical learning and decision-support tools to explore anticipatory adaptation in high poverty/high vulnerability contexts" (Tschakert and Dietrich, 2010)
- Integrating a differentiated view of poverty into climate change adaptation and disaster risk reduction in order to
 more effectively address the root causes of poverty and vulnerability, which can be promoted through further
 integration of CCA and DRR with social protection.
- 8 Frameworks for identifying and eliminating factors that constrain women's ability to adapt, at multiple levels
- 9 Understanding and demonstrating how greater integration of women in decision making could address the
 inequitable distribution of climate impacts, and could improve adaptive decision making more broadly.
- Understanding the factors that determine the effectiveness of adaptation activities in building resilience and
 increasing adaptive capacity and the effectiveness of community-based adaptation (CBA) to climate change and
 variability.
- 14 Monitoring adaptation
- 15

1

- 16 Examples of possible research questions on barriers and limits
- Who uses what adaptation strategies and why are there barriers to certain people taking up certain strategies?
- What changes are needed? What might be the barriers to implementing these either identified externally or by locals themselves?
- Are there some adaptation options that have more barriers than others? Why?
- What options are more likely to be accepted in certain context than others what is appropriate in what context given barriers?
- What are the barriers at higher levels to supporting adaptation at the local level?
- How do barriers influence trade-offs/choices between different adaptation options.
- How do we overcome knowledge and information barriers by providing people with useful information that can help them make decisions?
- What is needed to overcome social and cognitive barriers e.g. education, awareness, information sharing,
 social learning, etc.?
- How do different types of barriers interact?
- How can previous endogenous/autonomous strategies be built on/ reconfigured by overcoming barriers?
- Where are the limits to adaptation for particular groups? Where is other support and social protection needed where is transformation the only option?
- 33 34 35

36

22.9 Conclusions

[forthcoming]

37 38 39

40 Frequently Asked Questions

41

42 FAQ 22.1: What is the significance of migration in context of climate change adaptation in Africa?

43 Migration was considered as a negative impact in the last decade however. There is now a perception of potential 44 positive role of migration in climate change adaptation. Even if classical literature tend to ignore environment as a 45 key driver of migration, new theories on African mobility state that migration is a central issue in the adaptation 46 process and one of the most relevant responses to climate change in Africa regardless some negative effects on 47 environmental degradation. As in most regions of the world, environmental change will continue to affect African 48 migration during the coming years. In addition to economic, social and political drivers, environmental change will 49 play a key role in the migration process by empowering its main drivers. The impact of environmental change on 50 migration will affect livelihoods making migration a main answer or the only response. A better management of 51 African migration and displacement is a core issue to avoid humanitarian emergencies and the risk to jeopardize the 52 necessary population mobility due to environment change.

53 54

1 FAQ 22.2: How could climate change impact food security in Africa?

2 Food security is comprised of food availability, access, quality, utilization, and acceptability. There is strong

- 3 consensus that climate change will have a significantly negative impact on food availability in Africa. This could
- occur through direct climate impacts on crops and livestock, such as through increased incidence of floods, drought, 4
- 5 shifts in the timing and amount of rainfall, and high temperatures, or indirectly through increased soil erosion
- 6 brought on increased incidence of heavy storms and through increased pest and disease pressure on crops and
- 7 livestock. The link between climate change and food access is less clear though there is evidence that climate change
- 8 impacts in important cereal producing regions of the world, could, along with other factors, contribute to increasing
- 9 food prices, which impedes the ability of the poor and middle class in Africa to purchase food, hence their reduced
- 10 access. The impact of climate change on food quality could occur through increased risk of spoilage of fresh food
- 11 and pest and pathogen damage on stored (cereals, pulses, tubers) foods under warmer and more humid conditions.
- 12 Climate change could impact food utilization through increased gastro-intestinal diseases, malaria and other diseases 13 that reduce the ability of the human body to absorb nutrients from food. There is no known link between climate
- 14 change and food acceptability.
- 15

16 FAQ 22.3: What has been the experience in Africa on planning and implementing adaptation since the AR4, and 17 what are some key gaps and barriers?

18 There has been considerable progress in exploring adaptation options, approaches and decision tools in Africa since 19

- the IPCC Fourth Assessment Report. However, planning and selection of options for adaptation responses is still an
- 20 evolving knowledge area, and many of the diverse initiatives implemented in Africa have been at the pilot or
- 21 experimental scale. Options and approaches used at different levels and scales in Africa include disaster risk
- 22 reduction, early warning systems and disaster preparedness; social protection and index-based weather insurance; 23 technological approaches and climate-resilient infrastructure; sustainable land management and ecosystem
- 24 restoration; livelihood diversification and other social processes and socio-economic mechanisms. Most adaptation
- 25 is still happening autonomously at the household level, with little or no institutional support. Reflecting the multiple
- 26 socio-economic dimensions of vulnerability, the previous focus on technological adaptation solutions to directly
- 27 address specific impacts is now evolving towards a broader view that highlights the importance of social,
- 28 institutional, policy, knowledge and informational approaches. An evolving focus is on flexible, innovative and
- gender-sensitive approaches to planning and implementing adaptation, with value placed on learning-by-doing in 29
- 30 order to deal with the uncertainty inherent in climate projections, compounded by other sources of flux that impact
- 31 on people in Africa. Key gaps and barriers relate to structural poverty, information deficits and broader governance 32 constraints.
- 33

35

36

37

38 39

34 Additional questions being considered

- How has the understanding of vulnerability in Africa changed since the AR4?
- How has the scientific evidence about climate trends and projections in Africa changed since AR4?
- How the experience with multi sector water management strategies has been in Africa?

40 References

- 41
- 42 Abouabdillah, A., Oueslati, O., De Girolamo, A.M. & Lo Porto, A., 2010, Modeling the impact of climate change in 43 a Mediterranean catchment (Merguellil, Tunisia), Fresenius Environmental Bulletin, 19(10).
- Abou-Hadid, A., 2006, Assessments of Impacts, Adaptation, and Vulnerability to Climate Change in North Africa: 44 Food Production and Water Resources, The International Start Secretariat, Washington, D.C. 45
- 46 Abtew, W., Melesse, A.M., & Dessalegne, T., 2009, El Nino Southern Oscillation link to the Blue Nile River Basin hydrology. Hydrological Processes 23: 3653-3660. 47
- 48 Achten, W.M.J., L. Verchot, Y.J. Franken, E. Mathjis, V.P. Singh, R. Aerts and B. Muys, 2008: Jatropha bio-diesel 49 production and use. Biomass and Bioenergy, 32, pp. 1063-1084.
- 50 Ackerley, D., B.B.B. Booth, S.H.E. Knight, E.J. Highwood, D.J. Frame, M.R. Allen, and D.P. Rowell, 2011:
- 51 Sensitivity of Twentieth-century Sahel rainfall to sulfate aerosol and CO2 forcing. Journal of Climate, 24, 4999-52 5014.
- 53 Adam A, Karsany M, Adam (2010) Manifestations of severe Rift Valley fever in Sudan. Int J Infect Dis 14: 179-
- 54 180.

1	Adano, Wario Roba, Ton Dietz, Karen Witsenburg, & Fred Zaal (2012). Climate Change, violent conflict and local
2	institutions in Kenya's drylands. Journal of Peace Research 49(1): 65-80.
3	ADB, 2011. Climate Change and Migration in Asia and the Pacific. Asian Development Bank.
4	Adelekan, I. O. 2010: Vulnerability of poor urban coastal communities to flooding in Lagos, Nigeria. Environment
5	and Urbanization 22(2), 433-450.
6	Adesina, A. A., 2010, Conditioning trends shaping the agricultural and rural landscape in Africa. Agricultural
7	Economics, 41, PP. 73–82
8	Adger, N.W., N. Brooks, G. Bentham, M. Agnew and S. Eriksen, 2004. New indicators of vulnerability and adaptive
9	capacity. Tyndall Centre for Climate Change Research. Norwich, University of East Anglia.
10	Adger, N.W., S. Dessai, M. Goulden, M. Hulme, I. Lorenzoni, D. Nelson, L-O. Naess, J. Wolf and A. Wreford,
11	2009. Are there social limits to adaptation to climate change? Climatic Change 93(3-4), 335–354.
12	Adger, W.N., S. Agrawala, M. Mirza, C. Conde, K. O'Brien, J. Pulhin, R. Pulwarty, B. Smit, K. Takahashi, 2007.
13	Assessment of adaptation practices, options, constraints and capacity. In: Parry, M.L., O.F. Canzaini, J.P.
14	Palutikof, P.J. van der Linden, C.E. Hanson, (Eds.), Climate Change 2007: Impacts, Adaptation and
15	Vulnerability. Contribution of Working Group II to the Fourth Assessment Report of the Intergovernmental
16	Panel on Climate Change. Cambridge University Press, Cambridge, 717–743.
17	Adler, R. F., G. J. Huffman, A. Chang, R. Ferraro, P. Xie, J. Janowiak, B. Rudolf, U. Schneider, S. Curtis, D.
18	Bolvin, A. Gruber, J. Susskind, and P. Arkin. 2003. The Version 2 Global Precipitation Climatology Project
19	(GPCP) monthly precipitation analysis (1979-present). Journal of Hydrometeorolgy, 4, 1147-1167.
20	Aerts, J. C. J. H., Renssen, H., Ward, P. J., de Moel, H., Odada, E., Bouwer, L. M., & Goosse, H., 2006, Sensitivity
20	of global river discharges under Holocene and future climate conditions, Geophysical Research Letters 33:
22	L19401, doi:10.1029/2006GL027493.
23	African Development Bank, Economic Commission for Africa, African Union and United Nations Development
23 24	Programme, 2010, Assessing Progress in Africa toward the Millennium Development Goals, MDG Report 2010
25	African Development Forum (2010) Acting on climate change for sustainable development in Africa. Issues paper
25 26	number 3 for Seventh African Development Forum, 10-15 October 2010, Addis Ababa, Ethiopia.
20 27	Agrawal, A. 2008. The role of local institutions in adaptation to climate change. World Bank, Washington DC.
28	Agrawal, A. 2008. The fole of local institutions in adaptation to enhance change. World Dank, washington De. Agrawal, A., Chhatre, A. and Hardin R. 2008. Changing governance of the world's forest. Science 320, 1460 –
28 29	1462.
29 30	Agrawal, A., McSweeny, C., and Perrin, N. 2008. Local institutions and climate change adaptation. The social
30	dimensions of climate change. Social development notes, no. 113, July 2008.
32	Ahmed, S.A., Diffenbaugh, N.S., Hertel, T.W., Lobell, D.B., Ramankutty, N., Rios, A.R., Rowhani, P. (2011)
32 33	Climate volatility and vulnerability in Tanzania. Global Environmental Change, Vol. 21 no. 1, page(s) 46-55
33 34	Ahmed,S.A., N.S. Diffenbaugh and T.W. Hertel, 2009: Climate volatility deepens poverty vulnerability in
34 35	developing countries. Environ.Res.Lett., Volume 4, Issue 3: 1-8.
35 36	Ahmedou, O.C.A., R. Nagasawa, A.E. Osman, and K. Hattori, 2008: Rainfall variability and vegetation dynamics in
37	the Mauritanian Sahel. Climate Research, 38, 75-81.
38	Ahrends, A., N.D. Burgess, S.A.H. Milledge, M.T. Bulling, B. Fisher, J.C.R. Smart, G.P. Clarke, B.E. Mhoro, and
38 39	S.L. Lewis, 2010: Predictable waves of sequential forest degradation and biodiversity loss spreading from an
39 40	African city. Proceedings of the National Academy of Sciences of the USA, 107, 14556-14561.
40 41	Akullo, D., and Kanzikwer.R. (2007). "Indigenous Knowledge in Agriculture: A case study of the challenges in
41 42	sharing knowledge of past generations in a globalized context in Uganda". WLIC, World Library and
42 43	Information Congress 2007 Durban.
43 44	Alem, Y. and M. Söderbom, 2011: Household-level consumption in urban Ethiopia: the effects of a large food price
44 45	
43 46	shock. World Development, 40(1), pp. 146-162.
40 47	Allen, C.D.; Macalady, A.K.; Chenchouni, H.; Bachelet, D.; McDowell, N.; Vennetier, M.; Kitzberger, T.; Rigling,
47 48	A., Breshears, D. D.; (Ted) Hogg, E.H.; Gonzalez, P.; Fensham, R.; Zhang, Z.; Castro, J.; Demidova, N.; Lim, L.: Allard, G.: Pupping, S. W.; Samerci, A. and Cobb, N. 2010. A global overview of drought and heat induced
48 49	J.; Allard, G.; Running, S. W.; Semerci, A. and Cobb, N. 2010. A global overview of drought and heat-induced tree mortality reveals emerging climate change risks for forests. Forest Ecology and Management 259(4) 660
49 50	tree mortality reveals emerging climate change risks for forests. Forest Ecology and Management 259(4) 660 - 684
50 51	
51 52	Alley, R., Berntsen, T., Bindoff, N.L., Chen, Z., Chidthaisong, A., et al. 2007: Climate change 2007: The physical science basis, IPCC WGI Fourth Assessment Report. Intergovernmental Panel on Climate Change (IPCC).
52 53	Geneva, Switzerland.
55	Genera, Switzelland.

1 Allison, E.H., L. Perry, Marie-Caroline Badjeck, W. Neil Adger, Katrina Brown, Declan Conway, Ashley S. Halls, 2 Graham M. Pilling, John D. Reynolds, Neil L. Andrew & Nicholas K. Dulvy. 2009. Vulnerability of national 3 economies to the impacts of climate change on fisheries. FISH and FISHERIES, 10, 173-196 4 Alo, C.A. and G. Wang, 2008: Potential future changes of the terrestrial ecosystem based on climate projections by 5 eight general circulation models. Journal of Geophysical Research, 113, G01004, doi:10.1029/2007JG000528. 6 Alonso, D., M. J. Bouma, and M. Pascual, 2011: Epidemic malaria and warmer temperatures in recent decades in an 7 East African highland, Proc. R. Soc. B. 278, 1661-1669. 8 Altmann J, Alberts SC, Altmann SA, Roy SB (2002) Dramatic change in local climate patterns in the Amboseli 9 basin, Kenya. African Journal of Ecology, 40, 248-251. 10 Amigun, B., J.K. Musango and W. Stafford, 2011: Biofuels and sustainability in Africa. Renewable and Sustainable 11 Energy Reviews, 15(2), pp. 1360-1372. 12 Andriamandimby S., A.Randrianarivo-Solofoniaina, E., Jeanmaire, L. Ravolomanana, L. Razafimanantsoa, et al. 13 (2010) Rift Valley fever during Rainy Seasons, Madagascar, 2008 and 2009. Emerging Infectious Diseases 16, 14 963-970. 15 Annez, P., Robert buckley, and Jerry Kalarickal, 2010, African Urbanization as Flight? Some Policy Implications of 16 Geography, Urban Forum, Vol. 21. PP. 221-234. 17 Anthony, K.R.N., Diaz-Pulido, G., Mumby, P.J., Marshall, P.A., Cao, L. and Hoegh-Guldberg, O. 2011: Ocean 18 acidification and warming will lower coral reef resilience. Global Change Biology, 17, 1798–1808. 19 Anthony, K.R.N., Kline, D. I., Diaz-Pulido, G., Dove, S. and Hoegh-Guldberg, O. 2008: Ocean acidification causes 20 bleaching and productivity loss in coral reef builders. Proceedings of the National Academy of Sciences of the 21 United States of America, vol. 105, no. 45, 17442-17446 doi: 10.1073/pnas.0804478105 22 Anyamba A, Chretien J, Small J, Tucker CJ, Formenty P, Richardson JH, Britch SC, Schnabel DC, Erickson 23 RL, Linthicum KJ, 2009. Prediction of a Rift Valley fever outbreak. Proc Natl Acad Sci USA 106: 955 - 959 24 25 Anyamba, A. and C.J. Tucker, 2005: Analysis of Sahelian vegetation dynamics using NOAA-AVHRR NDVI data 26 from 1981–2003. Journal of Arid Environments, 63, 596-614. 27 Anyamba, A., J. P-Chretien, J.Small C.J. Tucker and K.J.Linthicum, 2006: Developing Global Climate Anomalies 28 Suggest Potential Disease Risks for 2006 – 2007. International Journal of Health Geographics, 5 29 Anyamba Assaf, Kenneth J. Linthicum, Jennifer Small, Seth C. Britch, Edwin Pak, Stephane de La Rocque, 30 Pierre Formenty, Allen W. Hightower, Robert F. Breiman, Jean-Paul Chretien, Compton J. Tucker, David 31 Schnabel, Rosemary Sang, Karl Haagsma, Mark Latham, Henry B. Lewandowski, Salih Osman Magdi, 32 Mohamed Ally Mohamed , Patrick M. Nguku , Jean-Marc Reynes , and Robert Swanepoel. 2010. Prediction, 33 Assessment of the Rift Valley Fever Activity in East and Southern Africa 2006–2008 and Possible Vector 34 Control Strategies. Am. J. Trop. Med. Hyg., 83(Suppl 2), 2010, pp. 43-51. 35 Aoun, K., F. Amri, E. Chouihi, N. Haouas, K. Bedoui, R. Benikhlef, J. Ghrab, H. Babba, M.K. Chahed, Z. Harrat & 36 A. Bouratbine. [French; Epidemiology of Leishmania (L.) infantum, L. major and L. killicki in Tunisia : results 37 and analysis of 226 human and canine isolates and literature review] Épidémiologie de Leishmania (L.) 38 infantum, L. major et L. killicki en Tunisie: résultats et analyse de l'identification de 226 isolats humains et 39 canins et revue de la littérature. Bull Soc Pathol Exot 2008; 101 (4) 323-328. 40 Appeaning Addo, K., Walkden, M., Mills, J.P. (2008). Detection, measurement and prediction of shoreline recession 41 in Accra, Ghana. ISPRS J. Photogrammetry and Remote Sensing, Amsterdam, Vol. 63, 543.558, 16 fig., 4 tab. 42 Apuuli, B.; Wright, J.; Elias, C. and Burton I. 2000. Reconciling national and global priorities in adaptation to 43 climate change: with an illustration from Uganda. Environmental Monitoring and Assessment 61 145-159. 44 AQUASTAT, 2012, Country Fact Sheets. http://www.fao.org/nr/water/aquastat/main/index.stm Retrieved March 15, 45 2012. 46 Archer, E.; E. Mukhala; S. Walker; M. Dilley and K. Masamvu, 2007, Sustaining agricultural production and food 47 security in Southern Africa: an improved role for climate prediction? Climatic Change, 83, PP. 287–300 48 Archer, E.R.M., N.M. Oettlé, R. Louw, and M.A. Tadross (2008) 'Farming on the edge' in arid western South 49 Africa: climate change and agriculture in marginal environments. Geography, Vol. 93, No. 2 (Summer 2008), 50 pp. 98-107. 51 Arendse A. and T.A. Crane, 2010. Impacts of Climate Change on Smallholder Farmers in Africa and their 52 Adaptation Strategies. What are the roles for research? CIAT Working Document No. 221. 53 ARI, 2012. Whatever happened to Africa's rapid urbanisation? African Research Institute, London.

- Armah, F.A., J.O. Odoi, G.T. Yengoh, S. Obiri, D.O. Yawson, E.K.A. Afrira, 2011: Food security and climate
 change in drought sensitive savanna zones of Ghana. Mitigation and Adaptation Strategies for Global Change,
 16, pp. 291-306.
- Armitage, D. and R. Plummer. (Eds.), 2010. Adaptive Capacity and Environmental Governance.Springer-Verlag,
 Berlin Heidelberg.
- Arndt, C., S. Msangi and J. Thurlow, 2010: Are biofuels good for African development? UNU-WIDER Working
 Paper No. 2010/110, 18 pp.
- Awuor, C. B., Orindi, V. A., Adwera, A. O. (2008). Climate Change and Coastal Cities: The Case of Mombasa,
 Kenya. Environment and Urbanization, Vol. 20(1), 231-242, 1 tab., 3 ph.
- Aylett, A. (2010a). Conflict, collaboration and climate change: participatory democracy and urban environmental
 struggles in Durban, South Africa. Int. J. Urban and Regional Research, 34(3), 478-495, 2 fig.
- Aylett, A. (2010b). Participatory planning, justice, and climate change in Durban, South Africa. Environment and
 Planning, A, 42(1), 99-115, 1 fig.
- 14 BAD; 2007: Clean Energy and Development Investment Framework. Process (draft), Tunis, Tunisie.
- Badjeck, M.-C., Allison, E.H., Halls, A.S., Dulvy, N.K. (2010) Impacts of climate variability and change on fishery based livelihoods. Marine Policy 34: 375–383.
- Bai, Z.G., R. de Jong, and G.W.J. van Lynden, 2010: An Update of GLADA Global Assessment of Land
 Degradation and Improvement. International Soil Reference and Information Centre (ISRIC) Report 2010/08,
 ISRIC-World Soil Information, Wageningen, Netherlands
- Balch, W.M. and Utgoff, P.E. 2009: Potential interactions among ocean acidification, coccolithophores, and the
 optical properties of seawater. Oceanography, 22, 146-159.
- Banerjee, S.; A. Bassirou and Q. Wodon, 2007, Measuring trends in access to modern infrastructure in Sub-Saharan
 Africa: Results from Demographic and Health Surveys, Findings Africa Region No. 281, October.
- Baoua, I.B., L. Amadou, V. Margam and L.L. Murdock, 2012: Comparative evaluation of six storage methods for
 postharvest preservation of cowpea grain. Journal of Stored Products Research, 49, pp. 171-175.
- Barba, M., I. Van den Bergh, A. Belisario and F. Beed, 2010: The need for culture collections to support plant
 pathogen diagnostic networks. Research in Microbiology, 161(6), pp. 472-479.
- Barbier, B., H. Yacouba, H. Karambiri, M. Zoromé, and B. Somé, 2009: Human vulnerability to climate variability
 in the Sahel: Farmers' adaptation strategies in northern Burkina Faso. Journal of Environmental Management,
 43, 790-803.
- Barnett, Jon and Neil Adger (2007). Climate change, human security and violent conflict. Political Geography
 26:639-655.
- Barrios, S., L. Bertinelli, and E. Strobl, 2006, Climatic change and rural-urban migration: The case of sub-Saharan
 Africa, Journal of Urban Economics, Vol. 60, 357 371.
- Barthel, R., B.G.J.S. Sonneveld, J. Götzinger, M.A. Keyzer, S. Pande, A. Printz, and T. Gaiser, 2009: Integrated
 assessment of groundwater resources in the Ouémé basin, Benin, West Africa. Physics and Chemistry of the
 Earth, 34, pp. 236-250.
- Bassett,T.J. and M.D. Turner, 2007: Sudden shift or migratory drift? FulBe herd movements to the Sudano-Guinean
 region of West Africa. Human Ecology, 35, 33-49.
- Batisani N and B. Yarnal, 2010: Rainfall variability and trends in semi-arid Botswana: Implications for climate
 change adaptation policy, Applied Geography, 30,483–489
- Batt, H.A. & Merkley, G.P., 2009, Water management and user association analysis for irrigation improvement in
 Egypt, Irrigation and Drainage, pp. n/a.
- Batterbury, S.P.J. 1996. Planners or performers? Reflections on indigenous dryland farming in Northern Burkina
 Faso. Agriculture & Human Values 13(3):12-22
- Battersby, J. (2012) Urban food security and climate change: A system of flows, in Frayne, B., Moser, C. &
 Ziervogel, G. (eds.) Climate Change, Assets and Food Security in Southern African Cities, Earthscan:
 Abingdon, pp. 35-56.
- Battisti, D.S. and R.L. Naylor, 2009: Historical warnings of future food insecurity with unprecedented seasonal heat.
 Science, 323, pp. 240-244.
- Bauer, S. and I. Scholz (2010) Adaptation to climate change in Southern Africa: New boundaries for sustainable
 development? Climate and Development 2 (2010) 83–93.
- Baumann, H., Talmage, S.C., and Gobler, C.J. 2011: Reduced early life growth and survival in a fish in direct
 response to increased carbon dioxide. Nature Climate Change, doi:10.1038/nclimate1291

- 1 Beauchemin, C., 2011. Rural-urban migration in West Africa: towards a reversal? Migration trends in ecomnomic 2 situation in Burkina Faso and Cote d'Ivoire. Population, Space and Place 17: 47-72. 3 Beck, L. and Bernauer, T. 2011: How will combined changes in water demand and climate affect water availability 4 in the Zambezi river basin? Global Environmental Change, 21, 1061-1072. 5 Beddington, M. Asaduzzaman, M. E. Clark, A. Fernández Bremauntz, M. D. Guillou, D. J. B. Howlett, M. M. Jahn, 6 E. Lin, T. Mamo, C. Negra, C. A. Nobre, R. J. Scholes, N. Van Bo, J. Wakhungu (2012). What Next for 7 Agriculture After Durban? Science. Vol. 335 no. 6066 pp. 289-290. DOI: 10.1126/science.1217941 8 Beekman, H.E. and Pietersen, K. 2007: Water Resource Management in Africa: Issues and Opportunities, 9 Proceedings Biennial Groundwater Conference, Bloemfontein, South Africa, 8-10 October 2007, 16 pp. 10 Begue, A., E. Vintrou, D. Ruelland, M. Claden, and N. Dessay, 2011: Can a 25-year trend in Soudano-Sahelian 11 vegetation dynamics be interpreted in terms of land use change? A remote sensing approach. Global 12 Environmental Change, 21, 413-420. 13 Bekkar, Y., Kuper, M., Errahj, M., Faysse, N. & Gafsi, M., 2009, On the difficulty of managing an invisible
- Berkar, T., Ruper, M., Erranj, M., Payse, N. & Garsi, M., 2009, On the difficulty of managing an invisible
 resource: Farmers' strategies and perceptions of groundwater use, field evidence from Morocco, Irrigation and
 Drainage, 58(S3), pp. S252-63.
- Belay Simane, B. Zaitchik and Desalegn Mesfin, 2012. Building Climate Resilience in the Blue Nile / Abay
 Highlands: A Framework for Action. International Journal of Environmental Research and Public Health, 9(2),
 610-631.
- Bele, M.Y.; Somorin, O.A.; Sonwa, D.J.; Nkem J.N. and Locatelli, B. 2010. Forests and climate change adaptation
 policies in Cameroon. Mitigation and Adaptation Strategies for Global Change DOI: 10.1007/s11027-010 9264-8
- Bellotti, A., B.V. Herrera Campo and G. Hyman, 2012: Cassava production and pest management: present and
 potential threats in a changing environment. Tropical Plant Biology, 5(1), pp. 1-34.
- Ben Mohamed A., 2011: Climate change risks in Sahelian Africa, Reg Environ Change, 11, (Suppl 1):S109–S117.
- Berchie, J.N., M. Opoku, H. Adu-Dapaah, A. Agyemang, J. Sarkodie-Addo, E. Asare, J. Addo and H. Akuffo, 2012:
 Evaluation of five bambara groundnut (Vigna subterranean (L.) Verdc.) landraces to heat and drought stress at
 Tono-Navrongo, Upper East Region of Ghana. African Journal of Agricultural Research, 72(2), pp. 250-256.
- Berg, A., de Noblet-Ducoudré, N., Sultan, B., Lengaigne, M. and Guimberteau, M., 2012. Projections of climate
 change impacts on potential C4 crop productivity over tropical regions. Agricultural and Forest Meteorology, in
 press(0).
- Bergengren, J.C., D.E. Waliser, and Y.L. Yung, 2011: Ecological sensitivity: a biospheric view of climate change.
 Climatic Change, 107, 433-457.
- Berkes, F. 2002. Epilogue: Making sense of Arctic environmental change? . In: In The Earth Is Faster Now:
 Indigenous Observations of Arctic Environmental Change [Krupnik, I. & Jolly, D. (eds.)]. Fairbanks (Alaska):
 ARCUS.
- Berkes, F. 2009. Indigenous ways of knowing and the study of environmental change. Journal of the Royal Society
 of New Zealand, 39, 151-56
- Berkes, F., 2009. Evolution of co-management: Role of knowledge generation, bridging organizations and social
 learning. Journal of Environmental Management 90(5), 1692-1702
- Berrang-Ford, L., J. Ford and J. Paterson, 2011. Are we adapting to climate change? Global Environmental Change
 21(1), 25-33.
- Beyene, T., Lettenmaier, D.P. & Kabat, P., 2010, Hydrologic impacts of climate change on the Nile River Basin:
 implications of the 2007 IPCC scenarios, Climatic change, 100(3), pp. 433-61.
- Biasutti, M. and A. Giannini, 2006: Robust Sahel drying in response to late 20th century forcings. Geophysical
 Research Letters, 33, L11706, doi:10.1029/2006GL026067.
- Biazin, Birhanu, G. Sterk, M. Temesgen, A. Abdulkedir and L. Stroosnijder, 2011: Rainwater harvesting and
 management in rainfed agricultural systems in sub-Saharan Africa A review. Physics and Chemistry of the
 Earth.
- Biesbroek,G.R.; Swart, R.J. and van der Knaap W.G.M. 2009. The mitigation–adaptation dichotomy and the role of
 spatial planning. Habitat International 33 230-237
- Bizikova, L., S. Boardley and S. Mead (2010) Participatory scenario development approaches for identifying pro poor adaptation options. Washington DC: World Bank.
- Black, R., Bennett, S.R.G., Thomas, S.M., Beddington, J.R. 2011a. Climate change: migration as adaptation. Nature,
 478, 447-449.

- Black, R., Adger, W.N., Arnell, N. W., Dercon, S., Geddes, A. and Thomas, D. 2011b: The effect of environmental
 change on human migration. Global Environmental Change 21, S3-S11 doi:10.1016/j.gloenvcha.2011.10.001
- Black, R., D. Kniveton, and K Schmidt-Verkerk, 2011: Migration and climate change: Towards an integrated
 assessment of sensitivity. Environ.Plann.A. 43, 431-450.
- Boateng, I. (2006). Shoreline Management Planning: Can It Benefit Ghana? A Case Study of UK SMPs and Their
 Potential Relevance in Ghana. 5th FIG Regional Conference. 17 pp.

Boko, M., I. Niang, A. Nyong, C. Vogel, A. Githeko, M. Medany, B. Osman-Elasha, R. Tabo and P. Yanda, 2007:
 Africa. Climate Change 2007: Impacts, Adaptation and Vulnerability. Contribution of Working Group II to the
 Fourth Assessment Report of the Intergovernmental Panel on Climate Change, M.L. Parry, O.F. Canziani, J.P.

- 10 Palutikof, P.J. van der Linden and C.E. Hanson, Eds., Cambridge University Press, Cambridge UK, 433-467.
- Bootsma, H.A. 2006: Lake Malawi/Nyasa. Experince and lessons learnt. Lakes and Reservoirs: Research and
 Management, 11, 271-286.
- Born, K., Christoph, M., Fink, A.H., Knippertz, P., Paeth, H. & Speth, P., 2008, Moroccan Climate in the Present
 and Future: Combined View from Observational Data and Regional Climate Scenarios, Climatic Changes and
 Water Resources in the Middle East and North Africa, pp. 29-45.
- Bouchaou, L., Michelot, J.L., Vengosh, A., Hsissou, Y., Qurtobi, M., Gaye, C.B., Bullen, T.D. & Zuppi, G.M.,
 2008, Application of multiple isotopic and geochemical tracers for investigation of recharge, salinization, and
 residence time of water in the Souss--Massa aquifer, southwest of Morocco, Journal of hydrology, 352(3), pp.
 267-87.
- 20 Brander, K.M., 2007: Global fish production and climate change. PNAS, 104(50), pp. 197009-19714.
- Brasseur, G.P., M. Schultz, C. Granier, M. Saunois, T. Diehl, M. Botzet, E. Roekner and S. Walters, 2005: Impact of
 Climate change on the future chemical composition of the global troposphere. Journal of Climate Special
 Edition, 19, 3932-3951.
- Brettell C. (2008) Theorizing migration in anthropology. In: C. Brettell, J. Hollifield (eds.) Migration Theory,
 Routledge, London, pp. 113–160
- Brohan, P., J. J. Kennedy, I. Harris, S. F. B. Tett, and P. D. Jones. 2006. Uncertainty estimates in regional and global
 observed temperature changes: a new data set from 1850. Journal of Geophysical Research, 111, D12106,
 10.1029/2005JD006548.
- Brooks, N., N. Grist and K. Brown, 2009. Development futures in the context of climate change: challenging the
 present and learning from the past. Development Policy Review 27(6), 741-765.
- Brooks, Rachel & Johanna Waters (2010) Social networks and educational mobility : the experiences of UK
 students. Globalisation, Societies and Education 10: 143–157.
- Brooks, T.M.; S.J. Wright and D. Sheil, 2009, Conserving tropical forest biodiversity: evidence for what works,
 Conserv. Biol. 23: 1448–1457.
- Brooks, N., S. Anderson, J. Ayers, I. Burton and I. Tellam (2011) Tracking adaptation and measuring development.
 IIED Climate Change Working Paper Number 1, November 2011. Available at http://pubs.iied.org/pdfs/10031IIED.pdf.
- Brown, C. and U. Lall, 2006: Water and economic development: the role of variability and a framework for
 resilience. Natural Resources Forum, 30, pp. 306-317.
- Brown C., J. Nkem, D. Sonwa and Y. Bele, 2010a: Institutional adaptive capacity and climate change response in
 the Congo Basin forests in Cameroon. Mitigation and Adaptation Strategies for Global Change, 15(3), 263-282.
- Brown, C., R. Meeks, K. Hunu and W. Yu, 2010b: Hydroclimate risk to economic growth in sub-Saharan Africa.
 Climatic Change, 106(4), pp. 621-647.
- Brown, D.R; Dettmann, P.; Rinaudo, T.; Tefera, H. and Tofu, A. 2010. Poverty alleviation and environmental
 restoration using the clean development mechanism: A case study from Humbo, Ethiopian. Environmental
 Management DOI 10.1007/s00267-010-9590-3.
- Brown, H.C.P. 2011. Gender, climate change and REDD+ in the Congo Basin forests of Central Africa.
 International Forestry Review 13(2)163-176.
- Brown, H.C.P.; Smit, B.; Sonwa, D.J.; Somorin, O.A. and Nkem J. 2011. Institutional perceptions of opportunities
 and challenges of REDD+ in the Congo Basin. Journal of Environment & Development 20(4) 381-404.
- 51 Brown, M.E. and C.C. Funk, 2008: Climate: Food security under climate change. Science, 319, 580-581.
- 52 Brown, M.E., B. Hintermann and N. Higgins, 2009: Markets, Climate Change, and Food Security in West Africa.
- 53 Evironmental Science & Technology, 43(21), pp. 8016-8020.

- Brundrit, G. (2008). Sea level rise model. Phase 1. Global Climate Change and Adaptation. SEI, Cape Town, 36 pp.,
 3 fig., 2 tab., 2 ph.
- Bryan E., Temesgen Deressa, G. Gbetibou and C. Ringler, 2009. Adaptation to climate change in Ethiopia and
 South Africa: Options and constraints. Environmental Science & Policy 12(4) 413-426.
- Bryan, E., Ringler, C., Okoba, B., Roncoli, C., Silvestri, S., and Herrero, M. 2011. Adapting agriculture to climate
 change in Kenya: Household and community strategies and determinants. Unpublished report from the World
 Bank Project "Adaptation of smallholder agriculture to climate change in Kenya".
- Bucini, G. and N.P. Hanan, 2007: A continental-scale analysis of tree cover in African savannas. Global Ecology
 and Biogeography, 16, 593-605.
- Buhaug, Halvard (2010) Climate not to blame for African civil wars. Proceedings of the National Academy of
 Sciences 107(38): 16477-16482.
- Bunce, M., K. Brown and S. Rosendo, 2010. Policy misfits, climate change and cross-scale vulnerability in costal
 Africa: how development projects undermine resilience. Environmental Science & Policy, 13(6), 485-497.
- Bunce, M.; S. Rosendo and K. Brown, 2010, Perceptions of climate change, multiple stressors and livelihoods on
 marginal African coasts, Environ. Dev. Sustain., 12, pp. 407–440
- Burke, M.B., D. Lobell and L. Guarino, 2009a: Shifts in African crop climates by 2050, and the implications for
 crop improvement and genetic resources conservation. Global Environmental Change, 19(3), pp. 317-325.
- 18 Burke, Marshall B; Edward Miguel, Shanker Satyanath, John A. Dykema & David B Lobell, 2009b: Warming
- increases the risk of conflict in Africa. Proceedings of the National Academy of Sciences 106(49): 20670 –
 20674.
- Burke, L., Reytar, K., Spalding, M., Perry, A. 2011. Reefs at risk revisited, Executive Summary. World Resources
 Institute, Washington DC. 11pp.
- Burney, J.A. and R.L. Naylor, 2011: Smallholder irrigation as a poverty alleviation tool in sub-Saharan Africa.
 World Development, 40(1), pp. 110-123.
- Burton, I. (2004) "Climate Change and the Adaptation Deficit", Occasional Paper No. 1. Adaptation and Impacts
 Research Division. Meteorological Service of Canada. Downsview, Ontario, Canada. November 2004.
- Burton I, Huq S, Lim B, Pilifosova O, Schipper EL (2002) From impact assessment to adaptation priorities: the
 shaping of adaptation policy. Climate Policy 2:145–149.
- Busby, J., T Smith, K. White and S. Stranger, 2010. Locating Climate Insecurity: Where are the vulnerable places in
 Africa? Paper presented at the SGIR 7th Pan-European International Relations Conference.
- Buys, L., Miller, E. and van Megen, K. (2011). Conceptualising climate change in rural Australia: community
 perceptions, attitudes and (in)actions. Regional Environmental Change: http://dx.doi.org/10.1007/s10113-011 0253-6.
- Cai, X., X. Zhang and D. Wang, 2011: Land availability for biofuel production. Environmental Science &
 Technology, 45(1), pp. 334-339.
- Calow, R. and A MacDonald, 2009: What will climate change mean for groundwater supply in Africa? Overseas
 Development Institute: Background Note, March 2009
- Caminade, C., J. A.Ndione, C. M. F.Kebe, A. E.Jones, S. Danuor, S. Tay, Y. M.Tourre, J.-P. Lacaux, C. Vignolles,
 J. B. Duchemin, I. Jeanne and A. P. Morse, 2011: Mapping Rift Valley Fever and Malaria Risk over West
 Africa Using Climatic Indicators. Atmospheric Science Letters. 12(1), 96-103.
- Carneiro, J.F., Boughriba, M., Correia, A., Zarhloule, Y., Rimi, A. & El Houadi, B., 2010, Evaluation of climate
 change effects in a coastal aquifer in Morocco using a density-dependent numerical model, Environmental
 Earth Sciences, 61(2), pp. 241-52.
- Carter, R.C. and A. Parker, 2009: Climate change, population trends and groundwater in Africa. Hydrological
 Sciences Journal, 54(4), pp. 676-688.
- 46 Cartwright, A. (2008a). A sea-level rise risk assessment for the City of Cape Town. Phase 4. Global Climate Change
 47 and Adaptation. SEI- Lacqua Consultants CC, Cape Town, 65 pp., 15 fig., 3 tab.
- 48 Cartwright, A. (2008b). Coastal vulnerability in the context of climate change: a South African perspective. Coastal
 49 Management, 12 pp., 3 fig., 1 tab.
- Cartwright, A., Brundrit, G., Fairhurst, L. (2008). Phase 4. Global Climate Change and Adaptation. Final report. Sea
 level rise adaptation and risk mitigation measures for the City of Cape Town. SEI, Cape Town, 42 pp., 7 fig., 2
- 52 tab., 3 boxes, 2 app.

1 Casale M., D. Scott, T. Quinlan and G. Ziervogel, 2010. Understanding vulnerability in southern Africa: 2 comparative findings using a multiple-stressor approach in South Africa and Malawi. Regional Environmental 3 Change 10(2), 157-168 4 CDC (2007) Rift Valley fever outbreak—Kenya, November 2006–January 2007. MMWR 56: 73–76. 5 CEISIN, 2011. Net migration flows by ecosystem. Modelling report MR4 for Foresight 2011. Center for 6 International Earth Science Network, Columbia University. 7 Chamchati, H. & Bahir, M., 2011, Contributions of climate change on water resources in semi-arid areas; example 8 of the Essaouira Basin (Morocco), American Journal of Scientific and Industrial Research, 2(2), pp. 209-15. 9 Chapagain, A.K. & Hoekstra, A.Y., 2008, The global component of freshwater demand and supply: an assessment 10 of virtual water flows between nations as a result of trade in agricultural and industrial products, Water 11 International, 33(1), pp. 19-32. 12 Chappell, A. and C.T. Agnew, 2008: How certain is desiccation in West African Sahel rainfall (1930–1990)? 13 Journal of Geophysical Research, 113, D07111, doi:10.1029/2007JD009233. Charney, J.G., 1975: Dynamics of deserts and drought in the Sahel. Quarterly Journal of the Royal Meteorological 14 15 Society, 101, 193-202. 16 Chaves and Koenraadt, 2010, Climate change and highland Malaria: Fresh air for a hot debate, The Quarterly review 17 of Biology, Vol. 85, No. 1, pp. 27-55. Chebil, A., Frija, A. & Thaber, C., 2010, Irrigation water pricing between governmental policies and farmers' 18 19 perception: implications for green-houses horticultural production in Teboulba (Tunisia), Agricultural 20 Economics Review, 11(2), p. 44. 21 Chen, M., P. Xie, J. E. Janowiak, and P. A. Arkin. 2002. Global land precipitation: a 50-yr monthly analysis based 22 on gauge observations. Journal of Hydrometeorology, 3, 249-266 23 Chenini, I., Mammou, A.B., Turki, M.M. & Mercier, E., 2008, Groundwater resources in Maknassy basin (central 24 Tunisia): hydrological data analysis and water budgeting, Geosciences Journal, 12(4), pp. 385-99. 25 Chevalier Veronica, Toky Rakotondrafara, Marion Jourdan, Jean Michel Heraud, Harena Rasamoelina 26 Andriamanivo, Benoit Durand, Julie Ravaomanana, Pierre E. Rollin, Rene² 2008. An Unexpected Recurrent 27 Transmission of Rift Valley Fever Virus in Cattle in a Temperate and Mountainous Area of Madagascar. PLoS. 28 Chikapa, C. (2012) Impact of radio, cinema and vernacular publications in enhancing community based adaptation 29 to climate change. Presentation at Sixth international Conference on Community-Based Adaptation, Vietnam, 30 16th -22nd April 2012, abstract available at http://pubs.iied.org/pdfs/G03350.pdf 31 Chikozho, C., 2010: Applied social research and action priorities for adaptation to climate change and rainfall 32 variability in the rainfed agricultural sector of zimbabwe. Physics and Chemistry of the Earth, 13-14(35), 780-33 790. 34 Chineke T. C., • S. S. Jagtap and O. Nwofor, 2010: West African monsoon: is the August break "breaking" in the 35 eastern humid zone of Southern Nigeria?, Climatic Change, 103, 555-570. 36 Chineke T.C., Nwofor O.K. and Okoro U.K. (2010). Optimal Benefits of Utilizing Renewable Energy Technologies 37 in Nigeria and the CIBS Quadrangle - A Review. Bayero Journal of Pure and Applied Sciences, 3(1): 142-146. Chineke, C.T. (2009). Boosting Electricity Supply in Nigeria: Wind Energy to the Rescue?. Pacific Journal of 38 39 Science and Technology. 10(2) 553-560. 40 Chineke, T.C and Igwiro, E.C. (2008). Urban and rural electrification: enhancing the energy sector in Nigeria using photovoltaic technology. UNESCO/ANSTI African Jour Science and Tech 9(1):102-108. 41 42 Chineke, T.C. (2011). Solar electricity potential for some African cities. Modern Energy Review 2(2): page 20-25. Chineke, T.C. and Ezike, F.M. (2010). Political will and collaboration for electric power reform through renewable 43 44 energy in Africa, Energy Policy, Volume 38, Issue 1, January 2010, Pages 678-684. 45 Chineke, T.C. and Nwofor, O.K. (2007). A Solar-Wind-Tide Scheme for Renewable Electricity Production in 46 Nigeria. Advances in Science and Technology. 1(2/3):78-86. Christensen, J.H., Hewitson, B., Busuioc, A., Chen, A., Gao, X., Held, I., Jones, R., Koli, R.K., Kwon, W.-T., 47 48 Laprise, R., Rueda, V.M., Mearns, L., Menéndez, C.G., Räisänen, J., Rinke, A., Sarr, A. & Whetton, P. (2007) 49 Regional climate projections. In: Climate Change 2007: The Physical Science Basis. Contribution of Working 50 Group I to the Fourth Assessment Report of the Intergovernmental Panel on Climate Change (eds S. Solomon, 51 D. Qin, M. Manning, Z. Chen, M. Marquis et al.). Cambridge University Press, Cambridge, United Kingdom and New York, NY, USA. 52

- 1 Cinner, J.E., T.R. McClanahan, N.A.J. Graham, T.M. Daw, J. Maina, S.M. Stead, A. Wamukota, K. Brown and Ö. 2 Bodin, 2012: Vulnerability of coastal communities to key impacts of climate change on coral reef fisheries. 3 Global Environmental Change, 22(1), pp. 12-20. 4 Clark B. M., 2006: Climate change: A looming challenge for fisheries management in southern Africa, Marine 5 Policy, 30, 84–95. 6 Climate Change Adaptation in Africa Programme (2011) Climate Change Adaptation in Africa Programme 2010-7 2011 Annual Report. 8 Climate Change Adaptation in Africa Programme Annual Report (2010-2011). Managing leishmaniasis in Tunisia 9 in the context of climate change]Gestion de la leishmaniose en Tunisie dans le contexte des changements 10 climatiques. 11 Cochrane, K.; De Young, C.; Soto, D.; Bahri, T. (eds). Climate change implications for fisheries and aquaculture: 12 overview of current scientific knowledge. FAO Fisheries and Aquaculture Technical Paper. No. 530. Rome, 13 FAO. 2009. 212p. 14 Codjoe, S.N.A. and G. Owusu, 2011: Climate change/variability and food systems: evidence from the Afram Plains, Ghana. Regional Environmental Change, 11(4), pp. 753-765. 15
- Cohen, A.J., H.R. Anderson, B. Ostra, K.D. Pandey, M. Kryzanowski, N. Kunzli, K. Gutschmidt, A. Pope, I.
 Romieu, J.M. Samet and K. Smith, 2005: The global burden of disease to outdoor air pollution. Journal of
 Toxicology and Environmental Health Part A, 68, 1-7.
- COHEN, B., 2004: Urban growth in developing countries: A review of current trends and a caution
 regarding:Existing forecasts.
- Cohen, M.J. and J.L. Garrett, 2010: The food price crisis and urban food (in)security. Environment and
 Urbanization, 22(2), pp. 467-482.
- Collier, P., G. Conway and T. Venables, 2008. Climate change and Africa. Oxford Review of Economic Policy, 24(2), 337–353.
- 25 Collins, J. M., 2011: Temperature variability over Africa. Journal of Climate, 24, 3649-3666.
- 26 Congo Basin Forest Partnership 2006 Forest and climate briefing of the G8 meeting. June 2007. CBFP.
- Conway D. and E. L. F. Schipper, 2011: Adaptation to climate change in Africa: Challenges and opportunities
 identified from Ethiopia, Global Environmental Change, 21, 227–237.
- Conway, D., Persechino, A., Ardoin-Bardin, S., Hamandawana, H., Dieulin, C. & Mahé, G., 2009, Rainfall and
 Water Resources Variability in Sub-Saharan Africa during the Twentieth Century, Journal of
 Hydrometeorology, 10(1), pp. 41-59.
- Cooper P., J. Dimes, K. Rao, B. Shapiro, B. Shiferaw and S. Twomlow, 2008. Coping better with current climate
 variability in the rain-fed farming systems of sub-Saharan Africa: An essential first step in adapting to future
 climate change? Agriculture, Ecosystems and Environment 126(1&2), 24-35.
- Costello,A., M. Abbas, A. Allen, . S.MaBall, S.Bell, R.Bellamy, S.Friel, N.Groce, A.Johnson, M.Kett, M.Lee,
 C.Levy, M.Maslin, D.McCoy, B.McGuire, H.Montgomery, D.Napier, C.Pagel, J.Patel, J.A. P.de Oliveira,
- N.Redclift, H.Rees, D.Rogger, J.Scott, J.Stephenson, J.Twigg, J.Wolff and C.Patterson, 2009: Managing the
 Health Effects of Climate Change. Lancet and University College London Institute for Global Health
 Commission. The Lancet 373 (9676), 1693-1733.
- Cotter, M., R. de la Pena-Lavander, and J. Sauerborn. 2012. Understanding the present distribution of the parasitic
 weed Striga hermonthica and predicting its future geographic distribution in light of climate change. Julius Kuhn Archive, 434, 630-636.
- Cotty, P.J., and R. Jaime-Garcia. 2007. Influences of climate on aflatoxin producing fungi and aflatoxin
 contamination. International Journal of Food Microbiology. 119: 109-115.
- 45 Crane, T.A., C. Roncoli and G. Hoogenboom, 2011, Adaptation to climate change and climate variability: The
 46 importance of understanding agriculture as performance, NJAS -Wageningen Journal of Life Sciences 57, PP.
 47 179–185
- 48 Crush, J. and B. Frayne. 2010. Pathways to Insecurity: Urban Food Supply and Access in Southern African Cities.
 49 AFSUN Urban Food Security Series No.3.Idasa Publishing, Cape Town. 46p
- Cuevas, L.E., I. Jeanne, A. Molesworth, M. Bell, E.C. Savory, S.J. Connor and M.C. Thomson, 2007: Risk mapping
 and early warning systems for the control of meningitis in Africa. Vaccine, 25, A12-A17.
- 52 Dai, A., P.J. Lamb, K.E. Trenberth, M. Hulme, P.D. Jones, and P. Xie, 2004: The recent Sahel drought is real.
- 53 International Journal of Climatology, 24, 1323-1331.

- Dapi N., Rocklo⁻⁻ J., Nguefack-Tsague G., Tetanye E and Tord Kjellstrom 2010 : Heat impact on schoolchildren in
 Cameroon, Africa: potential health threat from climate change. Global Health Action 3: 5610 DOI:
 10.3402/gha.v3i0.5610
 Davidson, J. (2010). Cultivating knowledge: Development, dissemblance, and discursive contradictions among the
 Diola of Guinea-Bissau. American Ethnologist 37(2): 212-226.
- Davies, M., Guenther, B., Leavy, J., Mitchell, T., and Tanner, T. (2009). "Climate Change Adaptation, Disaster Risk
 Reduction and Social Protection: Complementary Roles in Agriculture and Rural Growth?" IDS Working Paper
 320, Institute of Development Studies, University of Sussex, Brighton.
- Dayamba, S.D, M. Tigabu, L. Sawadogo, and P.C. Oden, 2008: Seed germination of herbaceous and woody species
 of the Sudanian savanna-woodland in response to heat shock and smoke. Forest Ecology and Management, 256, 462-470.
- 12 DCETO, 2009, Urban food security and HIV/AIDS in Southern Africa Draft Report, IDRC, Toronto, Canada.
- De Haas, Han (2011) The internal dynamics of migration processes: a theoretical inquiry. Journal of Ethnic and
 Migration Studies 36 (10): 1587–1617.
- de Jong, R., S. de Bruin, A. de Wit, M.E. Schaepman, and D.L. Dent, 2011: Analysis of monotonic greening and
 browning trends from global NDVI time-series. Remote Sensing of Environment, 115, 692-702.
- de Magny, G.C., B.Cazelles and J.-F. Guégan, 2006: Cholera Threat to Humans in Ghana is Influenced by both
 Global and Regional Climatic Variability. EcoHealth, 3(4),223-231.
- de Magny, G.C., J.F. Guégan, M. Petit and B. Cazelles, 2007: Regional-scale climate-variability synchrony of
 cholera epidemics in West Africa. BMC Infect.Dis., 7, http://www.biomedcentral.com/1471-2334/7/20.
- De Silva, S.S. and D. Soto, 2009: Climate change and aquaculture: potential impacts, adaptation and mitigation.
 FAO Fisheries and Aquaculture Technical Paper. No. 530. Rome, FAO. pp. 151-212.
- del Ninno, C., Subbaro, K. and Milazzo, A. (2009). "How to make public works work: A review of the
 experiences." SP Discussion Paper 0905. Washington DC, USA: The World Bank.
- Debsu, D.N. (2012) Community Based Coping Mechanisms and Adaptations to Droughts in the Borana Pastoral
 Area of Southern Ethiopia. Presentation at Sixth international Conference on Community-Based Adaptation,
 Vietnam, 16th -22nd April 2012, abstract available at http://pubs.iied.org/pdfs/G03350.pdf
- Delire, C., A. Ngomanda, and D. Jolly, 2008: Possible impacts of 21st century climate on vegetation in Central and
 West Africa. Global and Planetary Change, 64, 3-15.
- Denman, K.L., G. Brasseur, A. Chidthaisong, P. Ciais, P.M. Cox, R.E. Dickinson, D. Hauglustaine, C. Heinze, E.
 Holland, D. Jacob, U. Lohmann, S. Ramachandran, P.L. da Silva Dias, S.C. Wofsy and X. Zhang, 2007:
 Climate Change 2007: The Physical Science Basis. In Solomon, S., Qin, D., Manning, M., Chen, Z., Marquis,
 M., Averyt, K.B., Tignor, M. and Miller, H.L. (eds.). Contribution of Working Group I to the Fourth
- Assessment Report of the Intergovernmental Panel on Climate Change. Cambridge: Cambridge University
 Press.
- Denton, F. (2002) "Climate Change Vulnerability, Impacts, and Adaptation: Why does Gender Matter?" Gender and
 Development 10 (2002): 10-20.
- Denton, F., S. Anderson and J. Ayers (2011) Getting African climate change research recognised. IIED Briefing:
 Lessons from adaptation in practice. November 2011.
- 40 Desanker, P., C. Magdaza, A. Allalli, C. Basalirwa, M. Boko, G. Dieudonne, T. E. Downing, P. O. Dube, A.
 41 Githeko, M. Githendu, P. Gonzalez, D. Gwary, B. Jallow, J. Nwafa, R. Scholes (2001). Africa. In: Mc Carthy, J.
 42 J., O. F. Canziani, N. A. Leary, D. J. Dokken (eds). Climate Change 2001. Impacts, Adaptation, and
- 43 Vulnerability. Cambridge University Press, Cambridge, 487-531.
- Descheemaeker, K., Amede, T., Haileslassie, A., 2010a. Improving water productivity in mixed crop-livestock
 farming systems of sub-Saharan Africa. Agricultural water management, 97, 579-586
- Descheemaeker, K., Mapedza, E., Amede, T., Ayalneh, W., 2010b. Effects of Integrated Watershed Management on
 Livestock Water Productivity in Water Scarce Areas in Ethiopia. Physics and Chemistry of the Earth, 35, 723 729
- Descheemaeker, K., Amede, T., Haileslassie, A., Bossio, D., 2011. Analysis of gaps and possible interventions for
 improving water productivity in crop-livestock systems of Ethiopia. Experimental Agriculture 47 (S1), 21-38
- Diagne, K. (2007). Governance and natural disasters: addressing flooding in Saint Louis, Senegal. Environment and
 Urbanization 19(2): 552-562.
- Dike V.N, Chineke T.C, Nwofor O.K. and Okoro U.K. (2011). Estimating Wind Potential in Some Coastal Cities of
 the Niger-Delta Region of Nigeria. Pacific Journal of Science and Technology, 12 (1): 598-604.

- Dike V.N, Chineke T.C, Nwofor O.K. and Okoro U.K. (2012). Optimal angles for harvesting solar electricity in
 some African cities. Renewable Energy, 39, 433-439.
- Dike V.N., Chineke T.C, Nwofor O.K and Okoro U.K. (2011). Evaluation of Horizontal Surface Solar Radiation
 Levels in Southern Nigeria. Journal of Renewable and Sustainable Energy 3(2); 1-11.
- Dillon, A., 2011: The effect of irrigation on poverty reduction, asses accumulation and informal insurance: evidence
 from Northern Mali. World Development, 39(12), pp. 2165-2175.
- Djoudi, H., Brockhaus, M., Locatelli, B., 2012. Once there was a lake: vulnerability to environmental changes in
 northern Mali. Regional Environmental Change. doi: 10.1007/s10113-011-0262-5.
- Dodman, D. and J. Carmin (2011) Urban adaptation planning: the use and limits of climate science. IIED Briefing:
 Lessons from adaptation in practice, November 2011. London: IIED. (GL)
- Dondji B. [French; Leishmaniasis and Phlebotomes of Cameroon : update on current data] Leishmanioses et
 phlébotomes du Cameroun: le point sur les données actuelles. Bull Soc Pathol Exot 2001; 94 (3) 277-279.
- Doria, M.D., E. Boyd, E.L. Tompkins, and W.N. Adger, 2009: Using expert elicitation to define successful
 adaptation to climate change. Environmental Science and Policy, 12(7), 810-819.
- Doss, C., 2003. Understanding Farm-level Technology Adoption: Lessons Learned from CIMMYT's Micro Surveys
 in Eastern Africa. Economics Working Paper 03-07. Mexico, CIMMYT.
- Dossou, K.M.R and B. Gléhouenou-Dossou (2007). The vulnerability to climate change of Cotonou (Benin): the rise
 in sea level. Environment and Urbanization 19(1): 65–79.
- Dougill, A.J., E.D.G. Fraser, and M.S. Reed, 2010: Anticipating vulnerability to climate change in dryland pastoral
 systems: using dynamic systems models for the Kalahari. Ecology and Society, 15(2): Article 17. [Accessed
 ##.##.##: http://www.ecologyandsociety.org/vol15/iss2/art17/].
- Douglas, I, K. Alam, M. Maghenda, Y. McDonnell, L. McLean and J. Campbell, 2008: Climate change, flooding
 and the urban poor in Africa. Environment and Urbanization 20(1), 187–205.
- Drimie,S. and S.Gillespie, 2010: Adaptation to Climate Change in Southern Africa: Factoring in AIDS.
 Environmental Science and Policy 2010; 13(8),778-784.
- Drine, I., 2011: WP/32 Climate change compounding risks in North Africa. WIDER Working Paper, May 2011, 19
 pp.
- Driouech, F., Déqué, M. & Sánchez-Gómez, E., 2010, Weather regimes—Moroccan precipitation link in a regional
 climate change simulation, Global and Planetary Change, 72(1-2), pp. 1-10.
- Dube, O.P. and Chimbari, J.M. 2009: Documentation of Research on Climate Change and Human Health in
 Southern Africa. DBL Centre for Health Research and Development Faculty of Life Sciences, University of
 Copenhagen, Denmark.
- Dube, O. P. and M. B. M. Sekhwela (2007) Community Coping Strategies in Semiarid Limpopo Basin Part of
 Botswana: Enhancing Adaptation Capacity to Climate Change. AIACC Working Paper No. 47, April 2007. An
 electronic publication of the AIACC project available at www.aiaccproject.org.
- EACH-FOR/Environmental Change and Forced Migration Scenarios, 2009: EACH-FOR Environmental Change
 and Forced Migration Scenarios Specific Targeted Project Scentific support to policies SSP D.3.4. Synthesis
 Report. http://www.each-for.eu/documents/EACH-FOR_Synthesis_Report_090515.pdf
- Eid, H.M., S.M. El-Marsafawy and S.A. Ouda, 2007: Assessing the economic impacts of climate change on
 agriculture in Egypt: a Ricardian approach. World Bank Policy Research Working Paper No. 4293, July 2007.
 The World Bank, Washington, D.C., USA.
- Eitzinger, A., P. Läderach, A. Quiroga, A. Pantoja and J. Gordon, 2011a: Future Climate Scenarios for Kenya's Tea
 Growing Areas. CIAT, Cali, Colombia, 27pp.
- Eitzinger, A., P. Läderach, A. Quiroga, A. Pantoja and J. Gordon, 2011b: Future Climate Scenarios for Uganda's
 Tea Growing Areas. CIAT, Cali, Colombia, 23pp.
- Ellis, E.C., K.K. Goldewijk, S. Siebert, D. Lightman, and N. Ramankutty, 2010: Anthropogenic transformation of
 the biomes, 1700 to 2000. Global Ecology and Biogeography, 19, 589-606.
- El-Sadek, A., 2010, Virtual Water Trade as a Solution for Water Scarcity in Egypt, Water Resources Management,
 24(11), pp. 2437-48.
- Elshamy, M.E., Seierstad, I.A. & Sorteberg, A., 2009, Impacts of climate change on Blue Nile flows using bias corrected GCM scenarios, Hydrology and Earth System Sciences, 13(5), pp. 551-65.
- Emch,M., C. Feldacker, S.M. Sirajul, M. Ali, 2008: Seasonality of Cholera from 1974 to 2005. A review of global
 patterns. International Journal of Health Geographics (7).

1 Ensor, J. and R. Berger (2009). Community-based adaptation and culture in theory and practice. In: Adapting to 2 Climate Change: Thresholds, Values, Governance [W. N. Adger, I. Lorenzoni and K. O'Brien], Cambridge, 3 Cambridge University Press: 227-239. 4 Epstein, P. R., 2007: Chikungunya Fever Resurgence and Global Warming. American Journal of Tropical Medicine 5 and Hygiene. 76(3), 403-404. 6 Eriksen, S.; C. Vogel; G. Ziervogel; F. Steinbruch and F. Nazara, F., 2008, Vulnerability assessments in the 7 developing world: Mozambique and South Africa. In: Patt. A.: D. Schröder: R. Klein and A. de la Vega-8 Leinert, (Eds.), Assessing Vulnerability to Global Environmental Change. Earthscan, London, pp. 61–78. 9 Eriksen, S. and J.A. Silva, 2009: The vulnerability context of a savanna area in Mozambique: household drought 10 coping strategies and responses to economic change. Environmental Science and Policy, 12, pp. 33-52. 11 Ermert, V., Andreas H. Fink, Andrew P. Morse and Heiko Paeth. 2011 . The Impact of Regional Climate Change on 12 Malaria Risk due to Greenhouse Forcing and Land-Use Changes in Tropical Africa. Environmental Health 13 Perspectives. 120 (1) 77-84. 14 Errahj, M., Kuper, M., Faysse, N. & Djebbara, M., 2009, Finding a way to legality, local coordination modes and 15 public policies in large-scale irrigation schemes in Algeria and Morocco, Irrigation and Drainage, 58(S3), pp. 16 S358-69. 17 Fabry, V.J., Seibel, B.A., Feely, R.A. and Orr, J.C. 2008a: Impacts of ocean acidification on marine fauna and 18 ecosystem processes. ICES Journal of Marine Science, 65, 414-432. 19 Fadare, A. (2008). A Statistical Analysis of Wind Energy Potential in Ibadan, Nigeria, Based on Weibull 20 Distribution Function. Pacific Journal of Science and Technology. 9(1):111 -119. 21 Fankhauser, S. and G. Schmidt-Traub (2010) From adaptation to climate-resilient development: the costs of climate-22 proofing the Millennium Development Goals in Africa. Policy Paper: Centre for Climate Change Economics 23 and Policy and Grantham Research Institute on Climate Change and the Environment. February 2010. 24 FAO, 2008: Climate change for fisheries and aquaculture: the importance of fisheries and aquaculture to livelihoods 25 and food security. Technical background document from the expert consultation held April 2008, FAO, Rome, 26 Italy. 27 FAO (2011). "Disaster Risk Management Strategy in West Africa and the Sahel, FAO (2011-2013)", Food and 28 Agricultural Organization of the United Nations, Rome. 29 FAO. 2011. State of the World's Forests, Food and Agriculture Organization of the United Nations, Rome, 2011. 30 Fatondji, D., C. Martius, R. Zougmore, P.L.G. Vlek, C.L. Bielders, and S. Koala, 2009: Decomposition of organic 31 amendment and nutrient release under the zai technique in the Sahel. Nutrient Cycling in Agroecosystems, 85, 32 225-239. 33 Favier, C., J. Aleman, L. Bremond, M.A. Dubois, V. Freycon, and J.M. Yangakola, in press: Abrupt shifts in 34 African savanna tree cover along a climatic gradient. Global Ecology and Biogeography, doi:10.1111/j.1466-35 8238.2011.00725.x. 36 Faysse, N., Errahj, M., Kuper, M. & Mahdi, M., 2010, Learning to voice? The evolving roles of family farmers in 37 the coordination of large-scale irrigation schemes in Morocco, Water Alternatives, 3(1), pp. 48-67. Feely, R.A., Sabine, C.L., Lee, K., Berelson, W., Kleypas, J., Fabry, V.J. and Millero, F.J. 2004: Impact of 38 39 anthropogenic CO2 on the CaCO3 system in the oceans. Science, 305, 362-366. 40 Feng, Y., Warner, M.E., Zhang, Y., Sun, J., Fu, F.-X., Rose, J.M. and Hutchins, A. 2008: Interactive effects of 41 increased pCO2, temperature and irradiance on the marine coccolithophore Emiliania huxleyi 42 (Prymnesiophyceae). European Journal of Phycology, 43, 87-98. 43 Fensholt, R. and K. Rasmussen, 2011: Analysis of trends in the Sahelian 'rain-use efficiency' using GIMMS NDVI, 44 RFE and GPCP rainfall data. Remote Sensing of Environment, 115, 438-451. Fensholt, R., K. Rasmussen, T.T. Nielsen, and C. Mbow, 2009: Evaluation of earth observation based long term 45 46 vegetation trends -- Intercomparing NDVI time series trend analysis consistency of Sahel from AVHRR 47 GIMMS, Terra MODIS and SPOT VGT data. Remote Sensing of Environment, 113, 1886-1898. 48 Ferrari, M.C.O, Dixson, D.L., Munday, P.L., Mccormick, M.I., Meekanz, M.G., Sih, A. and Chivers, D.P. 2011: 49 Intrageneric variation in antipredator responses of coral reef fishes affected by ocean acidification: implications 50 for climate change projections on marine communities. Global Change Biology, doi: 10.1111/j.1365-51 2486.2011.02439.x 52 Findlay, Allan (2011) Migrant destinations in an era of global environmental change. Global Environmental Change 53 21(1): s50-s68.

- Fischer, G., F.N. Tubiello, H. van Velthuizen and D.A. Wiberg, 2007: Climate change impacts on irrigation water
 requirements: effects of mitigation, 1990-2080. Technological Forecasting & Social Change, 74(7), pp. 1083 1107.
- Fisher, M.; Chaudhury, M. and McCusker, B. 2010. Do forests help households adapt to climate variability?
 Evidence from Southern Malawi. World Development 38(9) 1241-1250
- Foden, W., G. F. Midgley, G. Hughes, W. J. Bond, W. Thuiller, M. T. Hoffmann, P. Kaleme, L. G. Underhill, A.
 Rebelo, and L. Hannah, 2007: Diversity and Distributions, 13, 645-653.
- Folke, C., T. Hahn, P. Olsson and J. Norberg, 2005. Adaptive Governance of social-ecological systems. Annual
 Review of Environment and Resources 30(2005), 441–473.
- Ford, J., W. Vanderbilt, et al. (2011) Authorship in IPCC AR5 and its implications for content: climate change and
 Indigenous populations in WGII. Climatic Change: 1-13.
- Foresight, Migration and Global Environmental Change 2011: Final Project Report, Government Office for Science,
 London. 234p.
- Foster-Pedley J. and Hertzog H. (2006). Financing strategies for growth in renewable energy industryin South
 Africa, Journal of Energy in Southern Africa. 17(4), 57–64.
- Fox, S. and Hoelscher, K. (2010) The Political Economy of Social Violence: Theory and Evidence from a cross country study. Working Paper No. 72 for Crisis States Research Centre, London School of Economics and
 Political Science, London.
- Franke, A. and Clemmesen, C. 2011: Effect of ocean acidification on early life stages of Atlantic herring (Clupea harengus L.) Biogeosciences, 8, 3697–3707.
- Frankhauser, S. and R. Tol, 1997. The social costs of climate change: the IPCC second assessment report and
 beyond. Mitigation and Adaptation Strategies for Global Change 1(4), 385-403.
- Freier, K.P., R. Bruggemann, J. Scheffran, M. Finckh and U.A. Schneider, 2012: Assessing the predictability of
 future livelihood strategies of pastoralists in semi-arid Morocco under climate change. Technological
 Forecasting and Social Change, 79, pp. 371-382.
- Friedman, J. and N. Schady, 2009, How Many More Infants Are Likely to Die in Africa as a Result of the Global
 Financial Crisis?, The World Bank, Washington, D.C.
- Frija, A., Wossink, A., Buysse, J., Speelman, S. & Van Huylenbroeck, G., 2011, Irrigation pricing policies and its
 impact on agricultural inputs demand in Tunisia: a DEA-based methodology, Journal of environmental
 management, 92(9), pp. 2109-18.
- Frommel, A.Y., Maneja, R., Lowe, D., Malzahn, A.M., Gef-fen, A.J., Folkvord, A., Piatkowski, U., Reusch, T. B.
 H., and Clemmesen, C. 2011: Severe tissue damage in Atlantic cod lar-vae under increasing ocean acidification.
 Nature Climate Change, doi:http://dx.doi.org/10.1038/NCLIMATE1324, 2011
- Funk C., M. D. Dettinger, J. C. Michaelsen, J. P. Verdin, M. E. Brown, M. Barlow, and Andrew Hoell, 2008:
 Warming of the Indian Ocean threatens eastern and southern African food security but could be mitigated by
 agricultural development. Proc. National Academy of Sciences of the U.S.A. 105(32), 11081–11086.
- Galloway McLean, K. 2010. Advance Guard: Climate Change Impacts, Adaptation, Mitigation and Indigenous
 Peoples A Compendium of Case Studies. Darwin (Australia): United Nations University Traditional
 Knowledge Initiative.
- 40 Galvin, K.A., 2009: Transitions: pastoralists living with change. Anthropology, 38, pp. 185-198.
- García-Ruiz, J.M., López-Moreno, J.I., Vicente-Serrano, S.M., Lasanta–Martínez, T. & Beguería, S., 2011,
 Mediterranean water resources in a global change scenario, Earth-Science Reviews, 105(3–4), pp. 121 139.
- 43 Garrity, D.P., F.K. Akinnifesi, O.C. Ajayi, S.G. Weldesemayat, J.G. Mowo, A. Kalinganire, M. Larwanou and J.
- Bayala, 2010: Evergreen agriculture: a robust approach to sustainable food security in Africa. Food Security, 2,
 pp. 197-214.
- Gbetibou G., 2009, Understanding Farmers' Perceptions and Adaptations to Climate Change and Variability: The
 Case of the Limpopo Basin, South Africa. IFPRI Discussion Paper 00849. Washington DC, IFPRI.
- 48 GEF Evaluation Office (2011) Evaluation of the Special Climate Change Fund. October 2011. Unedited version of
 49 final report, accessed on 5th April 2012 at
- 50 www.thegef.org/gef/sites/thegef.org/files/documents/eo_them_SCCF_unedited_final_report.pdf
- Gemenne, F, 2011a: Climate-induced population displacements in a 4°C+ world. Philosophical Transactions of the
 Royal Society of London A, 369, 182-195.
- 53 Gemenne, F., 2011b: Why the numbers don't add up: A review of estimates and Predictions of people displaced by
- 54 environmental changes. Global Environmental Change 21: Supplement 1, 41 49.

- 1 German, L., G.C. Schoneveld and D. Gumbo, 2011: The local social and environmental impacts of smallholder-2 based biofuel investments in Zambia. Ecology and Society, 16(4), pp.
- 3 Gething, Peter W., David L. Smith, Anand P. Patil, Andrew J. Tatem, Robert W. Snow & Simon I. Hay, 2012

Climate change and the global malaria recession. 465, 20: 342-345

- 4 5 Giannini, A., M. Biasutti, and M. M. Verstaete, 2008: A climate model-based review of drought in the Sahel: 6 desertification, the re-greening and climate change. Global and Planetary Change, 64, 119-128.
- 7 Giannini, A., M. Biasutti, I. M. Held and A. H. Sobel, 2008: A global perspective on African climate, Climatic 8 Change, 90, 359–383.
- 9 Giannini, A., R. Saravanan, and P. Chang, 2003: Oceanic forcing of Sahel rainfall on interannual to interdecadal 10 time scales. Science, 302, 1027-1030.
- 11 Gijsbers, H.J.M., J.J. Kessler, and M.K. Knevel, 1994: Dynamics and natural regeneration of woody species in 12 farmed parklands in the Sahel region (Province of Passore, Burkina Faso). Forest Ecology and Management, 64, 13 1-12.
- 14 Gilman, E. L.; Ellison, J.; Duke, N.C. and Field, C. 2008. Threats to mangroves from climate change and adaptation 15 options. Aquatic Botany 89 (2)237-250
- 16 Gimeno, L., A. Drumond, R. Nieto, R.M. Trigo, and A. Stohl, 2010: On the origin of continental precipitation. 17 Geophysical Research Letters, 37, L13804. doi:10.1029/2010GL043712.
- 18 Gleditsch, N.P., R. Nordås and I. Salehyan, 2007: Climate change and conflict: The migration link. International 19 Peace Academy. Coping with Crisis Series. New York: International Peace Academy.
- 20 Gleditsch, Nils Petter (1998) Armed conflict and the environment: A critique of the literature. Journal of Peace 21 Research 35(3): 381-400.
- 22 Godfray, H.C.J., J.R. Beddington, I.R. Crute, L. Haddad, D. Lawrence, J.F. Muir, J. Pretty, S. Robinson, S.M. 23 Thomas and C. Toulmin (2010). Food Security: The Challenge of Feeding 9 Billion People. Science, 24 327(5967): 812-818.
- 25 Godfray, H. C. J., Crute, I.R., Haddad, L., Lawrence, D., Muir, J. F., Nisbett, N., Pretty, J., Robinson, S., Toulmin, 26 C. & Whitely, R. (2010) The future of the global food system, Philosophical Transactions of the Royal Society 27 365.2769-2777
- 28 Godfrey, A., E. Le Roux-Rutledge, S. Cooke and M. Burton with L. Neville and E. Pauker, 2010. Africa Talks 29 Climate The public understanding of climate change in ten countries, London, BBC World Service Trust and 30 the British Council.
- 31 Goerner, A., Jolie, E. and Gloaguen, R. 2009: Non-climatic growth of the saline Lake Beseka, Main Ethiopian Rift. 32 Journal of Arid Environments, 73, 287-295.
- 33 Goldstone, Jack (2002) Population and Security: How demographic change can lead to violent conflict. Journal of 34 International Affairs 56(1): 3-21.
- 35 Gomez-Echeverri, L., 2010, National Funding Entities: Their Role in the Transition to a New Paradigm of Global 36 Co-operation on Climate Change, European Capacity Building Initiative, Oxford [available at 37 www.eurocapacity.org].
- 38 Gonzalez, P., 2001: Desertification and a shift of forest species in the West African Sahel. Climate Research, 17, 39 217-228.
- 40 Gonzalez, P., C. J. Tucker, and H. Sy, 2012: Tree density and species decline in the African Sahel attributable to 41 climate. Journal of Arid Environments, 78, 55-64.
- 42 Gonzalez, P., R.P. Neilson, J.M. Lenihan, and R.J. Drapek, 2010: Global patterns in the vulnerability of ecosystems 43 to vegetation shifts due to climate change. Global Ecology and Biogeography, 19, 755-768.
- 44 Good, S.P. and K.K. Caylor, 2011: Climatological determinants of woody cover in Africa. Proceedings of the 45 National Academy of Sciences of the USA, 108, 4902-4907.
- 46 Goreau, T.J. Hayes, R.L. and McClanahan T. 2000: Conservation of coral reefs after the 1998 global bleaching event. Conservation Biology, 14, 1-18. 47
- 48 Goulden, M., Conway, D., & PERSECHINO, A., 2009, Adaptation to climate change in international river basins in Africa: a review. Hydrological Sciences Journal 54(5): 805-828 49
- 50 Goulden, M., L.O. Naess, K. Vincent and W.N. Adger, 2009. Accessing Diversification, Networks and Traditional 51 Resource Management as Adaptations to Climate Extremes. In: Adapting to Climate Change: Thresholds,
- 52 Values, Governance [Adger, W.N., Lorenzoni, I. And K.O'Brien (eds.)]. Cambridge University Press.
- 53 Government of Nigeria, UNDP, Unicef and UNIDO (2009) Supporting Integrated and Comprehensive Approaches 54 to Climate Change Adaptation in Africa - Promoting an integrated approach to adaptation in Nigeria through

1 building the governance system, empowering children as change agents and demonstrating adaptation benefits 2 in the agricultural sector. Africa Adaptation Programme Project document. 3 Grab S. and A. Craparo, 2011: Advance of apple and pear tree full bloom dates in response to climate change in the 4 southwestern Cape, South Africa: 1973–2009, Agricultural and Forest Meteorology, 151, 406–413. 5 Grabherr, G., Gottfried, M., Pauli, H. (1994) Climate effects on mountain plants. Nature, 369, 448-449. 6 Gray, C. and Mueller, V., 2012: Drought and population mobility in rural Ethiopia, World Development 40 (1): 134 7 - 145 8 Gray, Clark (2011). Soil quality and human migration in Kenya and Uganda. Global Environmental Change 21(2): 9 421-430. 10 Green, D. and G. Raygorodetsky (2010). Indigenous knowledge of a changing climate. Climatic Change 100(2): 11 239-242. 12 Greene, A. M., A. Giannini, and S. E. Zebiak, 2009: Drought return times in the Sahel: a question of attribution. 13 Geophysical Research Letters, 36, L12701, 10.1029/2009GL038868. 14 Gregory, P.J. and J.S.I. Ingram, 2008: Climate change and the current 'food crisis'. Perspectives in Agriculture, 15 Veterinary Science, Nutrition and Natural Resources. Greve, M., A. M. Lykke, A. Blach-Overgaard, and J.-C. Svenning, 2011: Environmental and anthropogenic 16 17 determinants of vegetation distribution across Africa. Global Ecology and Biogeography, 20, 661-674. 18 Grimmer, A. 2011: Accretion versus bioerosion on the Maputaland reefs in South Africa – The major processes. 19 Unpublished MSc thesis, University of KwaZulu-Natal, 69 pp. 20 Groen, T.A., F. van Langevelde, C.A.D.M. van de Vijver, A.L. de Raad, J. de Leeuw, and H.H.T. Prins, 2011: A 21 continental analysis of correlations between tree patterns in African savannas and human and environmental 22 variables. Journal of Arid Environments, 75, 724-733. 23 Gruber, I., Kloos, J., Schopp, M., 2009. Seasonal water demand in Benin's agriculture. Journal of Environmental 24 Management 90, 196 - 205 25 Guinotte, J.M., Buddemeier, R.W. and Kleypas, J.A. 2003: Future coral reef habitat marginality: temporal and spatial effects of climate change in the Pacific basin. Coral Reefs, 22, 551-558. 26 27 Guthiga, P. & Newsham, A. 2011. Meteorologists Meeting Rainmakers: Indigenous Knowledge and Climate Policy 28 Processes in Kenya. Ids Bulletin-Institute of Development Studies, 42, 104-109, DOI 10.1111/j.1759-29 5436.2011.00228.x <Go to ISI>://000290273200012. 30 Haande, S., Rohrlack, T., Seymyalo, P., Brettum, P., Edvardsen, B., Lyche-Solheim, L., Sørensen, K. and Larsson, 31 P. 2011: Phytoplankton dynamics and cyanobacterial abundance in Murchison Bay of Lake Victoria (Uganda) 32 in relation to environmental conditions. Limnologica, 41, 20-29. 33 Hadley, C., D.A. Linzer, T. Belachew, A.G. Mariam, F. Tessema and D. Lindstrom, 2011: Household capacities, 34 vulnerabilities and food insecurity: shifts in food security in urban and rural Ethiopia during the 2008 food 35 crisis. Social Science & Medicine, 73, pp. 1534-1542. 36 Haglund, E., J. Ndjeunga, L. Snook, and D. Pasternak, 2011: Dry land tree management for improved household 37 livelihoods: Farmer managed natural regeneration in Niger. Journal of Environmental Management, 92, 1696-38 1705. 39 Halsnæs, K. and J. Verhagen, 2007: Development based climate change adaptation and mitigation - Conceptual 40 issues and lessons learned in studies in developing countries. In Mitigation and Adaptation Strategies for Global 41 Change, first published online <http://www.springerlink.com/content/102962> accessed 05/06/07, doi 42 10.1007/s11027-007-9093-6. 43 Hanafi, S., Mailhol, J.C., Poussin, J.C. & Zairi, A., 2011, Estimating water demand at irrigation scheme scales using 44 various levels of knowledge: applications in northern Tunisia, Irrigation and Drainage, Doi: 10.1002/ird.652 45 Hanff, E., M.H. Dabat and J. Blin, 2011: Are biofuels an efficient technology for generating sustainable 46 development in oil-dependent African nations? A macroeconomic assessment of the opportunities and impacts 47 in Burkina Faso. Renewable and Sustainable Energy Reviews, 15(5), pp. 2199-2209. 48 Hansen, J.W., S. Mason, L. Sun, L., A. Tall (2010). Review of seasonal climate forecasting for agriculture in sub-49 Saharan Africa. Experimental Agriculture (in press). 50 Hansen, J., R. Ruedy, M. Sato, and K. Lo. 2010. Global surface temperature change. Reviews of Geophysics, 48, 51 RG4004, 10.1029/2010RG000345. 52 Harmeling, S., S. Kreft, and S.C. Rai (2011) Institutions for adaptation: Towards an effective multi-level interplay. 53 Germanwatch and WWF International, available at www.germanwatch.org/klima/ad-inst.htm.

1 Hartmann, Betsy (2010) Rethinking climate refugees and climate conflict: rhetoric, reality and the politics of policy 2 discourse. Journal of International Development, 22 (2): 233-246. 3 Hartmann, I. and A. J. Sugulle (2009) The impact of climate change on pastoral societies of Somaliland. Candlelight 4 for Health, Education and Environment and Heinrich boll Foundation, November 2009. 5 Harvey, B. 2009. Indigenous Knowledges, Sustainable Development and the Environment: Implications for 6 Education and Capacity Building. In: Indigenous knowledges, development and education [J. Langdon (ed.)]. 7 Rotterdam, SENSE Publishers. 8 Hecky, R. E., Mugidde, R., Ramlal, P.S., Talbot, M.R. and Kling, G.W. 2010: Multiple stressors cause rapid 9 ecosystem change in Lake Victoria. Freshwater Biology, 55, 19-42. 10 Hegazy, A.K., M.A. Medany, H.F. Kabiel and M.M. Maez, 2008: Spatial and temporal projected distribution of four 11 crop plants in Egypt. Natural Resources Forum, 32, pp. 316-326. 12 Hein, L. and N. De Ridder, 2006: Desertification in the Sahel: A reinterpretation. Global Change Biology, 12, 751-13 758. 14 Hein, L., N. de Ridder, P. Hiernaux, R. Leemans, A. de Wit, and M. Schaepman, 2011: Desertification in the Sahel: 15 Towards better accounting for ecosystem dynamics in the interpretation of remote sensing images. Journal of 16 Arid Environments, 75, 1164-1172. 17 Held, I.M., T.L. Delworth, J. Lu, K.L. Findell, and T.R. Knutson, 2005: Simulation of Sahel drought in the 20th and 21st centuries. Proceedings of the National Academy of Sciences of the USA, 102, 17891-17896. 18 19 Hellmuth, M.E., Moorhead, A., Thomson, M.C., and Williams, J. (eds) (2007). Climate Risk Management in Africa: Learning from Practice. International Research Institute for Climate and Society (IRI), Columbia University, 20 21 New York, USA. 22 Heltberg, R., Siegel, P.B., and Jorgensen, S.L. (2009). "Addressing Human Vulnerability to Climate Change: 23 Towards a 'No-Regrets' Appproach", Global Environmental Change, 19, 89–99 24 Hély, C., L. Bremond, S. Alleaume, B. Smith, M.T. Sykes, and J. Guiot, 2006: Sensitivity of African biomes to 25 changes in the precipitation regime. Global Ecology and Biogeography, 15, 258-270. 26 Hemp, A. & Beck, E. (2001): Erica excelsa as a component of Mt. Kilimanjaro's forests. Phytocoenologia 31 (4): 27 449-475. 28 Hemp, A. (2005a): Climate change driven forest fires marginalizes the ice cap wasting on Mt. Kilimanjaro. Global 29 Change Biology 11: 1013-1023. 30 Hemp, A. (2005b): The impact of fire on diversity, structure and composition of Mt. Kilimanjaro's vegetation. In: 31 Spehn E., Liberman M., Körner C. (eds.), Land use change and mountain biodiversity, pp. 51-68. CRC Press, 32 Boca Raton. 33 Hemp, A. (2006a): The banana forests of Kilimanjaro. Biodiversity and conservation of the agroforestry system of 34 the Chagga Homegardens. Biodiversity and Conservation 15(4): 1193-1217. 35 Hemp, A. (2006b): Vegetation of Kilimanjaro: hidden endemics and missing bamboo. African Journal of Ecology 36 44: 305-328. 37 Hemp, A. (2009): Climate Change and its Impact on the Forests of Kilimanjaro. African Journal of Ecology, 47 (1) 38 3-10. 39 Hemp, A., C. Lambrechts, and C. Hemp. (in press). Global trends and Africa. The case of Mt. Kilimanjaro. (UNEP, 40 Nairobi). 41 Hemp, C., Hemp, A. (2008): The Chagga Homegardens on Kilimanjaro. Diversity and refuge function for 42 indigenous fauna and flora in anthropogenically influenced habitats in tropical regions under global change on Kilimanjaro, Tanzania. IHDP Update 2.2008: 12-17. 43 44 Hendrix, Cullen and Sarah Glaser (2007) Trends and triggers: Climate, climate change and civil conflict in Sub-45 Saharan Africa. Political Geography 26(6): 695-715. 46 Henry, Sabine, Schoumaker Bruno, Beauchemin Cris (2004a) The impact of rainfall on first-out migration: a multilevel event-history analysis in Burkina Faso. Population and Environment 25 (5): 423–460. 47 48 Henry, Sabine, V. Piche, D. Ougedrago, E. Lambin (2004b) Descriptive analysis of the individual migratory 49 pathways according to environmental typologies. Population and Environment 25: 397-422 50 Hertel, T.W., M.B. Burke and D.B. Lobell, 2010: The poverty implications of climate-induced crop yield changes 51 by 2030. Global Environmental Change, 20(4), pp. 577-585. 52 Heubes, J., I. Kühn, K. König, R. Wittig, G. Zizka, and K. Hahn, 2011: Modelling biome shifts and tree cover 53 change for 2050 in West Africa. Journal of Biogeography, 38, 2248-2258.

1 Heumann, B.W., J.W. Seaquist, L. Eklundh, and P. Jonsson, 2007: AVHRR derived phenological change in the 2 Sahel and Soudan, Africa, 1982-2005. Remote Sensing of Environment, 108, 385-392. 3 Hewitson B.C., 2006: The Development of Regional Climate Change Scenarios for Sub-Saharan Africa, In: A Final 4 Report Submitted to Assessments of Impacts and Adaptations to Climate Change (AIACC), Project No. AF 07 5 [The International START Secretariat], University of Cape Town, South Africa, pp 92. 6 Hewitson, B.C. and Crane, R.G. 2006: Consensus between GCM climate change projections with empirical 7 downscaling: precipitation downscaling over South Africa. International Journal of Climatology, 26 (10), 1315-8 1337. 9 Hiernaux, P., L. Diarra, V. Trichon, E. Mougin, N. Soumaguel, and F. Baup, 2009: Woody plant population 10 dynamics in response to climate changes from 1984 to 2006 in Sahel (Gourma, Mali). Journal of Hydrology, 11 375.103-113. 12 Hirsch Hadorn, G., H. Hoffmann-Riem, S. Biber-Klemm, W. Grossenbacher, D. Joye, C. Pohl, U. Wiesmann und E. 13 Zemp, 2008. The Emergence of Transdisciplinarity as a Form of Research», in Hirsch Hadorn, G., H. 14 Hoffmann-Riem, S. Biber-Klemm, W. Grossenbacher, D. Joye, C. Pohl, U. Wiesmann und E. Zemp (eds.) 15 Handbook of Transdisciplinary Research. Dordrecht, Springer, 19-39. 16 Hitchcock, R. 2009. From Local to Global: Perceptions and Realities of Environmental Change among Kalahari 17 San. In: Anthropology & Climate Change: From Encounters to Actions [M. Nuttal & S. Crate (eds.)]. Walnut 18 Creek. US: Left Coast Press. 19 Hockey, P. A. R., and G. F. Midgley, 2009: Avian range changes and climate change: a cautionary tale from the 20 Cape Peninsula. Ostrich, 80, 29-34. 21 Hockey, P. A. R., C. Sirami, A. R. Ridley, G. F. Midgely, and H. A. Babiker, 2011: Interrogating recent range 22 changes in South African birds: confounding signals from land use and climate change present a challenge for 23 attribution. Diversity and Distributions, 17, 254-261. 24 Hoegh-Guldberg, O., Mumby, P.J., Hooten, A.J., Steneck, R.S., Greenfield, P., Gomez, E., Harvell, C.D., Sale, P.F., 25 Edwards, A.J., Caldeira, K., Knowlton, N., Eakin, C.M., IglesiasPrieto, R., Muthiga, N., Bradbury, R.H., Dubi, 26 A. and Hatziolos, M.E. 2007: Coral reefs under rapid climate change and ocean acidification. Science, 318, 27 1737-1742. 28 Hoerling, M., J. Hurrell, J. Eischeid, and A. Phillips, 2006: Detection and attribution of Twentieth-Century northern 29 and southern African rainfall change. Journal of Climate, 19, 3989-4008. 30 Hoffman M.T., M. D. Cramer, L. Gillson and M. Wallace, 2011: Pan evaporation and wind run decline in the Cape 31 Floristic Region of South Africa (1974–2005): implications for vegetation responses to climate change, 32 Climatic Change, DOI 10.1007/s10584-011-0030-z 33 Hope, K, 2011: Climate Change in the Context of Urban Development in Africa in B. Yuen, and A. Kumssa: 34 Climate Change and Sustainable Urban Development in Africa and Asia, Springer, Dordrecht, Heidelberg, 35 London, New York, 37-56. 36 Hope, Sr., K.R., 2009: Climate change and poverty in Africa. Int.J.Sustainable Dev.World Ecol., 16, 451-461. 37 Howells, M.I.; Alfstad, T.; Victor, D.G.; Goldstein, G.; Remme, U. 2005. A model of household energy services in a low-income rural African village. Energy Policy, 33(14) 1833-1851 38 39 Hudson, D.A. & Jones, R.G. (2002) Regional climate model simulations of present day and future climates of 40 Southern Africa. Technical Note 39, Hadley Centre, Bracknell, 42 pp. 41 Humphrey, J., 2007: The supermarket revolution in developing countries: tidal wave or tough competitive struggle? 42 Journal of Economic Geography 7, 433-450. 43 Hulme M., R. Doherty and T. Ngara, 2001: African climate change: 1900–2100. Climate Research 17(2): 145–168. Hunde, M. (2012) Integrating community based disaster risk reduction and climate change adaptation into local 44 45 development planning. Presentation at Sixth international Conference on community-based Adaptation, 46 Vietnam, 16th -22nd April 2012, abstract available at http://pubs.iied.org/pdfs/G03350.pdf 47 Huntingford, C., Lambert, F.H., Gash, J.H.C., Taylor, C.M. & Challinor, A.J. (2005) Aspects of climate change 48 prediction relevant to crop productivity. Philosophical Transactions of the Royal Society of London Series B -49 Biological Sciences, 360, 1999-2009. 50 Huq, S. (2011) Improving information for community-based adaptation. IIED Opinion: Lessons from adaptation in 51 practice, October 2011. London: IIED. Ibrahimi, M.K., Miyazaki, T. & Nishimura, T., 2010, A high measurement frequency based assessment of shallow 52 53 groundwater fluctuations in Metouia Oasis, South Tunisia, Hydrological Research Letters, 4(0), pp. 75-9.

1	IDMC/Internal Displacement Monitoring Centre, 2011: Displacement due to natural hazard-induced disasters,
2	Global estimates for 2009-2010. IDCM, 30pp.
3	IDRC 2010. Improving Accessibility and Usability of Seasonal Forecasts for Food Security in Africa: Lessons from
4	CCAA Participatory Action Research Projects. International Development Research Centre.
5	IFAD, 2010: Rural Poverty Report 2011. New Realities, New Challenges: New Opportunities for Tomorrow's
6	Generation, IFAD, Rome, .
7	Ifejika Speranza, C., 2010. Resilient adaptation to climate change in African agriculture. Bonn: Deutsches Institut
8	für Entwicklungspolitik / German Development Institute.
9	Ifejika Speranza, C., B. Kiteme, et al. (2010). Indigenous knowledge related to climate variability and change:
10	insights from droughts in semi-arid areas of former Makueni District, Kenya. Climatic Change 100(2): 295-315.
11	Iglesias, A., Mougou, R., Moneo, M. & Quiroga, S., 2010, Towards adaptation of agriculture to climate change in
12	the Mediterranean, Regional Environmental Change 11(Suppl. 1) S159-166.
13	Iglesias-Rodriguez, M.D., Halloran, P.R., Rickaby, R.E.M., Hall, I.R., Colmenero-Hidalgo, E., Gittins, J.R., Green,
14	D.R.H., Tyrrell, T., Gibbs, S.J., von Dassow, P., Rehm, E., Armbrust, E.V. and Boessenkool, K.P. 2008:
15	Phytoplankton calcification in a high-CO2 world. Science, 320, 336-340.
16	IIED (2011a). "Adapting agriculture with traditional knowledge," Briefing 2011, International Institute for
17	Environment and Development, London, England.
18	IIED (2011b) 'Improving leadership on climate change'. IIED Reflect and Act Publication, March 2011. Available
19	at http://pubs.iied.org/pdfs/G03110.pdf
20	ILO, 2011, Global Employment Trends 2011: The Challenge of Jobs Recovery, ILO, Geneva
21	International Rivers Network (2007), Before the Deluge: Coping with Floods in a Changing Climate. Second
22	Annual Dams, Rivers and People report. http://www.internationalrivers.org/node/517
23	Intergovernmental Panel on Climate Change (IPCC), 2001: Climate change: the scientific basis. In: Houghton JT,
24	Ding Y, Griggs DJ, Noguer MP, van der Linden J, Xiaosu D, editors. Contribution of working group I to the
25	third assessment report of the IPCC, Cambridge University Press, Cambridge.
26	Interim Technical Report no.5 « Analysis of adaptation modalities to the effects of climate change on health: the
27	case of zoonotic cutaneous leishmaniasis in Tunisia]. Rapport technique n°5 du projet de recherche
28	ATCT/ONMNE/CRDI « Analyse des modalités d'adaptation aux effets sur la santé des changements
29 30	climatiques : Cas de la leishmaniose cutanée zoonotique en Tunisie ». IOM (ed.), 2008: Migration and climate change.
31	IPCC 2007: Climate Change 2007: The Physical Science Basis. Contribution of Working Group I to the Fourth
32	Assessment Report of the Intergovernmental Panel on Climate Change (eds Solomon, S., D. Qin, M. Manning,
33	Z. Chen, M. Marquis, K.B. Averyt, M. Tignor and H.L. Miller), 996 pp. Cambridge University Press,
34	Cambridge UK and New York, NY, USA.
35	IPCC, 2001. Climate change 2001: Impacts, Adaptation and Vulnerability. Summary for Policy Makers. Geneva,
36	WMO.
37	IPCC, 2007. Climate Change 2007: Impacts, Adaptation and Vulnerability. Fourth Assessment Report and
38	Summary for Policymakers. Geneva, IPCC.
39	IPCC, 2007a. Climate Change 2007: Impacts, Adaptation and Vulnerability. In: Parry, M.L., Canziani, O.F.,
40	Palutikof, J.P., van der Linden, P.J., Hanson, C.E. (Eds.), Contribution of Working group II to the Fourth
41	Assessment Report of the Intergovernmental Panel on Climate Change. Cambridge University Press,
42	Cambridge.
43	IPCC, 2007b. Climate change 2007: the physical science basis. In: Solomon, S., Qin, D., Manning, M., Chen, Z.,
44	Marquis, M., Averyt, K.B., Tignor, M., Miller, H.L. (Eds.), Contribution of Working Group I to the Fourth
45	Assessment Report of the Intergovernmental Panel on Climate Change. Cambridge University Press,
46	Cambridge.
47	IRI (2009). "Index insurance and climate risk: Prospects for development and disaster management," Climate and
48	Society No.2, The International Research Institute for Climate and Society, USA.
49 50	Jackson, M.C, L. Johansen, C.Furlong, A.Colson and K.F Sellers, 2010: Modelling the Effect of Climate Change on
50 51	Prevalence of Malaria in Western Africa. Statistica Neerlandica : 64 (4), 388-400.
51 52	Jäger, J., Frühmann, J., Grünberger, S. & Vag, A. 2009: EACH-FOR synthesis report. Budapest, Hungary: EACH-FOR.
52 53	Jansen, C. C. and N. W. Beebe, 2010: The Dengue Vector Aedes Agypti: What Comes Next. Microbes and Infection,
54	12(4), 272-279.

- Jaramillo, J., E. Muchugu, F.E. Vega, A. Davis, C. Borgemeister and A. Chabi-Olaye, 2011: Some like it hot: the
 influence and implications of climate change on coffee berry borer (Hypothenemus hampei) and coffee
 production in East Africa. PLoS ONE, 6(9), e24528.
- Jarvis, A., J. Ramirez-Villegas, B. V. Herrera Campo and C. Navarro-Racines, 2012: Is cassava the answer to
 African climate change adaptation? Tropical Plant Biology, 5(1), pp. 9-29.
- 6 Jennings, S. & Magrath, J. 2009. What Happened to the Seasons? Oxfam Research Reports. Oxford: Oxfam.
- Jetz, W., Wilcove, D.S., Dobson, A.P. (2007) Projected impacts of climate and land-use change on the global
 diversity of birds. PLoS Biology, 5, 1211-1219.
- Jones, L. and E. Boyd, 2011. Exploring social barriers to adaptation: Insights from Western Nepal. Global
 Environmental Change, 21(4), 1262–1274.
- Jones, L., 2011. Social Barriers to Adaptation: Exploring implications and identifying options for adaptation Policy
 across the SADC Region. In: Masters, L. and L. Duff, (eds.), Overcoming barriers to climate change adaptation:
 Implementation in Southern Africa. Africa Institute of South Africa, Pretoria
- Jones, L., E. Ludi and S. Levine. 2010, Towards a characterisation of adaptive capacity: a framework for analysing
 adaptive capacity at the local level. Background Note. London, ODI.
- Jones, P.G. and P.K. Thornton, 2009: Croppers to livestock keepers: livelihood transitions to 2050 in Africa due to
 climate change. Environmental Science & Policy, 12(4), pp. 427-437.
- Jones L. 2010. Overcoming social barriers to adaptation. Overseas Development Institute, Background Note, July
 2010. <u>www.odi.org.uk</u>.
- Kabubo-Mariara, J., 2008: Climate change adaptation and livestock activity choices in Kenya: an economic analysis.
 Natural Resources Forum, 32, pp. 131-141.
- Kalame, F., Luukkanen, O., Kanninen, M., 2011. Making the National Adaptation Programme of Action (NAPA)
 More Responsive to the Livelihood Needs of Tree Planting Farmers, Drawing on Previous Experience in
 Dryland Sudan. Forests 2, 948–960
- Kandji, S.T., L. Verchot, and J. Mackensen, 2006: Climate Change and Variability in the Sahel Region: Impacts and
 Adaptation Strategies in the Agricultural Sector. United Nations Environment Programme, Nairobi, Kenya.
- Karlberg, L., J. Rockström, J.G. Annandale and J.M. Steyn, 2007: Low-cost drip irrigation a suitable technology
 for southern Africa? An example with tomatoes using saline irrigation water. Agricultural Water Management,
 89, pp. 59-70.
- Karley, N.K., 2009. Flooding and physical planning in urban areas in west Africa: Situational analysis of Accra,
 Ghana. Theoretical and Empirical researches in urban Management 31, 25-41.
- Karsenty, A. and Pirard, R. 2007. Changement climatique: faut-il récompense la <déforestation évitée>? Natures
 Sciences Sociétés 15, 357-369.
- Kaser, G., Hardy, D. R., Mölg, T., Bradley, R. S., & Hyera, T. M. (2004): Modern glacier retreat on Kilimanjaro as
 evidence of climate change: Observations and facts. Int. J. Climatol. 24, pp. 329–339.
- Kassam, A., T. Friedrich, R. Derpsch, R. Lahmar, R. Mrabet, G. Basch, E.J. González-Sánchez and R. Serraj, 2012:
 Conservation agriculture in the dry Mediterranean climate. Field Crops Research, 132, pp. 7-17.
- Kebede, A. S., Brown, S., Nicholls, R. J. (2010). Synthesis Report: The Implications of Climate Change and Sea Level Rise in Tanzania The Coastal Zones. Report submitted to SEI, 32 pp., 24 fig., 2 tab.
- 40 Kebede, A. S., Nicholls, R. J. (2011). Population and Assets Exposure to Coastal Flooding in Dar es Salaam
- (Tanzania): Vulnerability to Climate Extremes. Report siûbmitted to Global Climate Adaptation Partnership
 (GCAP), 26 pp., 10 fig., 7 tab.
- Kebede, A. S., Nicholls, R. J., Hanson, S., Mokrech, M. (2012). Impacts of Climate Change and Sea-Level Rise: A
 Case Study of Mombasa. J. Coastal Res., vol. 28(1A), 8-15, 9 fig., 10 tab.
- Kerrou, J., Renard, P. & Tarhouni, J., 2010, Status of the Korba groundwater resources (Tunisia): observations and
 three-dimensional modelling of seawater intrusion, Hydrogeology Journal, 18(5), pp. 1173-90.
- Kim, U., & Kaluarachchi, K.K., 2009, Climate change impacts on water resources in the upper Blue Nile river basin,
 Ethiopia. Journal of the American Water Resources Association 45(6): 1361-1378
- Kimbowa, R.; Mwayafu, D.M. and Harriet, S. 2011. REDD+ and adaptation to climate change in East Africa.
 REDD-net. Network for equity in forest climate policy..
- Kimutai, P. Kamau Ngure, W. Kiprotich Tonui, M. Muita Gicheru and Lydia Bonareri Nyamwamu. Leishmaniasis
 in Northern and Western Africa: a Review. Afr. J. Infect. Dis. (2009) 3(1): 14 25
- Kingsford, R.T.; Biggs, H.C.; Pollard, S.R. 2011. Strategic Adaptive Management in freshwater protected areas and
 their rivers. Biological Conservation, Volume 144, Issue 4, April 2011, Pages 1194-1203

- Kingston, D.G. & Taylor, R.G., 2010, Sources of uncertainty in climate change impacts on river discharge and
 groundwater in a headwater catchment of the Upper Nile Basin, Uganda, Hydrology and Earth System
 Sciences, 14(7), pp. 1297-308.
- Kithiia, J (2011). Climate change risk responses in East African cities: need, barriers and opportunities. Current
 Opinion in Environmental Sustainability 3:176–180.
- Kithiia, J. and A. Lyth (2011). Urban wildscapes and green spaces in Mombasa and their potential contribution to
 climate change adaptation and mitigation. Environment and Urbanization 23(1): 251–265.
- Kithiia, J. and R. Dowling (2010). An integrated city-level planning process to address the impacts of climate
 change in Kenya: The case of Mombasa. Cities 27: 466-475.
- Klein R., S. Eriksen, L. Naess, A. Hammill, T. Tanner, C. Robledo and L. O'Brien, 2007. Portfolio screening to
 support the mainstreaming of adaptation to climate change into development assistance. Climatic Change 84(1),
 23–44.
- 13 Klempa, B., 2009: Hantaviruses and Climate Change. Clinical Microbiology and Infection, 15(6),518-523.
- Kleypas, J.A., Buddemeier, R.W., Archer, D., Gattuso, J.P., Langdon, C. and Opdyke, B.N. 1999b: Geochemical
 consequences of increased atmospheric carbon dioxide on coral reefs. Science, 284, 118-120.
- Kleypas, J.A., McManus, J.W. and Menez, L.A.B. 1999a: Environmental limits to coral reef development: where do
 we draw the line? American Zoologist, 39,146–159.
- Kniveton D.R., R. Layberry, C. J. R. William and M. Peck, 2009: Trends in the start of the wet season over Africa,
 International Journal of Climatology, 29: 1216–1225.
- Knowler, D. and B. Bradshaw, 2007. Farmers' adoption of conservation agriculture: A review and synthesis of
 recent research. Food Policy, 32(1), 25-48.
- Kolmannskog, V., 2010: Climate change, human mobility, and protection: Initial evidence from Africa. Surv.Q., 29, 103-119.
- Körner C (2003) Alpine Plant Life. Functional Plant Ecology of High Mountain Ecosystems. Springer, Berlin Heidelberg, 344 pp.
- Kotir, J.H., 2010: Climate change and variability in Sub-Saharan Africa: a review of current and future trends and
 impacts on agriculture and food security. Environ.Dev.Sustainability, 1-19.
- Kremen, C.; Niles, J. O.; Dalton, M. G.; Daily, G. C.; Ehrlich, P. R.; Fay, J. P.; Grewal, D. and Guillery, R.P. 2000.
 Economic incentives for rain forest conservation across scales. Science 288 1828-1832
- Krief, S., Hendyc, E.J., Fine, M., Yamd, R., Meibom, A., Foster, G.L. and Shemesh, A. 2010: Physiological and
 isotopic responses of scleractinian corals to ocean acidification. Geochimica et Cosmochimica Acta, 74, 4988–
 5001.
- Krishnamurty, J. (2011). "Employment policies and disaster risk reduction". Background Paper prepared for the
 2011 Global Assessment Report on Disaster Risk Reduction. Geneva, Switzerland: UNISDR
- Kronik, J. & Verner, D. 2009. The Role of Indigenous Knowledge in Crafting Adaptation and Mitigation Strategies
 for Climate Change in Latin America. In: Social Dimensions of Climate Change: Equity and Vulnerability in a
 Warming World [R. Mearns & A. Norton (eds.)]. Washington D.C.: World Bank.
- Kuffner, I.B., Andersson, A.J., Jokiel, P.L., Rodgers, K.S. and Mackenzie, F.T. 2008: Decreased abundance of
 crustose coralline algae due to ocean acidification. Nature Geoscience, 1, 114-11.
- 40 Kuku, T.A. (2009) SOLAR ENERGY FOR THE SOCIO-ECONOMIC DEVELOPMENT OF THE NIGERIAN
- 41 NATION. Presented at FUTO Alternative Energy 2009 Conference, Federal University of Technology, Owerri,
 42 30th March, 2009
- Kumar, N. and A.R. Quisumbing, 2011: Gendered Impacts of the 2007-08 Food Price Crisis: Evidence Using Panel
 Data from Rural Ethiopia. IFPRI Discussion Paper 01093, IFPRI Poverty, Health, and Nutrition Division,
 Washington, DC, USA, 24 pp.
- Kumssa, A. and J.F. Jones, 2010: Climate change and human security in Africa. Int.J.Sustainable Dev.World Ecol.,
 17, 453-461.
- Kundzewicz, Z.W. et al. 2007: Freshwater resources and their management. In, Climate Change 2007: Impacts,
 Adaptation and Vulnerability. Contribution of Working Group II to the Fourth Assessment Report of the
 Intergovernmental Panel on Climate Change [Parry M.L. et al. (eds.)]. Cambridge University Press, Cambridge,
- 51 UK, and New York, N.Y., U.S.A, 173-210 pp.
- 52 Kundzewicz, Z. (2011) "Comparative assessment: fact or fiction?" Paper to be presented at the Workshop
- 53 "Including long-term climate change in hydrologic design", held at the World Bank, Washington, D.C., USA,
- on November 21, 2011. Draft of 14 Nov. 2011. Accessed on 7 April 2012 at

- Kung'u, J.; Gichu, A. and Mugendi, D. 2011. Helping small scale tree farmers in Africa participate in carbon trade.
 World Soil Resources Reports (105) Rome: Food and Agriculture Organization of the United Nations (FAO)
 177-183
- Kuper, M., Bouarfa, S., Errahj, M., Faysse, N., Hammani, A., Hartani, T., Marlet, S., Zairi, A., Bahri, A., Debbarh,
 A., Garin, P., Jamin, J.-Y. & Vincent, B., 2009, A crop needs more than a drop: Towards a new praxis in
 irrigation management in North Africa, Irrigation and Drainage, 58(S3), pp. S231-9.
- 7 Kuuzegh, R.S., 2007: Ghana's experience at integrating climate change adaptation into national planning.
- 8 http://www.un.org/esa/sustdev/natlinfo/nsds/egm ClimateChange/ghana.pdf.
- Läderach, P, A. Eitzinger, O. Ovalle, J. Ramirez and A. Jarvis, 2010: Climate Change Adaptation and Mitigation in
 the Kenyan Coffee Sector. International Center for Tropical Agriculture, Cali, Colombia.
- Läderach, P., A. Eitzinger, A. Martinez and N. Castro, 2011a: Predicting the Impact of Climate Change on Cashew
 Growing Regions in Ghana and Cote d'Ivoire. CCAFS and CIAT, Cali, Colombia.
- Läderach, P, A. Eitzinger, A. Martinez and N. Castro, 2011b: Predicting the Impact of Climate Change on the
 Cocoa-Growing Regions in Ghana and Cote d'Ivoire. CCAFS and CIAT, Cali, Colombia.
- Läderach, P., A. Eitzinger, A. Martinez and N. Castro, 2011c: Predicting the Impact of Climate Change on Cotton
 Growing Regions in Ghana and Cote d'Ivoire. CCAFS and CIAT, Cali, Colombia.
- Lambrechts C, Woodley B, Hemp A., Hemp, C., Nnyiti, P. (2002) Aerial Survey of the Threats to Mt. Kilimanjaro
 Forests. UNDP, Dar es Salaam.
- Larson, A.M. 2011. Forest tenure reform in the age of climate change: lessons for REDD+. Global Environmental
 Change 21(2) 540-549
- Larwanou, M. and M. Saadou, 2011: The role of human interventions in tree dynamics and environmental
 rehabilitation in the Sahel zone of Niger. Journal of Arid Environments, 75, 194-200.
- Laube, W., B. Schraven and M. Awo, 2012: Smallholder adaptation to climate change: dynamics and limits in
 Northern Ghana. Climatic Change, 111(3), pp. 753-774.
- Le Houérou, H.N., 1984: Rain use efficiency: A unifying concept in arid-land ecology. Journal of Arid
 Environments, 7, 213-247.
- Lecocq, F. and Z. Shalizi, 2007: How Might Climate Change Affect Economic Growth in Developing Countries? A
 Review of the Growth Literature with a Climate Lens. The World Bank Development Research Group
 Sustainable Rural and Urban Development Team Policy, Research Working Paper 4315, 54pp.
- Leichenko, R.M. and K.L. O'Brien, 2008, Environmental Change and Globalization: Double Exposures. New York:
 Oxford University Press.
- Lericollais, A., 1989: La mort des arbres à Sob, en pays Sereer (Sénégal). In: Tropiques: Lieux et Liens [Benoît, A.,
 C. Blanc-Pamard, J.L. Chaléard, A. Dubresson, V. Lassailly-Jacob, J.M. Marchal, A.M. Pillet Schwartz, R.
 Pourtier, J.P. Raison, O. Olivier, and F. Pinton (eds.)]. Éditions ORSTOM, Paris, France.
- Levine S., E. Ludi and L. Jones, 2011. Rethinking Support for Adaptive Capacity to Climate Change. The Role of
 Development Interventions. Findings from Mozambique, Uganda and Ethiopia. London, ODI.
- Levine, S., 2011: The 2007/2008 food price acceleration in Namibia: an overview of impacts and policy responses.
 Food Security, 13 pp.
- 39 Levy, Marc (1995) Is the environment a national security issue? International Security 20 (2): 35-62.
- Lilleør, H.B. and K. Van den Broeck, 2011: Economic drivers on migration and climate change in LDCs. Global
 Environmental Change 21 (1): S70-S81.
- Liniger, H.P., R. Mekdaschi Studer, C. Hauert and M. Gurtner. 2011. Sustainable Land Management in Practice –
 Guidelines and Best Practices for Sub-Saharan Africa. TerrAfrica, World Overview of Conservation
- Approaches and Technologies (WOCAT) and Food and Agriculture Organization of the United Nations (FAO).
 Linnerooth-Bayer, K. Warner, K., Bals, C., Hoppe, P., Burton, I., Loster, T., and Haas, A. (2010). "Insurance
 mechanisms to help developing countries respond to climate change, Special issue on Climate Change and its
- 47 Economic Impact on Insurance", The Geneva Papers, 34, 381–400. doi:10.1057/gpp.2009.15
- Linthicum KJ, Anyamba A, Tucker CJ, Kelley PW, Myers MF, Peters CJ, 1999. Climate and satellite indicators
 to forecast Rift Valley fever epidemics in Kenya. Science 285: 397 400.
- 50 Liu, J., S. Fritz, C.F.A van Wesenbeeck, M. Fuchs, L. You, M. Obersteiner, H. Yang, 2008: A spatially Explicit
- Assessment of Current and Future Hotspots of Hunger in Sub-Saharan Africa in the Context of Global Change.
 Global and Planetary Change 2008; 64 (Issue-3-4), 222-235
 - Do Not Cite, Quote, or Distribute

1

2 P.J. Ericksen and D. Liverman, eds. Food Security and Global Environmental Change, Earthscan, London, UK, 3 pp. 3-24. 4 Lloyd SJ, R.S. Kovats, Z. Chalabi, 2011: Climate change, crop yields, and undernutrition: Development of a Model 5 to Quantify the Impact of Climate Scenarios on Child Undernutrition. Environ Health Perspect 6 doi:10.1289/ehp.1003311 7 LMDGP (2006) Main Report Lagos State Urban Upgrading Project Confirmation Survey. Lagos Metropolitan 8 Development and Governance Project (LMDGP). 9 Lobell, D.B. and Burke, M.B., 2010. On the use of statistical models to predict crop yield responses to climate 10 change. Agricultural and Forest Meteorology, 150(11): 1443-1452. 11 Lobell, D.B., Banziger, M., Magorokosho, C. and Vivek, B., 2011. Nonlinear heat effects on African maize as 12 evidenced by historical yield trials. Nature Clim. Change, 1(1): 42-45. 13 Lobell, D.B.; M. B. Burke; C. Tebaldi; M. D. Mastrandrea; W. P. Falcon, R. L. Naylor, 2008, Prioritizing climate 14 change adaptation needs for food security in 2030, Science, Vol. 319 (5863) pp. 607-610. 15 Lockwood, M. (2012) Adaptation policy, governance and politics in sub-Saharan Africa. IDS paper developed for 16 international symposium on the Governance of Adaptation, Amsterdam, 22-23 March 2012. 17 Lou, Y. and X.-Q. Zhao, 2010: A Climate-Based Malaria Transmission Model with Structured Vector Population. 18 SIAM Journal on Applied Mathematics ; 70(6) 2023-2044. 19 Lovett, J. C., Hemp, A. (2010): Is climate change making plants go up mountains? Frontiers of biography 2.1: 4-5. Ludi, E., L. Jones and S. Levine, 2012. Changing focus? How to take adaptive capacity seriously. Evidence from 20 21 Africa shows that development interventions could do more. Briefing Paper 71. London, ODI. 22 Lutz, W. and Samir, K.C., 2010. Dimensions of global population projections: What do we know about future 23 population trends and structures? Phiosophical Transactions of the Royal Sicety B, 365, 2779-2791. 24 Lwasa, S., 2010. Adapting urban areas in Africa to climate change: the case of Kampala. Current Opinion in 25 Environmental Sustainability, 2(3), 166-171. 26 Mabaso, M. L. H., I.Kleinschmidt, B.Sharp and T.Smith, 2007: El Niño Southern Oscillation (ENSO) and Annual 27 Malaria Incidence in Southern Africa. Transactions of the Royal Society of Tropical Medicine and 28 Hygiene.101(4), 326-330. 29 Macchi, M., G. Oviedo, S. Gotheil, K. Cross, A. Boedhihartono, C. Wolfangel, and M. Howell, 2008: Indigenous 30 and Traditional Peoples and Climate Change, Issues Paper, International Union for Conservation of Nature, 31 Gland. http://cmsdata.iucn.org/downloads/indigenous peoples climate change.pdf 32 MacDonald, A.M., R.C. Calow, D.M.J. MacDonald, W.G. Darling, and B.É.Ó. Dochartaigh, 2009: What impact 33 will climate change have on rural groundwater supplies in Africa? Hydrological Sciences Journal, 54(4), pp. 34 690-703. 35 Maddison, D., 2006. The perception of and adaptation to climate change in Africa. CEEPA. Discussion Paper No. 36 10. Centre for Environmental Economics and Policy in Africa. Pretoria, University of Pretoria. 37 Madzwamuse, M. 2010. Drowning voices: The climate discourse in South Africa. Policy Brief 05/2010, Henrich, Böll Stiftung, Cape Town. 38 39 Magadza, C.H.D. 2006: Kariba Reservoir: experience and lessons learned. Lakes and Reservoirs: Research and 40 Management, 11, 271-286. 41 Magadza, C.H.D. 2008: Limnology news from Zimbabwe. SILnews, 52, 12-13. Accessed at 42 www.limnology.org/news/silnews52.pdf on 12 October 2009. 43 Magadza, C.H.D. 2010: Environmental state of Lake Kariba and Zambezi River Valley: Lessons learned and not 44 learned. Lakes and Reservoirs: Research and Management, 15, 167-192. 45 Magadza, C.H.D. 2011: Indications of the effects of climate change on the pelagic fishery of Lake Kariba, Zambia-46 Zimbabwe. Lakes and Reservoirs: Research and Management, 16, 15-22. Mamouda, M. (2011) 'Africa's National Programmes of Adaptation'. Joto Africa, Issue 8, October 2011. 47 48 Manyatsi, A.M. and Hlophe, E.T.2010. Contribution of sale of firewood towards rural livelihood in Swaziland, and 49 its environmental sustainability. Current Research Journal of Social Sciences 2(4): 226-232, 2010 50 Maranz, S, 2009: Tree mortality in the African Sahel indicates an anthropogenic ecosystem displaced by climate 51 change. Journal of Biogeography, 36, 1181-1193. 52 Marchiori, L., Maystadt, J. and Schumacher, I., 2012: The impact of weather anomalies on migration in sub-Saharan 53 Africa, Journal of Environmental Economics and Management, In Press, Corrected Proof.

Liverman, D.M. and K. Kapadia (2010). Food systems and the global environment: An overview; in Ingram J.S.I.,

Marchiori, Luca, Jean-François Maystadt, Ingmar Schumacher (2011) The impact of climate variations on migration
 in sub-Saharan Africa. Paper Presented at CSAE 25th Anniversary Conference 2011: Economic Development
 in Africa, Oxford, UK

- Marongwe, L.S., K. Kwazira, M. Jenrich, C. Thierfelder, A. Kassam and T. Friedrich, 2011: An African success: the
 case of conservation agriculture in Zimbabwe. International Journal of Agricultural Sustainability, 9(1), pp.
 153-161.
- Martens, P., D. McEvoy, and C. Chang, 2009: The climate change challenge: linking vulnerability, adaptation, and
 mitigation. Current Opinion in Environmental Sustainability. 1, 14-18.
- Martínez-Vilalta, J.; Lloret, F. and Breshears, D. D. 2011. Drought-induced forest decline: causes, scope and
 implications. Biology Letters DOI: 10.1098/rsbl.2011.1059
- Martini, V., V.Chevalier, P. Ceccato, A. Anyamba, L. De Simone, J. Lubroth, S.De La Rocque and J. Domenech,
 2008: *The Impact of Climate Change on the Epidemiology and Control of Rift Valley Fever*. OIE Revue
 Scientifique et Technique : 27(2), 413-426.
- Marubini, F., Barnett, H., Langdon, C. and Atkinson, M.J. 2001: Dependence of calcification on light and carbonate
 ion concentration for the hermatypic coral Porites compressa. Marine Ecology Progress Series, 220, 153-162.
- Mash, R. 2009 : Climate change and the health profession in South Africa. South Africa Family Practice 51 (5), 404 407.
- Masike S, Urich P, 2008. Vulnerability of traditional beef sector to drought and the challenges of climate change:
 The case of Kgatleng District, Botswana. Journal of Geography and Regional Planning 1, 12-18.
- Mason, N.M., T.S. Jayne, A. Chapoto and C. Donovan, 2011: Putting the 2007/2008 global food crisis in longer term perspective: trends in staple food affordability in urban Zambia and Kenya. Food Policy, 36(3), pp. 350 367.
- Mather, A. A. (2007). Linear and non linear sea level changes at Durban, South Africa. South Afr. J. Science, 103,
 509-512, 4 fig., 1 tab., 1 fig. supp.
- Mather, A. A., Garland, G. G., Stretch, D. D. (2009). Southern African sea levels: corrections, influences and trends.
 Afr. J. Marine Science, Grahamstone, 31(2), 145-156, 5 fig., 9 tab.
- Matondo, J.I. 2010: Adaptation options to climate change and variability on the water resources in Africa.
 Proceedings of the Second Science with Africa Conference, 207 pp.
- Mazvimavi D., 2010: Investigating changes over time of annual rainfall in Zimbabwe, Hydrology and Earth System
 Sciences, 14, 2671–2679.
- McClanahan, T.R. and Maina, J. 2003: Response of coral assemblages to the interaction between natural
 temperature variation and rare warm-water events. Ecosystems, 6, 551–563.
- McClanahan, T.R., Ateweberhan, M., Graham, N.A.J., Wilson, S.K. Ruiz Sebastián, C., Guillaume, M.M.M. and
 Bruggemann J. H. 2007: Western Indian Ocean coral communities: bleaching responses and susceptibility to
 extinction. Marine Ecology Progress Series, 337, 1–13.
- Mcclanahan, T.R., Cinner, J.E., Graham, N.A.J., Daw, T.M., Maina, J., Stead, S.M., Wamukota, A., Brown, K.,
 Venus, V. and Polunin N.V.C. 2009: Identifying reefs of hope and hopeful actions: Contextualizing
 environmental, ecological, and social parameters to respond effectively to climate change. Conservation
 Biology, 23, 662–671.
- McDonald, R.E., Bleaken, D.G., Cresswell, D.R., Pope, V.D. & Senior, C.A. (2005) Tropical storms: representation
 and diagnosis in climatemodels and the impacts of climate change. Climate Dynamics, 25, 19-36.
- McFerson, Hazel M. "Poverty among women in Sub-Saharan Africa: A review of selected issues." Journal of
 International Women's Studies 11 (2008): 50-72.
- McGranahan, G., Mitlin, D., Satterthwaite D., Tacoli, C. and Turok, I. (2009) Africa's urban transition and the role
 of regional collaboration. Human Settlements Working Paper Series Theme, working paper 5.
- McGregor, J., 1994: Climate Change and involuntary migration: implications for food security. Food Policy 19(2),
 120-132.
- McInerey-Lankford, S., 2009: Climate Change and Human Rights: An Introduction to Legal Issues. Harvard
 Environmental Law Review, 33, 431-437.
- 50 McLeman, R. and B. Smit, 2006: Migration as an adaptation to climate change. Climatic Change 76(1-2), 31-53.
- McMahon, S.M.; Parker, G.G. and Miller, D.R. 2010. Evidence for a recent increase in forest growth. PNAS 107 (8)
 3611–3615
- 53 McManus, J.W. 1997: Tropical marine fisheries and the future of coral reefs: a brief review with emphasis on
- 54 Southeast Asia. Coral Reefs, 16, Suppl. S121-S127.

- 1 McMichael, A. J., S.Friel, A. Nyong and C.Corvalan, 2008: Global Environmental Change and Health: Impacts, inequalities, and the health sector, BMJ: 336(7637), 191-194.
- 2
- 3 Meehl, G. A., and C. Covey, T. Delworth, M. Latif, B. McAvaney, J. F. B. Mitchell, R. J. Stouffer, and K. E. 4 Taylor. 2007. The WCRP CMIP3 multimodel dataset: a new era in climate change research. Bulletin of the 5 American Meteorological Society, 88, 1383-1394.
- 6 Meijknecht, A., 2001: Towards International Personality: The Position of Minorities and Indigenous Peoples in 7 International Law. Antwerp, Groningen, Oxford. Intersentia.
- 8 Mertz, O., C. Mbow, A. Reenberg, and A. Diouf, 2009: Farmers' perceptions of climate change and agricultural 9 adaptation strategies in rural Sahel. Journal of Environmental Management, 43, 804-816.
- 10 Metzger, M.J., Rounsevell, M.D.A., Acosta-Michlik, L., Leemans, R. and Schröter, D. 2006. The vulnerability of 11 ecosystem services to land use change. Agriculture, Ecosystems & Environment 114: 69-85.
- 12 Middleton, N.J., Stringer, L., Goudie, A.S. and Thomas D.S.G., 2011. The forgotten billion UNEP: Bonn.
- 13 Min, S.-K., and A. Hense, 2007: A Bayesian assessment of climate change using multimodel ensembles. Part II: 14 regional and seasonal mean surface temperatures. Journal of Climate, 20, 2769-2790.
- 15 Minten, B., Randrianarison, L., & Swinnen, J. F. M. (2009) Global retail chains and poor farmers: Evidence from 16 Madagascar, World Development Review 37 (11) 1728-1741
- 17 Mitchell, T.D. and P.D. Jones, 2005: An improved method of constructing a database of monthly climate 18 observations and associated high-resolution grids. International Journal of Climatology, 25, 693-712.
- 19 Mkutu, K. A. (2008) Guns and governance in the Rift Valley: Pastoralist conflict and small arms. Oxford: Indiana 20 University Press.
- 21 Moench, M. (2011) Aren't we all vulnerable: why do vulnerability analysis? IIED Opinion: Lessons from adaptation 22 in practice, November 2011. London: IIED. (GL)
- 23 Mölg, T, Cullen, N. J., Hardy, D. R., Kaser, G., & Klok, L. (2008): Mass balance of a slope glacier on Kilimanjaro 24 and its sensitivity to climate. Int. J. Climatol. 28, pp. 881-892.
- 25 Mölg, T., Cullen N.J., Hardy, D.R., Winkler, M., & Kaser, G. (2009b?): Quantifying climate change in the tropical 26 mid-troposphere over East Africa from glacier shrinkage on Kilimanjaro. J. Climate, in press. DOI: 27 10.1175/2009JCLI2954.1
- 28 Mölg, T., Cullen, N.J., & Kaser, G. (2009a): Solar radiation, cloudiness and longwave radiation over low-latitude 29 glaciers: Implications for mass balance modelling. J. Glaciol. 55, 292–302.
- 30 Mölg, T., Großhauser, M., Hemp, A., Hofer, M. & Marzeion, B. (2012): Limited forcing of glacier loss through 31 land-cover change on Kilimanjaro. Nature Climate Change: DOI: 10.1038/NCLIMATE1390.
- 32 Mortimore, M. 2010. Adapting to drought in the Sahel: Lessons for climate change. WIRES Climate Change, 1(1): 33 134-143.
- 34 Morton and Mousseau. (2010). "Addressing chronic food insecurity in the Horn of Africa: Good practice identified, 35 but commitment needed", Policy Brief, The Regional Learning and Advocacy Project (REGLAP), UK.
- 36 Mosha, A., 2011: Climate Change in the Context of Urban Development in Africa. In B. Yuen, and A. Kumssa: 37 Climate Change and Sustainable Urban Development in Africa and Asia, Springer, Dordrecht, Heidelberg, 38 London, New York, pp. 69-102.
- 39 Moser, S.C., and J.A. Ekstrom. 2010. A framework to diagnose barriers to climate change adaptation. PNAS, 40 December 21, 107 (51): 22026-31.
- 41 Moss, B. 2010: Climate change, nutrient pollution and the bargain of Dr Faustus. Freshwater Biology, 55, 175-187.
- 42 Mougou, R., Mansour, M., Iglesias, A., Chebbi, R.Z. & Battaglini, A., 2011, Climate change and agricultural 43 vulnerability: a case study of rain-fed wheat in Kairouan, Central Tunisia, Regional Environmental Change, 44 11(S1), pp. 137-42.
- 45 Moustadraf, J., Razack, M. & Sinan, M., 2008, Evaluation of the impacts of climate changes on the coastal Chaouia 46 aquifer, Morocco, using numerical modeling, Hydrogeology Journal, 16(7), pp. 1411-26.
- Moyo, D.,2009, Dead aid: Why aid is not working and how there is a better way for Africa, London, Macmillan. 47
- Mukheibir, P and G. Ziervogel (2007). Developing a Municipal Adaptation Plan (MAP) for climate change: the city 48 49 of Cape Town. Environment and Urbanization 19(1): 143-158.
- 50 Mukheibir, P. 2007: Possible climate change impacts on large hydroelectricity schemes in Southern Africa. Journal 51 of Energy in Southern Africa, 18, 4-9.
- 52 Mwang`ombe, A., W. Ekaya, W. Muiru, V. Wasonga, W. Mnene, P. Mongare and S. Chege, 2011. Livelihoods
- 53 under Climate Variability and Change: An Analysis of the Adaptive Capacity of Rural Poor to Water Scarcity
- 54 in Kenya's Drylands. Journal of Environmental Science and Technology, 4(4), 403-410.

1	Mwaura, P. 2008. Indigenous Knowledge in Disaster Management in Africa. Nairobi: United Nations Environment
2 3	Programme. Mwendera, M. 2010: Situation Analysis for Water and Wetlands Sector in Eastern and Southern Africa.
4	International Union for Conservation of Nature (IUCN), Nairobi, Kenya, 50-51 pp.
5	Naess,L.O., E. Polack and B. Chinsinga (2011) Bridging Research and Policy Processes for Climate Change
6	Adaptation. IDS Bulletin Volume 42 Number 3 May 2011.
7	Naidu, S., Hounsome, R., Tyer, K. (2006). Climatic futures for Durban: revised report. Prepared for Ethekwini
8	municipality. Roberts, D., Mather, A., Maganlal, M. (eds). 222 pp., 29 fig., 6 tab., 4 app.
9	Nakakaawa, C.A.; Vedeld, P.O. and Aune, J.B. 2011. Spatial and temporal land use and carbon stock changes in
10	Uganda: implications for future REDD strategy. Mitigation and Adaptation Strategies for Global Change 16(1)
11	25-62.
12	Nakićenović, N., J. Alcamo, G. Davis, B. de Vries, J. Fenhann, S. Gaffin, K. Gregory, A. Grübler, T.Y. Jung, T.
13	Kram, E. Lebre la Rovere, L. Michaelis, S. Mori, T. Morita, W. Pepper, H. Pitcher, L. Price, K. Riahi, A.
14	Roehrl, H.H. Rogner, A. Sankovski, M. Schlesinger, P. Shukla, S. Smith, R. Swart, S. van Rooijen, N. Victor
15	and Z. Dadi (eds.) (2000) Emissions Scenarios: A Special Report of the Intergovernmental Panel on Climate
16	Change (IPCC), 509 pp. Cambridge University Press, Cambridge UK.
17	NAPA 2007, Gambia National Adaptation Programme of Action
18	Naude, W., 2010: Forced Migration from Sub-Saharan Africa: The Conflict-Environment Link. In T. Afifi and J.
19	Jäger (eds): Environment, Migration and Social Vulnerability. Springer, Heidelberg, 43-56.
20	Ndebele-Murisa, M.R., Mashonjowa, E. and Hill, T. 2011a: The implications of a changing climate on the Kapenta
21	fish stocks of Lake Kariba. Transactions of the Royal Society of South Africa, 66, 105-119.
22	Ndebele-Murisa, M.R., Mashonjowa, E. and Hill, T. 2011b: The declines in the Kapenta fish stocks in Lake Kariba-
23	a case of climate changing? Transactions of Royal Society of South Africa, 66, 220-223.
24	Ndebele-Murisa, M.R., Musil, C. and Raitt, L. 2010: A review of phytoplankton dynamics in tropical African lakes.
25 26	South African Journal of Science, 106, 13-18.
26 27	Ndegwa, W., K. Rao, R. Ngugi and K. Kwena, 2010. Improving Farmer Adaptive Capacity by Integrating Local and Indigenous Knowledge in Climate Forecasting and Adaptive Response. Adaptation Insights No 4.
27	Nelson G.C., M. W. Rosegrant, A.Palazzo, I.Gray, C.Ingersoll, R. Robertson S. Tokgoz, T. Zhu, Tingju, T. B.
28 29	Sulser, C. Ringler, S.Msangi, L. You, 2010: Food Security, Farming, and Climate Change to 2050. Washington,
30	DC:IFPRI.
31	Nelson, G.C., M.W. Rosegrant, J. Koo, R. Robertson, T. Sulser, T. Zhu, C. Ringler, S. Msangi, A. Palazzo, M.
32	Batka, M. Magalhaes, R. Valmonte-Santos, M. Ewing and D. Lee (2009). Climate change: Impact on
33	agriculture and costs of adaptation. Food Policy Report #19. IFPRI, Washington, DC.
34	Neven, D., Odera, M.M., Reardon, T. & Wang, M. (2009) Kenyan supermarkets, emerging middle-class
35	horticultural farmers, and employment impacts on the rural poor, World Development 37 (11) 1802-1811.
36	Newsham, A.J., and Thomas, D.S.G., 2011. Knowing, farming and climate change adaptation in North-Central
37	Namibia. Global Environmental Change, 21 (2), 761-770
38	Newton, K., Côté, I.M., Pilling, G.M., Jennings S. and Dulvy N.K. 2007: Current and future sustainability of island
39	coral reef fisheries. Current Biology, 17, 655-658.
40	Ngigi, S. N., J. Rockstrom, and H. H. G. Savenije. 2006. Assessment of rainwater retention in agricultural land and
41	crop yield increase due to conservation tillage in Ewaso Ng'iro river basin, Kenya. Physics and Chemistry of
42	the Earth. 31: 910-918.
43	Nhemachena, C., R. Hassan and J. Chakwizira, 2010: Economic Impacts of Climate Change on Agriculture and
44	Implications for Food Security in Southern Africa, 33pp.
45	http://climsec.prio.no/papers/Economic%20Impacts%20of%20Climate%20Change%20on%20Agriculture%20a
46	nd%20Implications%20for%20Food%20Security%20in%20Southern%20Africa.pdf
47	NIANG, I., DANSOKHO, M., FAYE, S., GUEYE, K., NDIAYE, P. (2010). Impacts of climate change on the
48	Senegalese coastal zones: Examples of the Cape Verde peninsula and Saloum estuary. Global Planet. Change,
49 50	Amsterdam, Vol 72(4), 294-301, 5 fig., 5 tab. Nicholls, T., L. Norgrove and G. Masters, 2008: Innovative solutions to new invaders: managing agricultural pests,
50 51	diseases and weeds under climate change. Record of a conference, Sept. 2008, Canberra, Australia.
52	Nielsen J.Ø. and A. Reenberg, 2010. Cultural barriers to climate change adaptation: A case study from Northern
53	Burkina Faso. Global Environmental Change, 20(1), 142-152.

- Nielsen, J. Ø., and A. Reenberg, 2010: Temporality and the problem with singling out climate as a current driver of
 change in a small West African village. Journal of Arid Environments, 74, 464-474.
- Njue, P. N., Kimeu, M. (2010). "Impenetrable" Urban Maze of East African coastal town: Its Implications on
 Climate Change. 46th ISOCARP Congress, 11 pp., 9 fig., 1 tab.
- 5 Nkem, J., Kalame, F.B.; Brockhaus, M.; Kalame, F.B.; and Tas, A. 2008. Adaptation to climate change in Africa 6 Synergies with biodiversity and forest. CIFOR Environment Brief No.3.
- Nkem, J., Santoso, H., Murdiyarso, D., Brockhaus, M. and Kanninen, M. 2007 Using tropical forest ecosystem
 goods and services for planning climate change adaptation with implications for food security and poverty
- 9 reduction. SAT eJournal 4(1): 1–23.Nyong, A.; Adesina, F. and Elasha, B. O. 2007. The value of indigenous
- knowledge in climate change mitigation and adaptation strategies in the African Sahel. Mitig Adapt Strat Glob
 Change 12:787-797
- Nkem, J.; Kalame, F.B.; Idinoba, M.; Somorin, O. A.; Ndoye, O. and Awono, A. 2010. Shaping forest safety nets
 with markets: Adaptation to climate change under changing roles of tropical forests in Congo Basin.
 Environmental Science & Policy 13 498-508
- 15 Nordås, Ragnhild & Nils Petter Gleditsch (2007) Climate change and conflict. Political Geography 26(6): 627-638.
- Nwauche, E.S., 2009: Regional economic communities and human rights in West Africa and the African Arabic
 countries. In A. Bösl and J. Diescho (eds.): Human Rights in Africa. Macmillan Education Namibia, Windhoek,
 319-348.
- Nwofor O.K, Chineke T.C, Akujor C.E, Okoro U.O. (2007). Energy diversification choices for Nigeria:
 Optimization by the Criteria Ranking Method. Energy & Environment, 18(5), 577-589.
- Nyong, A., F. Adesina, et al. (2007). The value of indigenous knowledge in climate change mitigation and
 adaptation strategies in the African Sahel. Mitigation and Adaptation Strategies for Global Change 12(5): 787 797.
- Nyssen, J., J. Poesen, D. Gebremichael, K. Vancampenhout, M. D'aes, G. Yihdego, G. Govers, H. Leirs, J.
 Moeyerson, J. Naudts, N. Haregeweyn, M. Haile and J. Deckers, 2007: Interdisciplinary on-site evaluation of
 stone bunds to control soil erosion on cropland in Northern Ethiopia. 94(1), pp. 151-163.
- O'Brien, G.; O'Keefe, P.; Rose, J. and Wisner, B. 2006. Climate change and disaster management. Disasters 30(1):
 64–80
- O'Brien, K., R. Leichenko, U. Kelkar, H. Venema, G. Aandahl, H. Tompkins, .A. Javed, S. Bhadwal, S. Barg, L.
 Nygaard and J. West, 2004. Mapping vulnerability to multiple stressors: climate change and globalization in
 India. Global Environmental Change 14(4), 303–313.
- O'Farrell, P., P. Anderson, S. Milton and W. Dean, 2009. Human response and adaptation to drought in the arid
 zone: lessons from southern Africa. South African Journal of Science, 105 (1&2), 34-39.
- O'Brien, K. and R Leichenko, 2000. Double exposure: assessing the impacts of climate change within the context of
 economic globalization. Global Environmental Change 10(3), 221-232.
- 36 O'Brien, K. and R. Leichenko, 2006: Climate change, equity and human security. Die Erde, 137(3), 223-240.
- O'Reilly, C.M., S.R. Alin, P.D. Plisnier, A.S. Cohen and B.A. McKee, 2003: Climate change decreases aquatic
 ecosystem productivity of Lake Tanganyika, Africa. Nature, 424, pp. 766-768.
- Obura, D.O. 2005: Resilience and climate change: lessons from coral reefs and bleaching in the Western Indian
 Ocean. Estuarine, Coastal and Shelf Science, 63, 353–372.
- OCAH/United Nations Office for the Coordination of Humanitarian Affairs and IDMC/Internal Displacement
 Monitoring Centre, 2009: Monitoring disaster displacement in the context of climate change. OCAH/IDMC,
 Geneva, 30pp.
- Odada, E.O., Olago, D.O. and Ochola, W.O. 2006: Environment for development: An ecosystem assessment of
 Lake Victoria basin environmental and socio-economic status, trends and human vulnerabilities, UNEP/PASS.
- 46 OECD 2011: The Economics of Adapting Fisheries to Climate Change: OECD Publishing; . Organisation for
 47 Economic Cooperation and development
- Ogden, A.E. and Innes , J.L. 2009. Application of structured decision making to an assessment of climate change
 vulnerabilities and adaptation options for sustainable forest management. Ecology and Society 14 (1): 11.
 [online] URL: http://www.ecologyandsociety.org/vol14/iss1/art11/
- Ogutu-Ohwayo, R. and Balirwa, J.S. 2006: Management challenges of freshwater fisheries in Africa. Lakes and
 Reservoirs: Research and Management, 11, 215-226.
- Olago, D., M. Marshall, S.O.Wandiga, M. Opondo, P.Z.Yanda, R. Kanalawe, A. K.Githeko, T.Downs, A.Opere,
 R.Kavumvuli, E.Kirumira, L.Ogallo, P.Mugambi, E. Apindi, F.Githui, J. Kathuri, L. Olaka, R.Sigalla,
 - Do Not Cite, Quote, or Distribute

1 R.Nanyunja, T.Baguma, and P.Achola, 2007: Climatic, Socio-economic, and Health Factors Affecting Human 2 Vulnerability to Cholera in the Lake Victoria Basin, East Africa. Ambio ; 36(4), 350-358. 3 Olaka, L.A., Odada, E.O., Trauth, M.H. and Olago, D.O. 2010: The sensitivity of East African rift lakes to climate 4 fluctuations. Journal of Paleolimnology, 44, 629-644. 5 Olsson, L. and Ardä, L.E. 2005. A recent greening of the Sahel - trends, patterns and potential causes. Journal of 6 Arid Environments 63(3) 556-566 7 Olwoch, J. M., A. S. Van Jaarsveld, C.H.Scholtz, I. G. Horak, 2007: Climate Change and the Genus Rhipicephalus 8 (Acari: Ixodidae) in Africa. Onderstepoort Journal of Veterinary Research. 74(1), 45-72. 9 Olwoch, J. M., B.Revers, F. A. Engelbrecht, and B.F.N. Erasmus, 2008: Climate Change and the Tick-Borne 10 Disease, Theileriosis (East Coast fever) in sub-Saharan Africa. Journal of Arid Environments, 72(2),108-120. 11 Olwoch, J. M., B. Reyers, and A.S. van Jaarsveld, 2009: Host-Parasite Distribution Patterns Under Simulated 12 *Climate*: Implications for tick-borne diseases. International Journal of Climatology. 29 (7), 993-1000. 13 Orlove, B., Roncoli, C., Kabugo, M. and Majugu, A. 2010. Indigenous climate knowledge in southern Uganda: the 14 multiple components of a dynamic regional system. Climatic Change, 100: 243-265. 15 Orr, J.C., Fabry, V.J., Aumont, O., Bopp, L., Doney, S.C., Feely, R.A., Gnanadesikan A., Gruber, N., Ishida, A., Joos, F., Key, R.M., Lindsay, K., Maier-Reimer, E., Matear, R., Monfray, P., Mouchet, A., Najjar, R.G., 16 17 Plattner, G-K., Rodgers, K.B., Sabine, C.L., Sarmiento, J.L., Schlitzer, R., Slater, R.D., Totterdell, I.J., Weirig, 18 M-F., Yamanaka Y. and Yool A. 2005: Anthropogenic ocean acidification over the twenty-first century and its 19 impact on calcifying organisms. Nature, 437, 681-686. 20 Osbahr, H., Chasca Twyman, W. Neil Adger, David S. G. Thomas. 2010. Evaluating Successful Livelihood 21 Adaptation to Climate Variability and Change in Southern Africa. Ecology and Society. Volume 15, No. 2, 22 2010 23 Osbahr, H., Dorward, P., Stern, R. & Cooper, S. 2011. Supporting Agricultural Innovation in Uganda to Respond to 24 Climate Risk: Linking Climate Change and Variability with Farmer Perceptions. Experimental Agriculture, 47, 25 293-316,Doi 10.1017/S0014479710000785 <Go to ISI>://000289819300006. 26 Oumoussa, M. (2012) Capitalizing on and communicating the lessons learned from local CBA initiatives for 27 upscaling and mainstreaming CBA in national strategies and policies - Sharing the experience of Morocco. 28 Presentation at Sixth international Conference on community-based Adaptation, Vietnam, 16th -22nd April 29 2012, abstract available at http://pubs.iied.org/pdfs/G03350.pdf 30 Oweis, T. and A. Hachum. 2006. Water harvesting and supplemental irrigation for improved water productivity of 31 dry farming systems in West Asia and North Africa. Agricultural Water Management. 80: 57-73. 32 Paaijmans, K. P, S. Blanford, A. S. Bell, J.I. Blanford, A. F Read and M. B. Thomas, 2010: Influence of Climate on 33 Malaria Transmission Depends on Daily Temperature Variation. Proceedings of the National Academy of 34 Sciences of the United States of America. 107 (34), 15135-15139. 35 Paavola, Jouni (2008) Livelihoods, vulnerability and adaptation to climate change in Morogoro, Tanzania. 36 Environmental Science and Policy 11 (7): 642-654. 37 Pramova, E., Locatelli, B., Brockhaus, M., Fohlmeister, S., 2012. Ecosystem services in the National Adaptation 38 Programmes of Action. Climate Policy 1–17. 39 Pahl-Wostl, C., 2009. A conceptual framework for analysing adaptive capacity and multi-level learning processes in 40 resource governance regimes. Global Environmental Change 19(3) 354–365. 41 Pantuliano, S. and Wekesa, M. (2008). "Improving drought response in pastoral areas of Ethiopia Somali and Afar 42 Regions and Borena Zone of Oromiya Region." Humanitarian Policy Group Overseas Development Institute, 43 London Parfitt, J., Barthel, M. & Macnaughton, S. (2010) Food waste within food supply chains: quantification and potential 44 45 for change to 2050, Philosophical Transactions of the Royal Society 365, 3065-3081 46 Parnell, S. and Walawege, R. 2011. Sub-Saharan African urbanisation and global environmental change. Global Environmental Change, 21 (SUPPL. 1), S12-S20. 47 48 Parnell, S. and Walawege, R., 2011: Sub-Saharan African urbanisation and global environmental change Global Environmental Change 21: Supplement 1, 12 – 20 49 50 Pascual, M., J. A. Ahumada, L.F. Chaves, X. Rodó and M. Bouma, 2006: Malaria Resurgence in the East African 51 Highlands. Temperature trends revisited. Proceedings of the National Academy of Sciences of the United States 52 of America: 103(15), 5829-5834. 53 Passioura, J., 2006: Increasing crop productivity when water is scarce - from breeding to field management. 54 Agricultural Water Management, 80, pp. 176-196.

- 1 Patt, A., P. Suarez and C. Gwata, 2005. Effects of seasonal climate forecasts and participatory workshops among 2 subsistence farmers in Zimbabwe. PNAS 102 (35), 12623-12628. 3 Patt, A.G. and J. Winkler, August 2007, Applying Climate Information in Africa: An Assessment of Current 4 Knowledge, International Institute for Applied Systems Analysis (IIASA), Laxenburg, Austria 5 Patt,A. G., L. Ogallo, and M.Hellmuth, 2007: Sustainability: Learning from 10 years of climate outlook forums in 6 Africa. Science ; 318(5847) 49-50. 7 Patt, A., Dazé, A. and P. Suarez (undated) Gender and climate change vulnerability: what's the problem, what's the 8 solution? 9 Patz, J. A. and S. H. Olson, 2006: Malaria risk and temperature: Influences from Global Climate Change and Local 10 Land Use Practices. Proceedings of the National Academy of Sciences of the United States of America: 103 11 (15),5835-5836. 12 Patz, J. A., S.H.Olson, C.K.Uejio and H.K. Gibbs, 2008: Disease Emergence from Global Climate and Land Use 13 Change. Medical Clinics of North America. 92(6), 1473-1491. 14 Pauly, D., Christensen, V., Guénette, S., Pitcher, T.J., Rashid Sumaila, U., Walters, C.J., Watson, R. and Zeller, D. 15 2002: Towards sustainability in world fisheries. Nature, 418, 689-695. 16 Paumgarten, F. and Shackleton, C.M. 2011. The role of non-timber forest products in household coping strategies in 17 South Africa: the influence of household wealth and gender. Population & Environment 33: 108-131 Paz S.,2009: Impact of Temperature Variability on Cholera Incidence in Southeastern Africa, 1971-2006. EcoHealth 18 19 ; Pg 1-6. 20 Peden, D.; Taddesse, G.; Haileslassie, A. 2009b. Livestock water productivity: implications for sub-Saharan Africa. 21 The Rangeland Journal 31: 187-193 22 Pelham, L., Clay, E. and T. Braunholz. (2011). "Natural disasters - what is the role for social safety nets?" SP 23 Discussion Paper 1102. Washington DC, USA: The World Bank. 24 Pepin, N. C., Duane, W. J. & Hardy, D. R. The montane circulation on Kilimanjaro, Tanzania and its relevance for 25 the summit ice fields: Comparison of surface mountain climate with equivalent reanalysis parameters. Glob. 26 Planet. Change 74, 61–75 (2010). 27 Perch-Nielsen, Sabine, Michèle Bättig & Dieter Imboden (2008) Exploring the Link between Climate Change and 28 Migration. Climatic Change 91 (3-4):375-93. 29 Peskett, L. and Harkin, Z. 2007. Risk and responsibility in reduced emissions from deforestation and degradation. 30 ODI Forestry Briefing 15. 31 Peters, J. and S. Thielmann, 2008: Promoting biofuels: implications for developing countries. Energy Policy, 36(4), 32 pp. 1538-1544. 33 Petersen, C. and S. Holness (2011) 'South Africa: Ecosystem-based planning for climate change.' World Resources 34 Report Case study. World Resources Report, Washington D.C. Available online at 35 http://www.worldresourcesreport.org/case-studies/south-africa-ecosystem-based-planning-climate-change 36 Peterson, A. T. 2009: Shifting Suitability for Malaria Vectors Across Africa with Warming Climates. BMC 37 Infectious Diseases. (19). 38 Phelps, J.; Webb, E.L. and Agrawal, A. 2010. Does REDD+ threaten to recentralize forest governance? Science 328 39 312-328. 40 Pieterse, E., 2011. Grasping the unknowable: Coming to grips with African urbanisms. Social Dynamics 37, 5-23. 41 Piguet, E., 2010: Linking climate change, environmental degradation, and migration: a methodological overview, 42 Wiley Interdisciplinary Reviews: Climate Change 1 (4): 517–524. John Wiley & Sons, Inc., 43 http://dx.doi.org/10.1002/wcc.54, 10.1002/wcc.54 44 Piguet, Etienne, Antoine Pécoud, Paul de Guchteneire (Eds.) (2011) Migration and Climate Change. Cambridge 45 University Press: Cambridge. 46 Plummer R. and D. Armitage, 2010, Integrating Perspectives on Adaptive Capacity and Environmental Governance. Chapter 1. In: Armitage, D. and Plummer, R. (eds.), 2010, Adaptive Capacity and Environmental Governance. 47 48 Springer. Plummer, R., 2012. Fostering Governance and Building Capacity for Climate Change Adaptation: Can adaptive co-49 50 management help?
- 51 PNUE, 2008: Afrique. Atlas d'un environnement en mutation. 374P
- 52 Potts, Deborah (2010) The state and the informal in sub-Saharan African urban economies: revisiting debates on
- 53 dualism. Working paper no. 18. Cities Group, Geography Department, King's College London, London.

- Pramova, E., Locatelli, B., Brockhaus, M., and S. Fohlmeister (2012) Ecosystem services in the National Adaptation
 Programmes of Action. Climate Policy 1–17.
- Prince, S.D., K.J. Wessels, C.J. Tucker, and S.E. Nicholson, 2007: Desertification in the Sahel: A reinterpretation of
 a reinterpretation. Global Change Biology, 13, 1308-1313.
- Purdon, M. 2010. The clean development mechanism and community forests in Sub-Saharan Africa: reconsidering
 Kyoto's "moral position" on biocarbon sinks in the carbon market. Environment, Development and
 Sustainability 12(6) 1025-1050.
- Quinn, C.H., G. Ziervogel, A. Taylor, T. Takama and F. Thomalla, 2011: Coping with multiple stresses in rural
 South Africa. Ecology and Society, 16(3), p. 2.
- Ræbild, A., U.B. Hansen, and S. Kambou, in press: Regeneration of Vitellaria paradoxa and Parkia biglobosa in a
 parkland in southern Burkina Faso. Agroforestry Systems, doi:10.1007/s10457-011-9397-0.
- Rain, D., Engstrom, R., Ludlow, C., Antos, S. (2011). Accra Ghana: A City Vulnerable to Flooding and Drougth Induced Migration. Case study prepared for "Cities and Climate Change: Global Report on Human Settlements
 2011, 21 pp., 3 fig. www.unhabitat.org/grhs/2011 accessed 03/2012.
- Raleigh, C. 2011. The search for safety: the effects of conflict, poverty and ecological influences on migration in the
 developing world. Global Environmental Change 21S, S82-S93.
- Raleigh, C., 2010: Political Marginalization, Climate Change, and Conflict in African Sahel States. Int.Stud.Rev.,
 12, 69-86.
- Raleigh, Clionadh & Henrik Urdal (2007) Climate change, environmental degradation and armed conflict. Political
 Geography 26(6): 674–694.
- Raleigh, C. and L. Jordan, 2010: Climate change and migration: Emerging patterns in the developing world. In:
 Robin Mearns and Andrew Norton (eds) Social Dimensions of Climate Change. Equity and Vulnerability in a
 Warming World. Washington, DC: World Bank, pp. 103-123.
- Ramirez, J., Jarvis, A., Van den Bergh, I., Staver, C. and Turner, D., 2011. Changing Climates: Effects on Growing
 Conditions for Banana and Plantain (Musa spp.) and Possible Responses. In: S.S. Yadav, R.J. Redden, J.L.
 Hatfield, H. Lotze-Campen and A.E. Hall (Editors), Crop Adaptation to Climate Change. Wiley-Blackwell,
 Oxford, UK.
- Rao, K. P. C., Ndegwa, W. G., Kizito, K. & Oyoo, A. 2011. CLIMATE VARIABILITY AND CHANGE:
 FARMER PERCEPTIONS AND UNDERSTANDING OF INTRA-SEASONAL VARIABILITY IN
 RAINFALL AND ASSOCIATED RISK IN SEMI-ARID KENYA. Experimental Agriculture, 47, 267291,10.1017/s0014479710000918 <Go to ISI>://WOS:000289819300005.
- 32 Raworth, K. (2008) Gender and climate adaptation. Oxfam UK Briefing Paper, February 2008.
- Raworth, K., 2012: A safe and just space for humanity: can we live within the doughnut? Oxfam discussion paper,
 February 2012.
- Raxworthy, C. J., R. G. Pearson, N. Rabibisoa, A. M. Rakotondrazafy, J.-B. Ramanamanjato, A. P. Raselimanana,
 S. Wu, R. A. Nussbaum, and D. A. Stone, 2008: Extinction vulnerability of tropical montane endemism from
 warming and upslope displacement: a preliminary appraisal for the highest massif in Madagascar. Global
 Change Biology, 14, 1703-1720.
- Reardon, T., Henson, S. & Berdegue, J. (2007) "Proactive fast tracking" diffusion of supermarkets in developing
 countries: implications for market institutions and trade, Journal of Economic Geography 7, 399-431
- Reid, H., L. Sahlén, J. Stage and J. MacGregor, 2008: Climate change impacts on Namibia's natural resources and
 economy. Clim.Policy, 8, 452-466.
- Reij, C., G. Tappan and M. Smale, 2009: Agroenvironmental transformation in the Sahel: another king of "Green
 Revolution". IFPRI Discussion Paper 00914 November 2009, International Food Policy Research Institute,
 Washington, D.C., USA.
- Repetto, R. 2008. The climate crisis and the adaptation myth. Working paper number 13, Yale Scholl of Forestry
 and Environmental Studies
- 48 Republic of Niger (2009) Second National Communication on Climate Change. Office of the Prime Minister,
 49 Niamey, Niger.
- 50 Research Institute for Groundwater, 2011, Adaptation to the impact of sea level Rise in the Nile Delta Coastal zone,
- Egypt: Contribution of the Research Institute For Groundwater. Second Progress Report. National Water
 Research Center, Egypt.
- 53 Reuveny, Rafael (2007) Climate change-induced migration and violent conflict. Political Geography 26, 6: 656-673.

- Reynolds, M.P., Jonathan Hellin, Bram Govaerts, Petr Kosina, Kai Sonder, Peter Hobbs and Hans Braun (2012):
 Global crop improvement networks to bridge technology gaps. Journal of Experimental Botany, Vol. 63, No. 1,
 pp. 1–12, 2012
- M. Rhajaoui. [French; Human leishmaniases in Morocco : a geographical diversity of disease] Les leishmanioses
 humaines au Maroc : une diversité nosogéographique. Pathologie Biologie 59 (2011) 226–229.
- Roberts, D. (2008), Thinking globally, acting locally institutionalizing climate change at the local government
 level in Durban, South Africa. Environment and Urbanization 20 (2): 521–537.
- Roberts, D. (2010). Prioritising climate change adaptation and local level resiliency in Durban South Africa.
 Environment and Urbanization 22 (2): 397-413.
- Robledo, C., Clot, N., Hammill, A., & Riché, B. 2011. The role of forest ecosystems in community-based coping
 strategies to climate hazards: Three examples from rural areas in Africa. Forest Policy and Economics.
 doi:10.1016/j.forpol.2011.04.006
- Rochdane, S., Reichert, B., Messouli, M., Babqiqi, A. & Khebiza, M.Y., 2012, Climate Change Impacts on Water
 Supply and Demand in Rheraya Watershed (Morocco), with Potential Adaptation Strategies, Water, 4(1), pp.
 28-44.
- Rockström, Johan (2003) Water for food and nature in drought-prone tropics: vapour shift in rain-fed argiculture.
 Philosophical transactions of the Royal Society 358:1997-2009.
- Rockström, J., W. Steffen, K. Noone, Å. Persson, F. S. Chapin, E. F. Lambin, T. M. Lenton, M. Scheffer, C. Folke,
 H. J. Schellnhuber, B. Nykvist, C. A. de Wit, T. Hughes, S. van der Leeuw, H. Rodhe, S. Sörlin, P. K. Snyder,
- 20 R. Costanza, U. Svedin, M. Falkenmark, L. Karlberg, R. W. Corell, V. J. Fabry, J. Hansen, B. Walker, D.
- Liverman, K. Richardson, P. Crutzen, J. A. Foley (2009) A safe operating space for humanity. Nature, Vol
 461|24 September 2009.
- Roberts, D., Boon, R., Diederichs, N., Douwes, E., Govender, N., McInnes, A., McLean, C., et al. 2011. Exploring
 ecosystem-based adaptation in Durban, South Africa: 'learning-by-doing' at the local government coal face.
 Environment and Urbanization.
- Rodenburg, J., C.R. Riches and J.M. Kayeke, 2010: Addressing current and future problems of parasitic weeds in
 rice. Crop Protection, 29(3), pp. 210-221.
- Rodima-Taylor, D., 2012. Social innovation and climate adaptation: Local collective action in diversifying
 Tanzania. Applied Geography 33, 128-134.
- 30 Rogers DJ, Randolph SE. 2006. Climate change and vector-borne diseases. Adv Parasitol. 62:345-81.
- Romero González, A, A. Belemvire and S. Saulière (2011) Women farmers in Burkina Faso: impact and adaptation
 policies and practices. Oxfam research report, July 2011.
- Roncoli, C., C. Jost, et al. (2009). From accessing to assessing forecasts: an end-to-end study of participatory
 climate forecast dissemination in Burkina Faso (West Africa). Climatic Change 92(3-4): 433-460.
- Roncoli, C., Crane, T. and Orlove, B. 2009. Fielding Climate Change in Cultural Anthropology. pp.87-115. In:
 Anthropology & Climate Change: From Encounters to Actions [Crate, S.A. and Nuttall, M. (Eds.)]. Left Coast
 Press, Walnut Creek, U.S.
- Roncoli, C., Okoba, B., Gathaara, V., Ngugui, J., and Nganga, T. 2010. Adaptation to climate change for
 smallholder agriculture in Kenya: community-based perspectives from five districts. IFPRI Note. IFPRI,
 Washington DC.
- Rosenthal, D.M. and D.R. Ort, 2011: Examining cassava's potential to enhance food security under climate change.
 Tropical Plant Biology, 5(1), pp. 30-38.
- Rouault, M., Pohl, B., Penven, P. (2010). Coastal oceanic climate change and vulnerability from 1982 to 2009
 around South Africa. Afr. J. Marine Science, Grahamstone, 32(2), 237-246, 10 fig., 1 tab.
- Rowhani, P., Lobell, D.B., Linderman, M. and Ramankutty, N., 2011. Climate variability and crop production in
 Tanzania. Agricultural and Forest Meteorology, 151(4): 449-460.
- Rowhani, P., O. Degomme, D. Guha-Sapir and E.F. Lambin, 2011: Malnutrition and conflict in East Africa: The
 impacts of resource variability on human security. Clim.Change, 105, 1-2: 207-222. DOI: 10.1007/s10584-0109884-8
- Ruelland, D., A. Tribotte, C. Puech, and C. Dieulin, 2011: Comparison of methods for LUCC monitoring over 50
 years from aerial photographs and satellite images in a Sahelian catchment. International Journal of Remote
 Sensing, 32, 1747-1777.
- 53 Ruiz Postigo, J.A. Leishmaniasis in the World Health Organization Eastern Mediterranean Region. International
- 54 Journal of Antimicrobial Agents (2010) Volume 36, Supplement 1, Pages S62-S65,

1 Ruppel, O.C. (ed.), 2008: Women and Custom Namibia: Cultural Practice versus Gender Equality? Windhoek. 2 Macmillan Education: available at http://www.kas.de/proj/home/pub/8/2/dokument_id-15086/index.html: last 3 accessed on 13 January 2012; 4 Ruppel, O.C., 2009: Regional economic communities and human rights in East and Southern Africa. In A. Bösl and 5 J. Diescho (eds.): Human Rights in Africa. Macmillan Education Namibia, Windhoek, 273-318. 6 Ruppel, O.C., 2010: Climate Change and Human Vulnerability: Law and Policy. Unpublished paper presented at an 7 expert workshop on Identifying Priorities for Climate Change, organized by the Human Rights and 8 Documentation Centre (HRDC) of the University of Namibia (UNAM) in cooperation with the Tyndall Centre 9 for Climate Change (University of Oxford) held at the Safari Court Conference Centre, Windhoek, 9 March 10 2010. 11 Ruppel, O.C. 2010c. 'Women's Rights and Customary Law in Namibia: A Conflict between Human and Cultural 12 Rights?' In: Basler Afrika Bibliographien BAB Working Paper 2010/2; available at 13 http://www.baslerafrika.ch/upload/files/WP 2010 2 Ruppel.pdf. Ruppel, O.C., 2011: Trade, environment and sustainable development. In O.C. Ruppel and K. Ruppel-Schlichting: 14 15 Environmental Law and Policy in Namibia. Orumbonde Press, Windhoek, 239-280. 16 Ruppel, O.C., in print: Climate change policy positions and related developments in the AU and SADC. SADC Law 17 Journal. 18 Sala, O.E., Chapin, F.S., Armesto, J.J., Berlow, E., Bloomfield, J., Dirzo, R., Huber-Sanwald, E., Huenneke, L.F., 19 Jackson, R.B., Kinzig, A., Leemans, R., Lodge, D.M., Mooney, H.A., Oesterheld, M., LeRoy Poff, N., Sykes, 20 M.T., Walker, B.H., Walker, M. & Wall, D.H. (2000) Global biodiversity scenarios for the year 2100. Science, 21 287, 1770-1774. 22 Salah, Ben Afif, Yiannis Kamarianakis, Sadok Chlif, Nissaf Ben Alaya and Poulicos Prastacos. Zoonotic cutaneous 23 leishmaniasis in central Tunisia: spatio-temporal dynamics. International Journal of Epidemiology 2007; 24 36:991-1000. 25 Sale, F.A. and Agbidye, F.S. 2011. Impact of human activities on the forest and their effects on climate change. 26 Australian Journal of Basic and Applied Sciences 5(8) 863-867 27 Salick, J. and N. Ross (2009). Traditional peoples and climate change Introduction." Global Environmental Change-28 Human and Policy Dimensions 19(2): 137-139. 29 Salick, J., and Byg, A. (2007). "Indigenous Peoples and Climate Change," Tyndall Centre for Climate Change 30 Research, Oxford. 31 Sallu, S.M., C.Twyman, and D.S.G. Thomas. 2009. The multidimensional nature of biodiversity and social 32 dynamics and implications for contemporary rural livelihoods in remote Kalahari settlements, Botswana. 33 Journal of African Ecology 47 (Suppl. 1): 110–118. 34 Sambo, A.S. (2008) 'Strategic Developments in Renewable Energy In Nigeria' International Association for Energy 35 Economics 15-19 36 Sanchez, A.C., P.E. Osborne, and N. Haq, 2011: Climate change and the African baobab (Adansonia digitata L.): the 37 need for better conservation strategies. African Journal of Ecology, 49, 234-245. Sankaran, M., J. Ratnam, and N. Hanan, 2008: Woody cover in African savannas: the role of resources, fire and 38 39 herbivory. Global Ecology and Biogeography, 17, 236-245. 40 Sarmento, H., Isumbisho, M. and Descy, J.P. 2006: Phytoplankton ecology of Lake Kivu (Eastern Africa). Journal 41 of Plankton Research, 28, 815-829. 42 Satterthwaite, D., Huq, S., Reid, H., Pelling, P. and P. Romero Lankao (2009). Adapting to climate change in urban areas: the possibilities and constraints in low- and middle-income nations in Adapting Cities to Climate Change: 43 Understanding and Addressing the development challenges, Bicknell, J., Dodman, D. and D. Satterthwaite 44 45 (eds). Earthscan, London. 46 Satterthwaite, David (2010) The scale of urban change worldwide 1950-2000 and its underpinnings. Human Settlements Discussion Paper Series on Urban Change. 1. IIED, London. 47 48 Satterthwaite, D. McGranahan, G. & Tacoli, C. (2010) Urbanization and its implications for food and farming, Philosophical Transactions of the Royal Society 365, 2809-2820 49 Scheffran, J and A. Battaglini, 2011: Climate and conflicts: the security risks of global warming. 50 51 Reg.Environ.Change, 11, S27-S39. 52 Scheffran, J., Marmer, E. and Sow, P., 2012: Migration as a contribution to resilience and innovation in climate 53 adaptation: Social networks and co-development in Northwest Africa, Applied Geography 33: 119 – 127

- Scheiter, S. and S.I. Higgins, 2009: Impacts of climate change on the vegetation of Africa: An adaptive dynamic
 vegetation modelling approach. Global Change Biology, 15, 2224-2246.
- 3 Schlenker, W. and Lobell, D.B., 2010. Robust negative impacts of climate change on African agriculture.
- 4 Environmental Research Letters: 014010 (8pp)
- Schleyer, M.H. and Celliers, L. 2003: Biodiversity on the marginal coral reefs of South Africa: What does the future
 hold? Zoologische Verhandelingen, 345, 387–400.
- Scholze, M., W. Knorr, N.W. Arnell, and I.C. Prentice, 2006: A climate-change risk analysis for world ecosystems.
 Proceedings of the National Academy of Sciences of the USA, 103, 13116-13120.
- Schüler, L., Hemp, A., Zech, W., Behling, H. (2012): Vegetation, climate and fire-dynamics in East Africa inferred
 from the Maundi crater pollen record from Mt Kilimanjaro during the last glacial-interglacial cycle. Quaternary
 Science Reviews 39: 1-13.
- Schoneveld, G.C., L.A. German and E. Nutakor, 2011: Land-based investments for rural development? A grounded
 analysis of the local impacts of biofuel feedstock plantations in Ghana. Ecology and Society, 16(4).
- Seaquist, J.W., L. Olsson, J. Ardo, and L. Eklundh, 2006: Broad-scale increase in NPP quantified for the African
 Sahel, 1982-1999. International Journal of Remote Sensing, 27, 5115-5122.
- Seballos, F. and T. Tanner (2011) Enabling child-centred agency in disaster risk reduction. Background Paper,
 UNISDR Global Assessment Report 2011. Geneva: UNISDR.
- Sendzimir, J., C.P. Reij and P. Magnuszewski, 2011: Rebuilding resilience in the Sahel: regreening in the Maradi
 and Zinder regions of Niger. Ecology and Society, 16(3).
- Seo, S. N. and R. Mendelsohn, 2008, Measuring Impacts and Adaptations to Climate Change: A structural Ricardian
 model of African livestock management", Agricultural Economics 38: PP. 151-165.
- Seto, Karen (2011) Non-environmental drivers of migration to cities in Asian and African mega-deltas. Global
 Environmental Change 21(1): s94-s107.
- Shackleton, C.M , Shackleton, S.E., Gambiza, J., Nel, E., Rowntree, K., Urquhart, P., Fabricius, C. and Ainslie, A.
 (2010) Livelihoods and Vulnerability in the Arid and Semi-Arid Lands of Southern Africa: exploring the links
 between ecosystem services and poverty alleviation. NOVA Science Publishers, New York.
- Shackleton, S.E. and C.M. Shackleton (2011) 'Linking poverty, HIV/AIDS and climate change to human and
 ecosystem vulnerability in southern Africa: consequences for livelihoods and sustainable ecosystem
 management.' International journal fo Sustainable Development and World Ecology, iFirst, 2011, 1-12.
- Shanahan, T.M., J.T. Overpeck, K.J. Anchukaitis, J.W. Beck, J.E. Cole, D.L. Dettman, J.A. Peck, C.A. Scholz, and
 J.W. King, 2009: Atlantic forcing of persistent drought in West Africa. Science, 324, 377-380.
- Shannon, L.V., O'Toole, M.J. (2003). Sustainability of the Benguela: ex Africa simper aliquid novi. In Sherman, K.,
 and Hempel, G. Large Marine Ecosystems of the World. Trenda in Exploitation, Protection and Research.
- Shephard, G.S., 2008: Impact of mycotoxins on human health in developing countries. Food Additives and
 Contaminants, 25(2), pp. 146-151.
- 36 Sheppard, C.R.C. 2003: Predicted recurrences of mass coral mortality in the Indian Ocean. Nature, 425, 294-297.
- Sietz, D., M. Boschütz, R.J.T. Klein, and A. Lotsch (2008) Mainstreaming climate adaptation into development
 assistance in Mozambique: Institutional barriers and opportunities. World Bank Development Research Group
- Policy Research Working Paper WPS4711. Washington DC: World Bank.
- Sissoko, K., H. van Keulen, J. Verhagen, V. Tekken and A. Battaglini, 2011: Agriculture, livelihoods and climate
 change in the West African Sahel. Reg.Environ.Change, 11, SUPPL. 1, 119-125.
- Sitch, S., C. Huntingford, N. Gedney, P.E. Levy, M. Lomas, S.L. Piao, R. Betts, P. Ciais, P. Cox, P. Friedlingstein,
 C.D. Jones, I.C. Prentice, and F.I. Woodward, 2008: Evaluation of the terrestrial carbon cycle, future plant
 geography and climate-carbon cycle feedbacks using five Dynamic Global Vegetation Models (DGVMs).
 Global Change Biology, 14, 2015-2039.
- Smith, C., R. Dominic, D. Kniveton, S.Wood and R. Black, 2011: Climate Change and Migration: A Modelling
 Approach. In C. Williams and D. Kniveton: African Climate and Climate Change Physical, social and
 political perspectives. Advances in Global Change Research Volume 43, pp. 179-201.
- 49 Smith, J.B., Dickinson, T., Donahue, J.D.B., Burton, I., Haites, E., Klein, R.J.T., & A. Patwardhan (2011).
- "Development and climate change adaptation funding: coordination and integration." Climate Policy, 11:3, 987 1000
- 52 Smith, J.J., J. Waage, J.W Woodhall, S.J. Bishop and N.J. Spence, 2008: The challenge of providing plant pest
- 53 diagnostic services for Africa. Sustainable Disease Management in a European Context, 121, pp. 365-375.

- Smith, T. M., R. W. Reynolds, T. C. Peterson, and J. Lawrimore. 2008. Improvements to NOAA's historical merged
 land-ocean surface temperature analysis (1880-2006). Journal of Climate, 21, 2283-2293.
- Smucker, T. A. and B. Wisner (2008). "Changing household responses to drought in Tharaka, Kenya: vulnerability,
 persistence and challenge." Disasters 32(2): 190-215.
- Snoussi, M., Ouchani, T., Khouakhi, A., Niang-Diop, I. (2009). Impacts of sea-level rise on the Moroccan coastal
 zone: Quantifying coastal erosion and flooding in the Tangier Bay. Geomorphology, Amsterdam, 109, 32-40.
- Soliman, E.S.A., Sayed, M.A.A. & Jeuland, M., 2009, Impact assessment of future climate change for the Blue Nile
 basin using a RCM nested in a GCM, Nile Water Science & Engineering, 2, pp. 31-8.
- Solomon, T.B., Snyman, H.A., Smit, G.N., 2007. Cattle-rangeland management practices and perceptions of
 pastoralists towards rangeland degradation in the Borana zone of southern Ethiopia. Journal of Environmental
 Management 82, 481-494.
- Somorin, O. A.; Brown, H.C.P.; Visseren-Hamakers, I. J.; Sonwa, D.J.; Arts,B. and Nkem, J. 2011. The Congo
 Basin forests in a changing climate: Policy discourses on adaptation and mitigation (REDD+). Global
 Environmental Change 22 (2012) 288–298
- Sonwa, D.J., Nkem, J.N., Idinoba, M.E.; Bele, M.Y. and Jum, C. 2011. Building regional priorities in forests for
 development and adaptation to climate change in the Congo Basin. Mitigation and Adaptation Strategies for
 Global Change. DOI: 10.1007/s11027-011-9335-5
- Sowers, J., Vengosh, A. & Weinthal, E., 2011, Climate change, water resources, and the politics of adaptation in the
 Middle East and North Africa, Climatic Change, 104(3-4), pp. 599-627.
- Speranza, C.I., 2010: Drought coping and adaptation strategies: understanding adaptations to climate change in
 agro-pastoral livestock production in Makueni District, Kenya. European Journal of Development Research,
 22(5), pp. 623-642.
- Spielman, D. 2005. Innovation Systems Perspectives on Developing-Country Agriculture: A Critical Review.
 ISNAR Discussion Paper 2. Washington DC, IFPRI.
- Spielman, D.J., J. Ekboir, K. Davis and C.M.O. Ochieng, 2008: An innovation systems perspective on strengthening
 agricultural education and training in sub-Saharan Africa. Agricultural Systems, 98(1), pp. 1-9.
- 27 Stafford Smith, M., 2011: Drivers of migration in drylands. Foresight Driver Review 6
- Staver, A.C., S. Archibald, and S.A. Levin, 2011: The global extent and determinants of savanna and forest as
 alternative biome states. Science, 334, 230-232.
- Stenuite, S., Pirlot, S., Hardy, M.A., Sarmento, H., Tarbe, A.L.B., Leporcq, B. and Descy, J.P. 2007: Phytoplankton
 production and growth rate in Lake Tanganyika: evidence of a decline in primary productivity in recent
 decades. Freshwatter Biology, 52, 2226-2239.
- Stevenson, D., R. Doherty, M. Sanderson, C. Johnson, B. Collins, and D. Derwent, 2005: Impacts of climate change
 and variability on tropospheric ozone and its precursors. Faraday Discussions, 130, 41-57.
- 35 Stockholm Environment Institute (2009). Economics of Climate Change. Kenya. 82 pp., 28 fig., tab.
- Stott, P. A., G. S. Jones, N. Christidis, F. W. Zwiers, G. Hegerl, and H. Shiogama, 2011: Single-step attribution of
 increasing frequencies of very warm regional temperatures to human influence. Atmospheric Science Letters,
 12, 220-227.
- Suarez, P. F. Ching, G. Ziervogel, I.Lemaire, D.Turnquest, J. M.de Suarez and B.Wisner, 2008: Video-Mediated
 Approaches for Community-Level Climate Adaptation. IDS Bulletin, 39(4), 96-104.
- Sutton, Alexandra E., Justin Dohna, Kara Loydb, Andrew Tredennicka, Gabriela Bucinia, Alexandro Solo´rzanoc,
 Lara Prihodkoa, and Niall P. Hanana (2009) Does warming increase the risk of civil war in Africa? PNAS
 1005278107.
- Syampungani, S., P.W. Chirwa, F.K. Akinnifesi and O.C. Ajayi, 2010: The potential of using agroforestry as a win win solution to climate change mitigation and adaptation and meeting food security challenges in southern
 Africa. Agricultural Journal, 5(2), pp. 80-88.
- Tacoli, C., 2009: Crisis or adaptation? migration and climate change in a context of high mobility. Environment and
 Urbanization, 2(21), 513-525.
- Tacoli, Cecilia (2011) Not only climate change: mobility, vulnerability and socio-economic transformations in
 environmentally fragile areas of Bolivia, Senegal and Tanzania. Human Settlements Working Paper 28, Rural-
- 51 Urban Interactions and Livelihoods Strategies. International Institute for Environment and Development (IIED),
- 52 London.

- Tadross M., P. Suarez, A. Lotsch, S. Hachigonta, M. Mdoka, L. Unganai, F. Lucio, D. Kamdonyo and M.
 Muchinda, 2009: Growing-season rainfall and scenarios of future change in southeast Africa: implications for
 cultivating maize, Climate Research, 40, 147–161.
- Tambo, J.A. and Abdoulaye, T. (2012) Climate change and agricultural technology adoption: the case of drought
 tolerant maize in rural Nigeria. Mitig Adapt Strateg Glob Change 17 (3):277–292
- Tawodzera, G., 2011: Vulnerability in crisis: urban household food insecurity in Epworth, Harare, Zimbabwe. Food
 Security, 3(4), pp. 503-520.
- 8 Taye, M.T., Ntegeka, V., Ogiramoi, N.P. & Willems, P., 2011, Assessment of climate change impact on
- 9 hydrological extremes in two source regions of the Nile River Basin, Hydrology and Earth System Sciences,
 10 15(1), pp. 209-22.
- Taylor, C.M, 2010: Feedbacks on convection from an African wetland. Geophysical Research Letters, 37, L05406,
 doi:10.1029/2009GL041652.
- Taylor, R.G., A.D. Koussis, and C. Tindimugaya, 2009: Groundwater and climate in Africa-a review. Hydrological
 Sciences Journal, 54(4), pp. 655-664
- Taylor, C.M., A. Gounou, F. Guichard, P.P. Harris, R.J. Ellis, F. Couvreux, and M. De Kauwe, 2011: Frequency of
 Sahelian storm initiation enhanced over mesoscale soil-moisture patterns. Nature Geoscience, 4, 430-433.
- Taylor, K. E., R. J. Stouffer, and G. A. Meehl. 2012. An Overview of CMIP5 and the experiment design. Bulletin of
 the American Meteorological Society, 93, 485-498, 2012.
- Tefera, T., F. Kanampiu, H. De Groote, J. Hellin, S. Mugo, S. Kimenju, Y. Beyene, P.M. Boddupalli, B. Shiferaw
 and M. Banziger, 2011: The metal silo: An effective grain storage technology for reducing post-harvest insect
 and pathogen losses in maize while improving smallholder farmers' food security in developing countries. Crop
 Protection, 30, pp. 240-245.
- Tekken, V., Costa, L. & Kropp, J.P., 2009, Assessing the regional impacts of climate change on economic sectors in
 the low-lying coastal zone of Mediterranean East Morocco, Journal of Coastal Research, pp. 272-6.
- Terblanche, J. S., S.Clusella-Trullas, J.A. Deere and S.L.Chown,2008: Thermal Tolerance in a South-East African
 Population of the Tsetse fly Glossina Pallidipes (Diptera, Glossinidae): Implications for forecasting climate
 change impacts. Journal of insect physiology 54(1), 114-127.
- Thambiran, T. and R.D Diab, 2011: Air pollution and climate change co-benefit opportunities in the road
 transportation sector in Durban, South Africa. Atmospheric Environment, 45(16), 2683 2689.
- Theisen, Ole Magnus (2008) Blood and soil? Resource scarcity and internal armed conflict revisited. Journal of
 Peace Research 45(6): 801-818.
- Theron, A. K., Rossouw, M. (2008). Analysis of potential coastal zone climate change impacts and possible
 response options in the southern African region. CSIR, Stellenbosch, Proceedings of the 2nd CSIR biennial
 conference, 10 pp., 4 fig., 1 tab.
- Thierfelder, C. and P.C. Wall, 2010: Investigating conservation agriculture systems in Zambia and Zimbabwe to
 mitigate future effects of climate change. Journal of Crop Improvement, 24, pp. 113-121.
- Thomas, D.S.G. and C. Twyman (2005) Equity and justice in climate change adaptation amongst natural-resource dependent societies. Global Environmental Change 15:115-124
- Thomas, D. S. G., C. Twyman, H. Osbahr, and B. Hewitson (2007), "Adaptation to Climate Change and Variability:
 Farmer Responses to Intra-seasonal Precipitation Trends in South Africa", Climatic Change, 83 (3): 301–322.
- Thomas, R.J., 2008: Opportunities to reduce the vulnerability of dryland farmers in Cenral and West Asia and North
 Africa to climate change. Agriculture, Ecosystems and Environment, 126, pp. 36-45.
- 43 Thomas, D.S.G., 2011. Arid zone geomorphology (3rd edition). Wiley: Chichester.
- Thompson, H. E., Berrang-ford, L., & Ford, J. D. (2010). Climate Change and Food Security in Sub-Saharan Africa:
 A Systematic Literature Review. Sustainability, 2719-2733. doi:10.3390/su2082719
- Thomson,A.M.; Calvina, K.V.; Chini, L.P.; Hurtt, G.; Edmonds,J.A.; Bond-Lamberty, B.; Frolking, s.; Wise, M.A.
 and Janetos, A.C. 2010. Climate mitigation and the future of tropical landscapes. PNAS 107 (46) 19633–19638
- Thornton, P.K., Herrero, M., 2010. The Inter-linkages between Rapid Growth in Livestock Production, Climate
 Change, and the Impacts on Water Resources, Land Use, and Deforestation. Background paper the 2010 World
- 50 Development Report. Policy Research Working Paper 5178. The World Bank, Washington DC
- 51 Thornton, P.K., J. van de Steeg, A. Notenbaert, and M. Herrero, 2009b: The impacts of climate change on livestock
- 52 and livestock systems in developing countries: a review of what we know and what we need to know.
- 53 Agricultural Systems, 101, pp. 113-127.

- Thornton, P.K., Jones, P.G., Alagarswamy, G. and Andresen, J., 2009a. Spatial variation of crop yield response to
 climate change in East Africa. Global Environmental Change, 19(1): 54-65.
- Thornton, P.K., Jones, P.G., Alagarswamy, G., Andresen, K., Herrero, M., 2010. Adapting to climate change:

- Thornton, P.K., K.A. Galvin, S.B. BurnSilver, M.M. Waithaka, J. Kuyiah, S. Karanja, E. González-Estrada, and M.
 Herrero, 2007: Coping strategies in livestock-dependent households in East and Southern Africa: a synthesis of
 four case studies. Human Ecology, 35(4), pp. 461-476.
- Thornton, P.K., P.G. Jones, P.J. Ericksen and A.J. Challinor, 2011: Agriculture and food systems in sub-Saharan
 Africa in a 4° C+ world. Philosophical Transactions of the Royal Society Series A, 369(1934), pp. 117-136.

10 Thorton, P. K. and al, 2008: Climate Change and Poverty in Africa: Mapping Hotspots of Vulnerability, .

- Thornton, T.F, and N. Manasfi. 2010. Adaptation genuine and spurious: Demystifying adaptation processes in
 relation to climate change. Environment and Society: Advances in Research 1 (10): 132-155(24).
- Tierney, J. E., M. T. Mayes, N. Meyer, C. Johnson, P. W. Swarzenski, A. S. Cohen, and J. M. Russell, 2010: Late twentieth-century warming in Lake Tanganyika unprecendented since AD 500. Nature Geoscience, 3, 422-425.
- Tingem, M. and M. Rivington, 2009: Adaptation for crop agriculture to climate change in Cameroon: turning on the
 heat. Mitigation and Adaptation Strategies for Global Change, 14, pp. 153-168.
- Tol,R. S. J., K.L Ebi and G.W.Yohe, 2009: Infectious Disease, Development, and Climate Change: A scenario
 analysis. Environment and Development Economics 12(5), 687-706.
- 19 Tol,R. S. J.2008: Climate, Development and Malaria: An application of FUND. Climatic Change, 8(1), 21-34.
- Tompkins, E.L., and W.N. Adger (2004) 'Does adaptive management of natural resources enhance resilience to
 climate change?', Ecology and Society 9, 10–24.
- Tong, S., J. Mackenzie, A. J. Pitman, G. FitzGerald, N. Nicholls and L. Selvey (2008) Global climate change: time
 to mainstream health risks and their prevention on the medical research and policy agenda Internal Medicine
 Journal 38 (2008) 445–447.
- Tonnang,H. E. Z., R.Y.M.Kangalawe and P.Z.Yanda, 2010:Predicting and Mapping Malaria under Climate Change
 Scenarios: The potential redistribution of malaria vectors in Africa. Malaria Journal. 111pp.
- Tougiani, A., Guero, C., & Rinaudo, T. 2009. Community mobilisation for improved livelihoods through tree crop
 management in Niger. GeoJournal, 74(5), 377–389. doi:10.1007/s10708-008-9228-7
- 29 Traill, W. B. (2006) The rapid rise of supermarkets? Development Policy Review 24, 163-174
- 30 Transparency International, 2011: World Corruption Report: Climate Change, London, Earthscan.
- Tschakert, P. 2007. Views from the vulnerable: Understanding climatic and other stressors in the Sahel. Global
 Environmental Change. 17: 381-396.
- Tschakert, P. and K.A. Dietrich (2010) "Anticipatory learning for climate change adaptation and resilience."
 Ecology and Society 15(2):11
- Tschakert, P. and R. Tutu, 2010: Solastalgia: Environmentally Induced Distress and Migration Among Africa's Poor
 Due to Climate Change. In T. Afifi and J. Jäger (eds): Environment, Migration and Social Vulnerability.
 Springer, Heidelberg, 57-72.
- Tschakert, P., R. Sagoe, G. Ofori-Darko and S.N. Codjoe, 2010: Floods in the Sahel: An analysis of anomalies,
 memory, and anticipatory learning. Clim.Change, 103(3-4), 471-502.
- Tucker, C.J., 1979: Red and photographic infrared linear combinations for monitoring vegetation. Remote Sensing
 of Environment, 8, 127-150.
- Twomlow, S., F. Mugabe, M. Mwale, R. Delve, D. Nanja, P. Carberry, M. Howden, 2008. Building adaptive
 capacity to cope with increasing vulnerability due to climate change in Africa A new approach. Physics and
 Chemistry of the Earth 33(8-13), 780-787.
- UN Permanent Forum on Indigenous Issues, Seventh session Conference on Indigenous Peoples and Climate
 Change (E/C.19/2008/CRP. 3). 10 March 2008 (Masthead)
- 47 UNDP 2009. Rapport mondial sur le développement humain 2009. Lever les barrières : mobilité et développement
 48 humains.
- 49 UNDP (2010) Africa Adaptation Programme experiences: Gender and climate change: advancing development
- through an integrated gender perspective. Discussion Paper Series, Vol. 1, March 2011. New York: United
 Nations Development Programme.
- 52 UNDP, 2011, Human Development report 2010 The Real Wealth of Nations: Pathways to Human development,
- 53 UNDP, New York.

⁴ Agricultural system and household impacts in East Africa. Agricultural Systems 103, 73–82

1 UNDP/United Nations Development Programme, 1994: Human Development Report. United Nations Development 2 Programme, New York, 226 pp. http://hdr.undp.org/en/reports/global/hdr1994/chapters/. 3 UNDP/UNEP Poverty-Environment Initiative (2011a) Enabling Local Success: A Primer on Mainstreaming Local 4 Ecosystem-Based Solutions to Poverty-Environment Challenges. Available online at www.unpei.org. 5 UNDP/UNEP Poverty-Environment Initiative (2011b) Mainstreaming Climate Change Adaptation into 6 Development Planning: A Guide for Practitioners. Available online at www.unpei.org. 7 UN-Energy (2006). Assessing Policy Options for Increasing the Use of Renewable Energy for Sustainable 8 Development: Modelling Energy Scenarios for Ghana, UN-Energy, UN Division of Sustainable Development, 9 New York 10 UNEP/GRID-Arendal. 2012: http://www.grida.no/graphicslib/detail/coldwater-coral-reefs-distribution_d2d9 11 UNESCO: 2006 : water shared and responsability. The United Nation World Water Development. Report2. 582p 12 UNFCCC (2002) Report of the Conference of the Parties on its Seventh Session, held at Marrakesh from 29 October 13 to 10 November 2001. FCCC/CP/2001/13/Add.4, 21 January 2002. 14 UNFCCC. (2008). "Mechanisms to manage financial risks from direct impacts of climate change in developing 15 countries", Technical Paper, United Nations Framework Convention on Climate Change, Bonn. UN-Habitat, 2010, State of the World's Cities 2010/2011: Bridging the Urban Divide, UN-Habitat, Nairobi 16 17 UN-Habitat/UNEP, 2010: The State of African Cities 2010. Governance, Inequalities and Urban Land Mark. UN-18 Habitat, UNEP, Nairobi, 268pp. 19 UNICEF / United Nations Children's Fund, 2009: A brighter tomorrow: climate change, child rights and 20 intergenerational justice. Available at 21 http://www.unicef.org.uk/Documents/Publications/intergenerationaljustice.pdf. 22 UNICEF, 2010, Levels & Trends in Child Mortality UNICEF, New York 23 UNIDO (2007). Sustainable Energy Regulation and Policy-Making for Africa, UNIDO, United Nations 24 Development Organization, Programme Development and Technical Cooperation Division, Energy and Cleaner 25 Production Branch, Energy Efficiency and Climate Change Unit, Vienna. {Set of 20 Modules produced under 26 contact by IT Power (UK) and the University of Warwick (UK) 27 UNISDR. (2011). "Effective Measures to build resilience in Africa to Adapt to Climate Change", Briefing Note 04, 28 United Nations International Strategy for Disaster Reduction, Geneva. 29 United Nations (2011) MDG Report 2011. Assessing Progress in Africa toward the Millennium Development Goals. 30 United Nations Department of Economic and Social Affairs/Population Division (UN) (2010). World Urbanization 31 Prospects: The 2009 Revision. United Nations, New York. 32 United Nations Environment Programme (UNEP) (2009). Africa Environment Outlook 2: Our Environment, Our 33 Wealth. UNEP, Nairobi. 34 United Nations Environment Programme (UNEP), 1997: World Atlas of Desertification, 2nd. Ed. United Nations 35 Environment Program, Edward Arnold, London, United Kingdom. 36 United Nations Environment Programme (UNEP), 2011: Climate Change, Conflict, and Migration in the Sahel. 37 UNEP, Geneva, Switzerland. United Nations Human Settlements Programme (UN-Habitat) (2008). State of the World's Cities Report 20008-38 39 2009. Harmonious Cities. Earthscan, London. 40 United Nations Human Settlements Programme (UN-Habitat) (2010a). State of the World's Cities Report 2010-41 2011. Bridging the Urban Divide. Earthscan, London. 42 United Nations Human Settlements Programme (UN-Habitat) (2010b). The State of African Cities 2010: Governance, Inequality and Urban Land Markets. UN-Habitat, Nairobi. 43 United Nations Human Settlements Programme (UN-Habitat) (2011). Cities and Climate Change: Global Report on 44 45 Human Settlements 2011. Earthscan, London. 46 United Nations, 1994: United Nations Convention to Combat Desertification (UNCCD). UN document number 47 A/AC.241/27, United Nations, New York, NY, USA. 48 United Nations, 2010, High-level Plenary Meeting of the General Assembly, Fact Sheet, 20-22 September 2010, 49 New York 50 United Nations, 2011, The Millennium Development Goals Report, UN, New York 51 United Nations, African Development Bank, African Union, European Commission, International Monetary Fund, 52 Islamic Development Bank, OECD and the World Bank, 2008, Achieving the Millennium Development Goals 53 in Africa: Recommendations of the MDG Africa Steering Group, UN, New York

1	UNPFII, Seventh session. Conference on Indigenous Peoples and Climate Change (E/C.19/2008/CRP. 3). 10 March
2	2008 (Masthead)
3	United Republic of Tanzania, Ministry of Water and CES, Consulting Engineers Salzgitter GmbH (2002)
4	Hydrometic report of the Hai district water supply Phase IV (2002). Dar es Salaam
5 6	Unruh, J.D., 2008: Carbon sequestration in Africa: the land tenure problem. Global Environmental Change, 18, pp. 700-707.
7	UNSCN (United Nations Standing Committee on Nutrition, 2009, Global Recession Increases Malnutrition for the
8	Most Vulnerable People in Developing Countries: Pregnant Women and Children Are Hardest Hit, UNSCN,
9	Geneva
10	Urama, K.C. and Ozor, N. 2010: Impacts of climate change on water resources in Africa: the Role of Adaptation.
11	African Technology Policy Studies Network (ATPS). Accessed on 12 January 2011 at
12	http://www.ourplanet.com/climate-adaptation/Urama_Ozorv.pdf.
13	Urdal, Henrik (2008) Population, resources, and political violence: A sub-national study if India, 1956-2002. Journal
14	of Conflict Resolution 52(4): 590-617.
15 16	US National Intelligence Council, 2010: Effects of future climate change on cross-border migration in North Africa and India. Popul.Dev.Rev., 36, 408-412.
17	van Aalst M., T. Cannon and I. Burton, 2008. Community-level adaptation to climate change: The potential role of
18	participatory community risk assessment. Global Environmental Change 18(1), 165–179.
19	van Breugel, P.; Herrero, M.; van de Steeg, J.; Peden, D. 2010. Livestock water use and productivity in the Nile
20	Basin. Ecosystems 13, 205-221.
21	van de Giesen, N., J. Liebe and G. Jung, 2010: Adapting to climate change in the Volta Basin, West Africa. Current
22	Science, 98(8), pp.
23	Van der Geest, K., 2011a. North-south migration in Ghana: what role for the environment? International Migration
24	49 (S1), e69-e94.
25	Van der Geest, K., 2011b. The Dagara farmer home and away: Migration, environment and development in Ghana.
26	Leiden: African Studies Centre.
27	van der Gesest, K., A. Vrieling and T. Dietz, 2010: Migration and environment in Ghana: A cross-district analysis of
28	human mobility and vegetation dynamics. Environ.Urban., 22, 107-123.
29 30	Verburg, P., and R. E. Hecky, 2009: The physics of the warming of Lake Tanganyika by climate change. Limnology
30 31	and Oceanography, 54, 2418-2430.
32	Vermuelen, S., K. Dossou, D. Macqueen, D. Walubengo and E. Nangoma, 2008. Spring back: Climate Resilience at
33	Africa's grassroots. London, IIED.
34	Veron, J.E.N. 2011: Ocean acidification and coral reefs: An emerging big picture. Diversity, 3: 262-274.
35	Verschot, L. V., M. Van Noordwij, S. Kandji, T. Tomich, C. Ong, A. Albrecht, J. Mackensen, C. Bantilan, K. V.
36	Anupama and C. Palm. 2007. Climate change: linking adaptation and mitigation through agroforestry.
37	Mitigation and Adaptation Strategies for Global Change. 12:901-918.
38	Verschuren, D., Sinninghe Damsté, J.S., Moernaut, J., Krsiten, i., Blaauw, M., Fagot, M., Haug, G.H.,
39	CHALLACEA, p.m., 2009. Half-precessional dynamics of monsoon rainfall near the East African Equator.
40	Nature 462, 637-641.
41	Vincent, K., 2007. Uncertainty in adaptive capacity and the importance of scale. Global Environmental Change
42	17(1), 12-24.
43	Vincent, K., A. Joubert, T. Cull, J. Magrath and P. Johnston, 2011: Overcoming the Barriers: How to ensure future
44	food production under climate change in Southern Africa. Oxfam Research Report, Oxfam International,
45	London, UK.
46	Vincke, C., I. Diedhiou, and M. Grouzis, 2010: Long term dynamics and structure of woody vegetation in the Ferlo
47	(Senegal). Journal of Arid Environments, 74, 268-276.
48	Vogel C. and K. O'Brien, 2006. Who can eat information? Examining the effectiveness of seasonal climate forecasts
49 50	and regional climate-risk management strategies. Climate Research 33(2006), 111-122.
50	Vogel C., S. Moser, R. Kasperson and G. Dabelko, 2007. Linking vulnerability, adaptation and resilience science to
51	practice: Pathways, players and partnerships. Global Environmental Change 17(3), 349-364.
52 53	Vohland, K. and B. Barry, 2009: A review of in situ rainwater harvesting (RWH) practices modifying landscape functions in African drylands. Agriculture, Ecosystems, and Environment, 131, 119-127.
55	runctions in Arrican drytands. Agriculture, Ecosystems, and Environment, 151, 119-127.

1 Volker Ermert, Andreas H. Fink, Andrew P. Morse and Heiko Paeth. 2011 . The Impact of Regional Climate 2 Change on Malaria Risk due to Greenhouse Forcing and Land-Use Changes in Tropical Africa 3 Walker, N.J. and Schulze, R.E., 2008. Climate change impacts on agro-ecosystem sustainability across three climate 4 regions in the maize belt of South Africa. Agriculture, Ecosystems & Environment, 124(1-2): 114-124. 5 Wand, S.J.E., W.J. Steyn, and K.I. Theron, 2008. Vulnerability and impact of climate change on pear production in 6 South Africa. Acta Hort. 800, 263–271. 7 Warner, K., M. Hamza, A. Oliver-Smith, F. Renaud and A. Julca, 2010: Climate change, environmental degradation 8 and migration. Nat.Hazards, 55, 689-715. 9 Washington, R., M. Harrison, D. Conway, E. Black, A. Challinor, D. Grimes, R. Jones, A. Morse, G. Kay, and M. 10 Todd. 2006. African climate change, taking the shorter route. Bulletin of the American Meteorological Society. 11 87(10):1355-1366. 12 Watkins, K. (ed.) 2007: Human development 2007/2008. In Fighting climate change: human solidarity in a divided 13 world. New York, NY: United Nations Development Programme. Weiß, M., Schaldach, R., Alcamo, J., Flörke, M., 2009. Quantifying the Human Appropriation of Fresh Water by 14 15 African Agriculture. Ecology and Society 14 (2), 25 Wertz-Kanounnikoff, S.; Sitoe, A. and Salomão, A. 2011. How is REDD+ unfolding in southern Africa's dry 16 17 forests? A snapshot from Mozambique. CIFOR Policy Brief No.37. West, C.T., C. Roncoli and F. Ouattara, 2008. Local perceptions and regional climate trends on the Central Plateau 18 19 of Burkina Faso. Land Degradation & Development, 19: 289-304 20 Westerhoff, L. and B. Smit, 2009, The rains are disappointing us: Dynamic vulnerability and adaptation to multiple 21 stressors in the Afram Plains, Ghana. Mitigation and Adaptation Strategies for Global Change 14(4), 317-337. 22 Westholm, L and Kokko, S. 2011. Prospects for REDD+: local forest management and climate mitigation in 23 Burkina Faso. Focali Reports (1) Goteborg: The Centre for Environment and Sustainability, GMV, 2011, V +44 24 pp. 25 Wezel, A. and A.M. Lykke, 2006: Woody vegetation change in Sahelian West Africa: Evidence from local 26 knowledge. Environment, Development, and Sustainability, 8, 553-567. 27 WFP. (2011). "Building Resilience: Bridging Food Security, Climate Change Adaptation and Disaster Risk Reduction: An Overview of Workshop Case Studies," World Food Programme Office for Climate Change and 28 29 Disaster Risk Reduction, Rome. 30 Wheeler, T., Kay, M., 2010. Food crop production, water and climate change in the developing world. Outlook on 31 Agriculture 39, 239-243. 32 WHO (2007) Outbreaks of Rift Valley fever in Kenya, Somalia, and United Republic of Tanzania, December 2006-33 April 2007. Weekly epidemiological record 82: 169–180. WHO. [French: Combatting poverty and illness. Report of the African Summit on Neglected Tropical Diseases] 34 35 Lutte contre la pauvreté et la maladie. Rapport du Sommet africain sur les maladies tropicales négligées. 36 Cotonou, Bénin. 30 mars-3 avril 2009 37 WHO (2010) Climate change and health. Fact sheet N°266 38 WHO, 2011: Indoor air pollution: regional burden of disease due to indoor air pollution. 39 http://www.who.int/indoorair/health impacts/burden regional/en/index.html Accessed: 12/10/2011 40 WHO. [French: Combatting poverty and illness. Report of the African Summit on Neglected Tropical Diseases] 41 Lutte contre la pauvreté et la maladie. Rapport du Sommet africain sur les maladies tropicales négligées. 42 Cotonou, Bénin. 30 mars-3 avril 2009 43 WHO. Leishmaniasis control. Report by the Secretariat, Sixty-third World Health Assembly A63/16; item 11.13; 25 44 March 2010. http://apps.who.int/gb/ebwha/pdf_files/WHA63/A63_16-en.pdf 45 Wiggins, S. and S. Levy, 2008: Rising food prices: cause for concern. ODI Natural Resource Perspectives, 115, July 2008, 4 pp. 46 47 Wilbanks, T. J. and Kates, R. W., 2010. Beyond Adapting to Climate Change: Embedding Adaptation in Responses 48 to Multiple Threats and Stresses, Annals of the Association of American Geographers, 100(4) pp. 719 - 728. 49 Williams, C.A.; Hannan, N.P., Neff, J.C.; Scholes, R.J.; Berry, J.A.; Denning, A.S. and Baker, D.F. 2007. Africa 50 and the global carbon cycle. Carbon Balance and Management 2(3) 1-13. DOI: 10.1 186/1750-0680-2(3) 1-13. Witsenburg, Karen & Wario Roba Adano (2007) The use and management of water sources in Kenya's drylands: Is 51 52 there a link between scarcity and violent conflict? In: Bill Derman; Rie Odgaard & Espen Sjaastad (eds) 53 Conflicts Over Land and Water in Africa. Oxford: James Currey, 215-238.

- Woltering, L., A. Ibrahim, D. Pasternak and J. Ndjeunga, 2011: The economics of low pressure drip irrigation and
 hand watering for vegetable production in the Sahel. Agricultural Water Management, 99(1), pp. 67-73.
- 3 Wong, P. P. (2010). Adaptation policies in the Coastal Zones of the Indian Ocean Region: Challenges,
- 4 Opportunities, and Strategies. In: Michel, D. and Pandya, A. (eds). Coastal Zones and Climate Change. Henry
 5 L. Stimson Center, Washington, 69-82, 1 tab.
- Wood, H.L., Spicer, J.I. and Widdicombe, S. 2008: Ocean acidification may increase calcification rates, but at a
 cost. Proceedings of the Royal Society B, 275, 1767-1773.
- Woodward, F.I., M.R. Lomas, and C.K. Kelly, 2004: Global climate and the distribution of plant biomes.
 Philosophical Transactions of the Royal Society of London B, 359, 1465-1476.
- World Bank. 2006. Reengaging in Agricultural Water Management, Challenges and Options. Directions in
 Development series. Pp. 218.
- World Bank , 2010a: World Development Report 2010: Development and Climate Change. Washington DS, World
 Bank.
- 14 World Bank 2012, PovCalNet. http://iresearch.worldbank.org/PovcalNet/index.htm?1. Accessed on March 17 2012.
- World Bank, 2008. Biodiversity, Climate Change and Adaptation. Nature-Based Solutions from the World Bank
 Portfolio. Washington DC, World Bank.
- 17 World Bank, 2010, Global Monitoring Report 2010, World Bank, Washington, D.C.
- 18 World Bank, 2010. Economics of Adaptation to Climate Change. Synthesis Report. Washington DC, World Bank.
- 19 World Bank, 2011. Migration and remittances Factbook 2011, 2nd edition (online)
- 20 http://siteresources.worldbank.org/INTLAC/Resources/Factbook2011-ebook.pdf.
- World Bank. (2009). "Social Protection and Climate Resilience: Report from an international workshop, Addis
 Ababa March 14–17, 2011," Washington DC, USA: The World Bank.
- 23 World, B. (ed.), 2007: World development report 2008 agriculture for development.
- 24 World, B. (ed.), 2009: World development report 2010 development and climate change.
- 25 WRI, 2009. The National Adaptive Capacity Framework: Pilot Draft. Washington DC, World Resources Institute.
- WTO Trade Policy Review Body, 2008: Trade Policy Review Report by the Secretariat Ghana Revision.
 WT/TPR/S/194/Rev.1 WTO, Geneva, http://www.wto.org/english/tratop_e/tpr_e/tp_rep_e.htm
- Xie, P., and P. A. Arkin. 1997. Global precipitation: a 17-year monthly analysis based on gauge observations,
 satellite estimates, and numerical model outputs. Bulletin of the American Meteorological Society, 78, 2539 2558. Yaman M. Control of Phlebotomine Sandflies and the Latest Development in This Field. Turkiye
- 31 Parazitol Derg; 2008; 32(3):280-7
- Yaro, J.A., 2010: Economics of Adaptation to Climate Change: The Social Dimensions of Adaptation to Climate
 Change in Ghana. World Bank Discussion Paper Number 15 November 2010, World Bank, Washington, DC,
 USA.
- Yesuf, M., S. Di Falco, T. Deressa, C. Ringler and G. Kohlin, 2008: The impact of climate change and adaptation on
 food production in low-income countries: evidence from the Nile Basin, Ethiopia. IFPRI Discussion Paper
 00828 December 2008, International Food Policy Research Institute, Washington, D.C., USA.
- Yiougo, L., T. Sanon, W. S. Ouedraogo. [French; Factors affecting the resurgence of cutaneous leishmaniasis and its
 socioeconomic and health implications in Sector 30 of Ouagadougou city. Research technical report. 2007.
- You, L., C. Ringler, U. Wood-Sichra, R. Robertson, S. Wood, T. Zhu, G. Nelson, Z. Guo and Y. Sun, 2010: What is
 the irrigation potential for Africa? A combined biophysical and socioeconomic approach. Food Policy, 36, pp.
 770-782.
- Yuen, B. and A. Kumssa (eds.), 2011, Climate Change and Sustainable Urban Development in Africa and Asia,
 Springer, Dordrecht
- Zech, M., Katharina Leiber, Wolfgang Zech, Thomas Poetsch, Andreas Hemp (2011): Late Quaternary soil genesis
 and vegetation history on the northern slopes of Mt. Kilimanjaro, East Africa. Quaternary International:
 doi:10.1016/j.quaint.2011.05.020
- Zeitoun, M., Allan, J.A. & Mohieldeen, Y., 2010, Virtual water 'flows' of the Nile Basin, 1998–2004: A first
 approximation and implications for water security, Global Environmental Change, 20(2), pp. 229-42.
- Zelazowski, P., Y. Malhi, C. Huntingford, S. Sitch, and J.B. Fisher, 2011: Changes in the potential distribution of
 humid tropical forests on a warmer planet. Philosophical Transactions of the Royal Society of London A, 369,
 137-160.
- Zeng, G., J.A. Pyle, and P.J. Young, 2008: Impact of climate change on tropospheric ozone and its global budgets,
 Atmospheric Chemistry and Physics, 8(2), 369–387.

- Zeng, N. and J. Yoon, 2009: Expansion of the world's deserts due to vegetation-albedo feedback under global
 warming. Geophysical Research Letters, 36, L17401, doi:10.1029/2009GL039699.
 Zeng, N., J.D. Neelin, K.M. Lau, and C.J. Tucker, 1999: Enhancement of interdecadal climate variability in the
- Sahel by vegetation interaction. Science, 286, 1537-1540.
 Zhang X, EW, Zwiers, C.C. Haggel, E.H. Lambert, N.B. Cillett, S. Salaman, B.A. Statt, and T. Nagawa, S. Salaman, S. Salaman, B.A. Statt, and T. Nagawa, S. Salaman, S. S
- Zhang, X., F.W. Zwiers, G.C. Hegerl, F.H. Lambert, N.P. Gillett, S. Solomon, P.A. Stott, and T. Nozawa, 2007:
 Detection of human influence on twentieth-century precipitation trends. Nature, 448, 461-465.
- Zhu, X.; R. Clements; and J. Haggar (2011) Technologies for climate change adaptation (agriculture sector). United
 Nations Environment Programme.
- Ziervogel, G. & Opere, A. (eds.) 2010. Integrating meteorological and indigenous knowledge-based seasonal
 climate forecasts for the agricultural sector. Lessons from participatory action research in sub-Saharan Africa.
 Climate Change Adaptation in Africa learning paper series. Ottawa, Canada: International Development
 Research Centre.
- Ziervogel, G. and F. Zermoglio, 2009, Climate change scenarios and the development of adaptation strategies in
 Africa: Challenges and opportunities, Climate Research, Vol. 40, PP. 133-146.
- Ziervogel, G., A. Taylor, S. Hachigonta and J. Hoffmaister, 2008. Climate adaptation in southern Africa: Addressing
 the needs of vulnerable communities. Stockholm, Stockholm Environment Institute.
- 17 Ziervogel, G., M. Bithell, R. Washington and T. Downing, 2005. Agent-based social simulation: a method for
- assessing the impact of seasonal climate forecast among smallholder farmers. Agricultural Systems 83(1), 1-26.
- Ziervogel, G., S. Bharwani, and T. E. Downing. 2006. Adapting to climate variability: pumpkins, people and policy.
 Natural Resources Forum, 30(4), pp. 294-305.
- Ziervogel, G.,A.O. Nyong, B. Osman, C. Conde, S. Cortés and T. Downing, 2006: Climate variability and change:
 implications for household food security. AIACC Working Paper No. 20, 25 pp.
- 23 http://www.aiaccproject.org/working_papers/Working%20Papers/AIACC_WP_20_Zi
- Zinyowera, M. C., B. P. Jallow, R. S. Maya, H. W. O., Okoth-Ogando, L. F. Awosika, E. S. Diop, T. E. Downing,
 M. El-Raey, D. Le Sueur, C. H: D., Magadza, S. Toure, C. Vogel (1998). Africa. In: Watson, R. T., M. C.,
- 26 Zinyowera, R. H., Moss, Dokken, D. J. (eds). The Regional Impacts of Climate Change. An Assessment of
- 27 Vulnerability. A Special Report of IPCC Working Group II, Cambridge University Press, Cambridge, 29-84,
- Zitholele Consulting (2009). Report on the city of Umhlathuze climate change vulnerability assessment. Zitholele
 Cons., Durban, 57 pp., 15 fig., 12 tab., 1 app.
- 30 31

AMU	Algeria, Libya, Mauritania, Morocco, Tunisia
CEN-SAD	Benin, Burkina Faso, Central African Republic, Chad, Comoros, Cote d'Ivoire, Djibouti, Egypt, Eritrea,
	Gambia, Ghana, Guinea-Bissau, Kenya, Liberia, Libya, Mali, Mauritania, Morocco, Niger, Nigeria, São
	Tomé and Príncipe, Senegal, Sierra Leone, Somalia, Sudan, Togo, Tunisia
COMESA	Burundi, Comoros, DRC, Djibouti, Egypt, Eritrea, Ethiopia, Kenya, Libya, Madagascar, Malawi,
	Mauritius, Rwanda, Seychelles, Sudan, Swaziland, Uganda, Zambia, Zimbabwe
EAC	Burundi, Kenya, Rwanda, Tanzania, Uganda
ECCAS	Angola, Burundi, Cameroon, Central African Republic, Chad, Congo, DRC, Gabon, Guinea, São Tomé
	and Príncipe
ECOWAS	Benin, Burkina Faso, Cape Verde, Cote d'Ivoire, Gambia, Ghana, Guinea, Guinea-Bissau, Liberia, Mali,
	Niger, Nigeria, Senegal, Sierra Leone, Togo
IGAD	Djibouti, Ethiopia, Kenya, Somalia, Sudan, Uganda
SADC	Angola, Botswana, DRC, Lesotho, Madagascar, Namibia, Seychelles, South Africa, Swaziland, Tanzania,
	Zambia, Zimbabwe

Table 22-1: State members of RECs officially recognized by the African Union. Source: Ruppel, 2009.

Table 22-2: Land inundated and economic impacts in Cape Town based on a risk assessment (Cartwrigth, 2008a).

Sea level rise scenarios	Land inundated	Economic impacts (for 25 years)
Scenario 1 (+ 2.5 to 6.5 m depending	25.1 km^2 (1% of the total CT area)	5.2 billion R (794 million US\$)
on the exposure) 95%		
Scenario 2 (+ 4.5 m) 85%	60.9 km^2 (2% of the total CT area)	23.7 billion R (30.3 billion US\$)
Scenario 3 (+6.5 m) 20%	95 km ² (4% of the total CT area)	54.8 billion R

Note: The economic impacts are determined based on the value of properties, losses of touristic revenues and the cost of infrastructure replacement. The total geographical gross product for Cape Town in 2008 was 165 billion of Rands.

Category	Activities under implementation	Examples
Decision-making	Developing women's leadership for analysis of climate impacts	Nigeria
power	and policy, regulatory and financing issues for adaptation,	Malawi
	including gendered analysis, focusing on key institutions,	Ethiopia
	including Ministries, parliamentarians, state and local	-
	governments and civil society	
Information &	Climate change adaptation training programme for vulnerable	Burkina Faso
education	groups, for women at the community level, and/or for	Gabon
	professionals from sectoral ministries	
	Conferences, activities and/or policy mainstreaming on climate	Lesotho
	change and gender	Kenya
	Local-level awareness campaigns and workshops are being	Malawi
	conducted to promote	Cameroon
	gender-sensitive adaptation approaches	
	Gender vulnerability assessments, and/or assessing gender-	Mozambique
	related opportunities associated with adaptation to climate	Namibia
	change	Tanzania
		Ethiopia
Financial & economic	Re-aligning budgeting processes so that they incorporate	Ghana
opportunities	funding for climate change adaptation, including the special	Lesotho
	needs of women, as well as funding specific programs with a	Nigeria
	focus on reducing the gender sensitivity of climate change	Rwanda
	Innovative financial measures that take into account gender	
	issues	

Adapted from UNDP (2011)

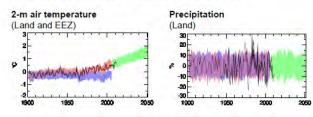
Table 22-4: Summary of recorded barriers and limits to climate change adaptation in Africa. [STILL COLLECTING LITERATURE TO ADD TO THIS TABLE AND THINKING RE THE BEST WAY TO DO THIS]

Source	Where	Barriers mentioned
Bryan et al. 2011	Kenya	Financial (cash and credit), organisational, informational
Ludi et al. 2012	Ethiopia, Mozambique and Uganda	Institutional, cultural, informational, cognitive
Mandeleni and Anim 2011	South Africa	Financial, assets

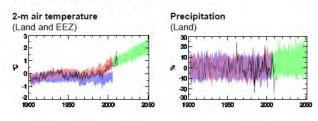
Table 22-5: Percentage of people displaced; global summary 2008–2010. Source: IDMC, 2011.

Number of people displaced (millions)			
Cause of displacement	2008	2009	2010
Climate-related disasters	20.3	15.2	38.3
Geophysical disasters	15.8	1.5	4.0
Total	36.1	16.7	42.3

The Indian Ocean Commission (COI)



The Common Market for Eastern and Southern A: (COMESA) north of Rwanda



The Economic Community of Central African Stat (ECCAS)

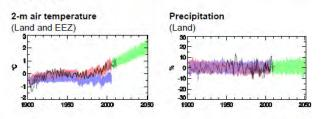
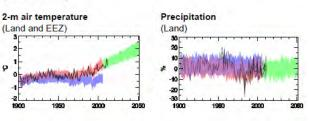


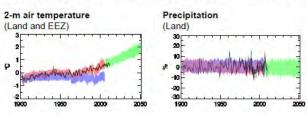
Figure 22-1: Observed and simulated variations in past and projected precipitation and temperature.

Precipitation over COI, land only: pr_COI_20120420.eps Temperature over COI, both land and EEZ: tas_COI-eez_20120420.eps Precipitation over the northern half of COMESA, land only: pr_COMESA-north_20120420.eps Temperature over the northern half of COMESA, both land and EEZ: tas_COMESA-north-eez_20120420.eps Precipitation over ECCAS, land only: pr_ECCAS_20120420.eps Temperature over ECCAS, both land and EEZ: tas_ECCAS-eez_20120420.eps Precipitation over ECOWAS, land only: pr_ECOWAS_20120420.eps Temperature over ECOWAS, both land and EEZ: tas_ECOWAS-eez_20120420.eps Precipitation over SADC, land only: pr_SADC_20120420.eps Temperature over SADC, both land and EEZ: tas_SADC-eez_20120420.eps Precipitation over UMA, land only: pr_UMA_20120420.eps Temperature over UMA, both land and EEZ: tas_UMA-eez_20120420.eps Note: Variations in past and future regional climate over Africa. Precipitation plots cover land territory only, while temperature plots cover both land and exclusive economic zone territory. Black lines show annual average values from observational datasets, namely GISTEMP (Hansen et al. 2010), HadCRUT3 (Brohan et al. 2006), and MLOST (Smith et al. 2008) for temperature, and CMAP (Xie and Arkin 1997), CRU TS 3.10 (Mitchell and Jones 2005), GPCP v2.2 (Adler et al. 2003), and PRECL (Chen et al. 2002) for precipitation. The colored bands show the 10-90th percentile range of annual average values from 32 simulations from 12 climate models from the WCRP CMIP3 and CMIP5 projects (Meehl et al. 2007, Taylor et al. 2012) run under different scenarios of changes in external drivers. The pink band is from simulations driven with observed changes in all known external drivers over the 1901-2005 period; while the blue band is from simulations driven with observed changes in natural external drivers only. The green band is from simulations running over 2006-2050 driven under either the SRES A1B or the RCP4.5 emissions scenario. All regional values are plotted as anomalies from their 1901-2005 average in the case of observed data, or from the average of the respective simulations driven with past changes in all known observed external drivers; precipitation is plotted as the percentage anomaly from the annual regional average. Observed estimates suffer in some areas from sparse monitoring coverage.

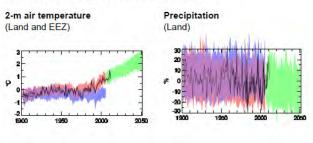
The Economic Community Of West African States (ECOWAS)



The Southern African Development Community (SADC)



The Arab Magreb Union (UMA)



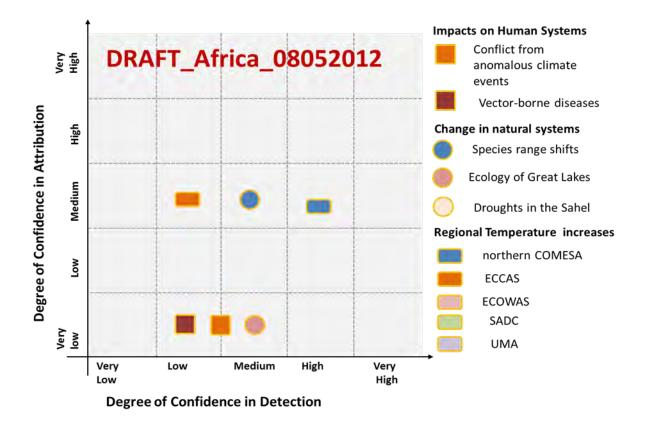


Figure 22-2: Detection and attribution of changes in different regions of Africa (from Chapter 18).

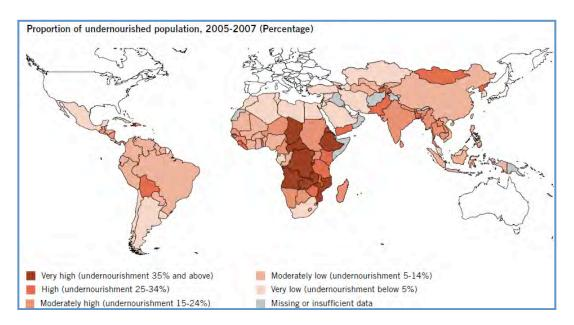


Figure 22-3: Proportion of undernourished population, 2005-2007 (%). Source: UN, 2011.

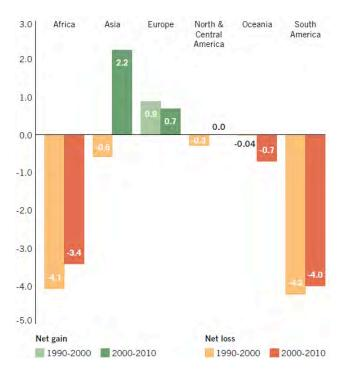


Figure 22-4: Net change in forested area between 1990 and 2000 and between 2000 and 2010 (Mha yr⁻¹). Source: UN, 2011.

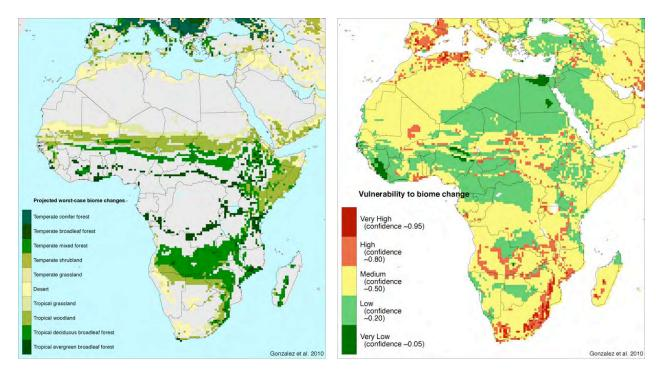


Figure 22-5: (a) Potential changes in vegetation under projected 2071–2100 climates where any of nine GCM– emissions scenario combinations project change. (b)Vulnerability of ecosystems to biome shifts based on historical climate and projected vegetation. Source: Gonzalez et al., 2010.

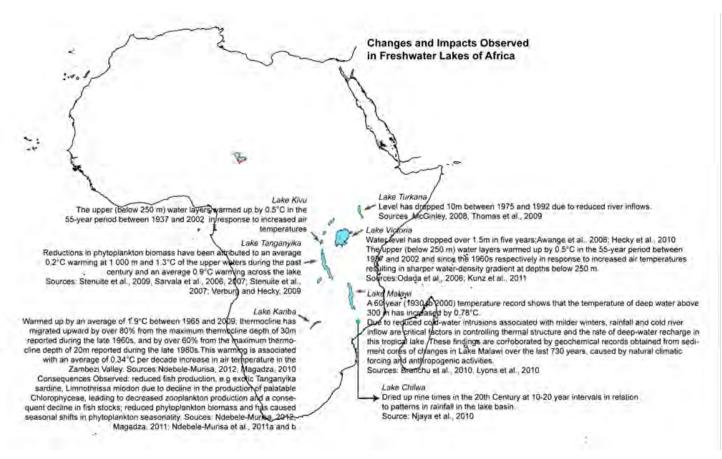


Figure 22-6: Changes and impacts observed in freshwater lakes of Africa.

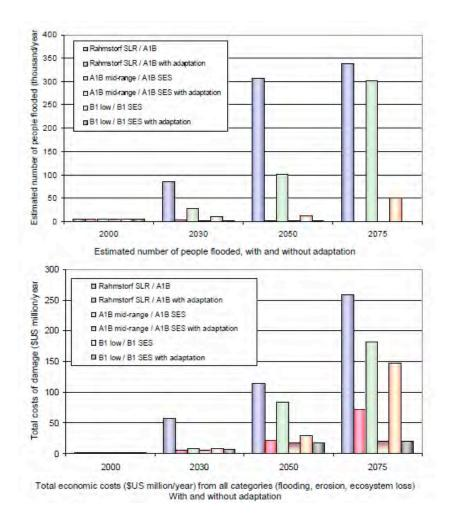


Figure 22-7: Population and economic losses in case of climate change for the whole Kenya coastal zone. Source: SEI, 2009.

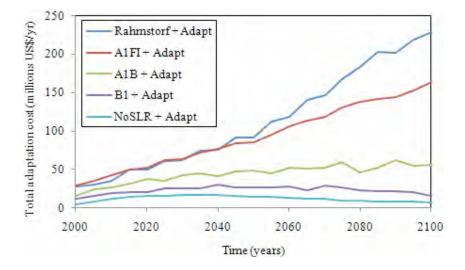


Figure 22-8: Total costs of adaptation per year from 2000 to 2100 for Tanzania (including beach nourishment, sea and river dykes) Source: Kebede *et al.*, 2010.

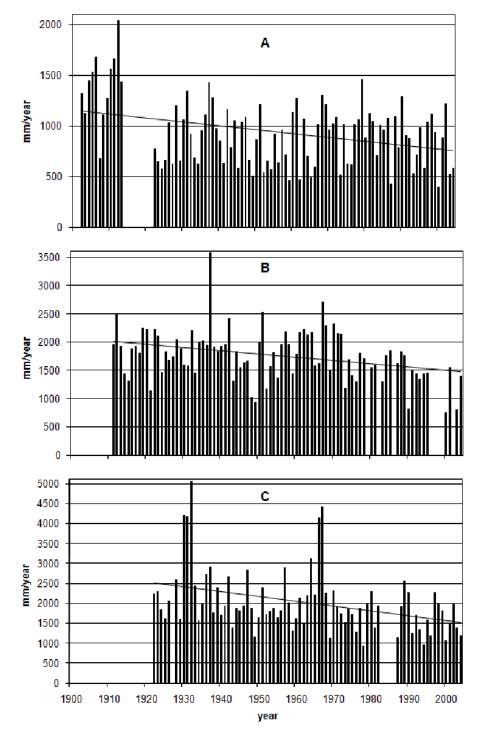


Figure 22-9: Annual precipitation in Kilimanjaro (1900-2005). Source: Hemp, 2005a.

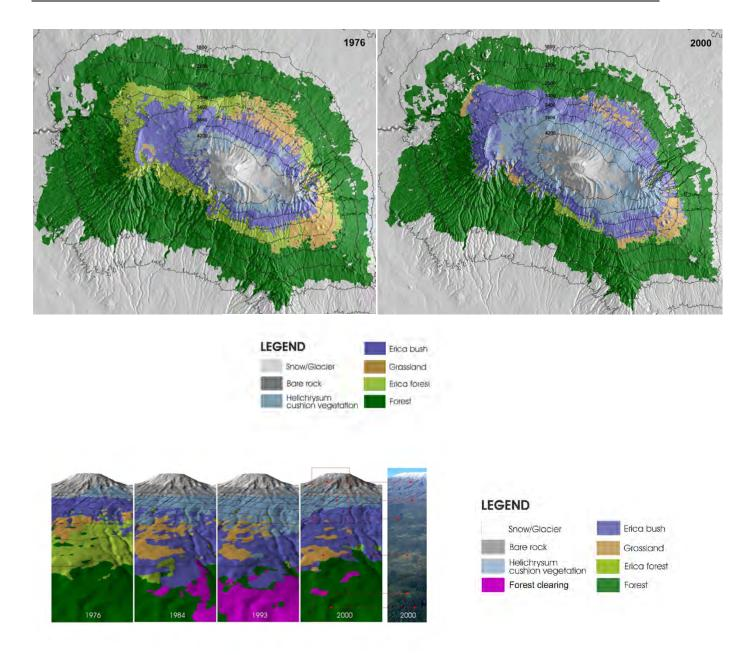


Figure 22-10: Changing land cover in Kilimanjaro. Source: Hemp, 2005a,b, 2009.

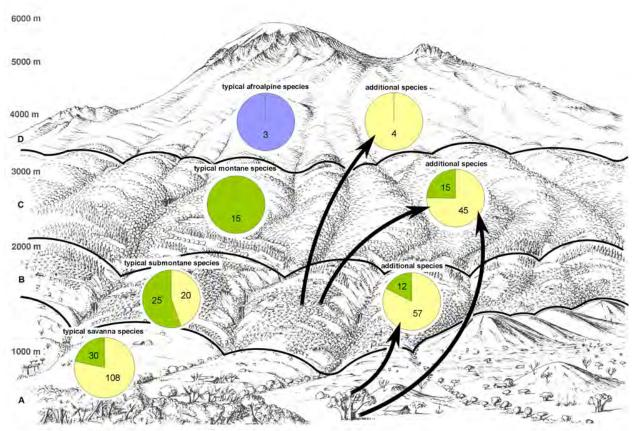


Figure 22-11: Upward movement of organisms in Kilimanjaro. Source: Hemp and Hemp, 2008.

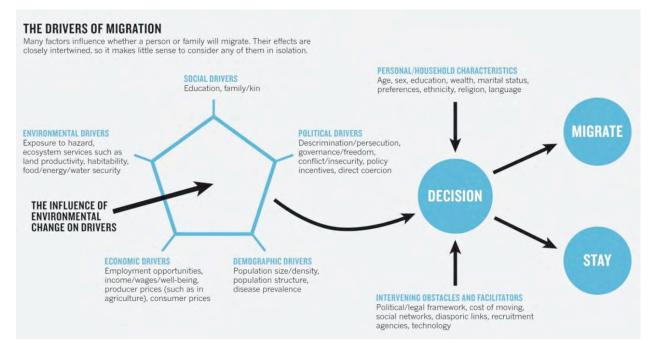


Figure 22-12: Drivers of migration, which can all be influenced by future environmental change, and the link to the decision to migrate or not. Source: Black *et al.*, 2011b.

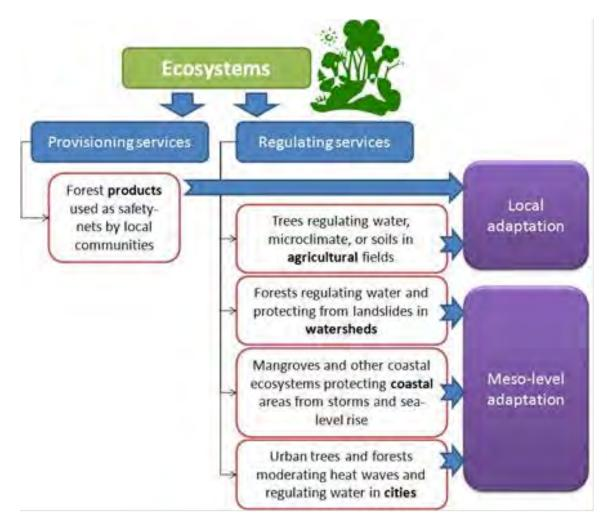


Figure 22-13: Some examples of ecosystem-based adaptation. Source: Pramova et al., forthcoming.